

The Regional Municipality of Durham COUNCIL INFORMATION PACKAGE April 8, 2022

Information Reports

2022-INFO-31 Commissioner of Planning and Economic Development – re: Census of Population – Population and Dwelling Counts Release

Early Release Reports

There are no Early Release Reports

Staff Correspondence

1. Memorandum from James Kilgour, Director, Emergency Management - re: Nuclear Public Alerting System Testing deferred to the Fall of 2022

Durham Municipalities Correspondence

- 1. Municipality of Clarington re: Notice of Public Meeting for a proposed Draft Plan of Subdivision and Zoning By-law Amendment at 1824 Nash Road in Courtice
- Township of Brock re: Resolution passed at their Council meeting held on March 28, 2022, regarding Provincial Funding to Municipalities to Widen Dead-End Roads in Durham Region for the Safe Operation of School Buses

Other Municipalities Correspondence/Resolutions

- 1. **Town of Georgina** re: Resolution passed at their Council meeting held on March 2, 2022, in support of Federal funding for a Lake Simcoe Restoration Fund
- Town of Plympton-Wyoming re: Resolution passed at their Council meeting held on March 30, 2022, regarding Funding Supports for Infrastructure Projects – Bridge/Culvert Replacements in Rural Municipalities

Miscellaneous Correspondence

1. Honourable Steve Clark, Minister of Municipal Affairs and Housing – re: Bill 109, More Homes for Everyone Act, 2022

Advisory / Other Committee Minutes

There are no Advisory/Other Committees Minutes

Members of Council – Please advise the Regional Clerk at clerks@durham.ca, if you wish to pull an item from this CIP and include on the next regular agenda of the appropriate Standing Committee. Items will be added to the agenda if the Regional Clerk is advised by Wednesday noon the week prior to the meeting, otherwise the item will be included on the agenda for the next regularly scheduled meeting of the applicable Committee.

Notice regarding collection, use and disclosure of personal information:

Written information (either paper or electronic) that you send to Durham Regional Council or Committees, including home address, phone numbers and email addresses, will become part of the public record. If you have any questions about the collection of information, please contact the Regional Clerk/Director of Legislative Services.

If this information is required in an accessible format, please contact 1-800-372-1102 ext. 2564



The Regional Municipality of Durham Information Report

| From: | Commissioner of Planning and Economic Development |
|---------|---|
| Report: | #2022-INFO-31 |
| Date: | April 8, 2022 |

Subject:

2021 Census of Population – Population and Dwelling Counts Release, File: D01-03

Recommendation:

Receive for information

Report:

1. Purpose

1.1 This report presents an overview of Statistics Canada's first release of the 2021 Census of Population data, highlighting Durham Region's population and dwelling counts. Attachment 1 summarizes key statistics for Durham Region, the Greater Toronto and Hamilton Area (GTHA), and Canada.

2. 2021 Census of Population

- 2.1 On February 9, 2022, Statistics Canada released the first in a series of 2021 Census of Population statistics for municipalities across Canada, focusing on population and dwelling counts. The Census is conducted in Canada every five years.
- 2.2 The 2021 Census population reported by Statistics Canada for Durham Region is 696,992, an increase of 7.92% since 2016. However, this figure does not include an estimate of the Census net undercoverage, which accounts for factors such as missed enumeration and processing errors.

2.3 Based on previous years, it is estimated that the 2021 net undercoverage for Durham Durham will be approximately 3.75% which would result in a 2021 population for Durham of 723,129 persons. This figure is slightly higher than the population estimate of 713,680 reported by the Planning Division through its December 2021 report on Monitoring of Growth Trends, which presents population estimates based on housing completions and unit occupancy estimates.

3. Previous Reports and Decisions

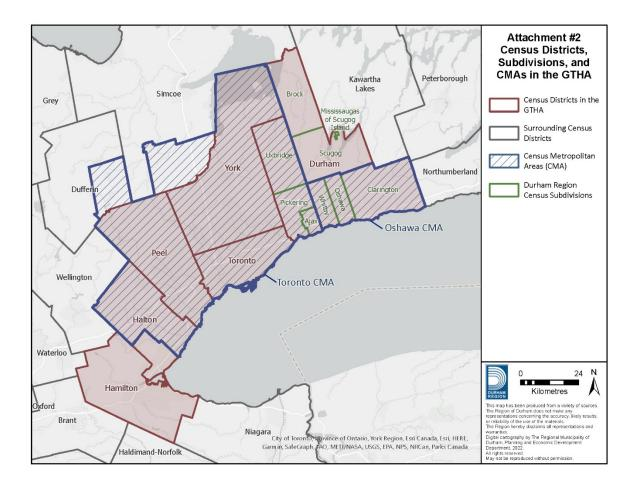
- 3.1 <u>2020-INFO-44</u> Durham Region Profile Demographics and Socio-Economic Data
- 3.2 <u>2021-INFO-132</u> Monitoring of Growth Trends Report, December 2021

4. Federal and Provincial Growth Trends

- 4.1 Between 2016 and 2021, Canada's population increased 5.2%, from 35,151,728 to 36,991,981, compared with a 5.0% increase during the previous five-year period. This is the fourth consecutive Census period where Canada's population growth was the highest among the G7 countries¹. International immigration accounted for roughly four-fifths of Canada's population growth during this period.
- 4.2 Most provinces and territories experienced population growth between 2016 and 2021, with the exception of Newfoundland and Labrador, and the Northwest Territories. The Yukon Territories had the highest rate of growth, increasing 12.1% during this period, while Nunavut was the fastest-growing province in Canada in the previous 5-year period (+12.7%). Ontario's population increased 5.8%, compared to a 4.6% increase during the previous five-year period between 2011 and 2016.
- 4.3 For the purposes of data collection, Canada's largest urban agglomerations are divided into 43 census metropolitan areas (CMAs). In 2021, the CMAs accounted for 78% of Canada's population (28,769,426 persons), representing a 9.6% increase since 2016. This increase means that nearly 8 in 10 Canadians now live in or near urban areas. The three largest CMAs, (Toronto, Montreal, and Vancouver) collectively account for 35.5% of Canada's total population (see Attachment 1, Table 4).

¹ World Bank's DataBank, population estimates and projections, and Census of Population, 2016 and 2021 (3901). (https://www150.statcan.gc.ca/n1/daily-quotidien/220209/cg-a001-eng.htm)

- 4.4 The Toronto CMA alone accounted for 16.8% of Canada's population (6,202,225 persons). It is comprised of 24 census subdivisions (CSD)² including Pickering, Ajax, and Uxbridge. The population growth for the Pickering, Ajax, and Uxbridge CSDs between 2016 and 2021 was 4.6%, which indicates a slower growth rate than in the previous 5-year period between 2011 and 2016 (6.2%).
- 4.5 The Oshawa CMA, including Whitby, Oshawa, and Clarington, ranked eighth in Ontario and fifteenth nationally, based on total population size (415,311 persons). The Oshawa CMA population increased 9.3% between 2016 and 2021, representing a faster rate of growth than the previous 5-year period (6.6%). The Townships of Brock and Scugog are not included within a designated CMA.



² Census subdivisions (CSD) is the general term for municipalities (as determined by provincial/territorial legislation) or areas treated as municipal equivalents for statistical purposes (e.g., First Nations reserves/settlements, and unorganized territories). Municipal status is defined by laws in effect in each province and territory in Canada (Statistics Canada Dictionary, Census of Population, 2021).

5. Durham and GTHA Growth Trends

- 5.1 The Durham Region Census Division (CD)³ ranks fifth in Ontario and tenth nationally in total population compared to other regions, counties, and large cities. Toronto ranks first both in Ontario and nationally. The rankings for both Durham and Toronto did not change from the 2016 Census (refer to Attachment 1, Table 5).
- 5.2 The Census population growth rate trends for the GTHA municipalities since 1996, are illustrated in Figure 1. Durham's population increased by 6.2% (37,738 persons) between 2011-2016 and 7.3% (51,130 persons) between 2016-2021. Durham's +7.3% increase over the past five years compares to increases of 2.2% in Toronto, 4.8% in Peel, 5.4% in York, 5.7% in Hamilton, and 8.1% in Halton (refer to Attachment 1, Table 3).

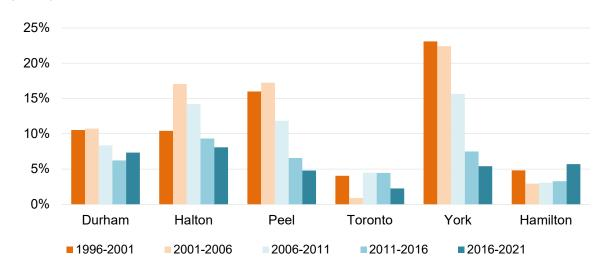
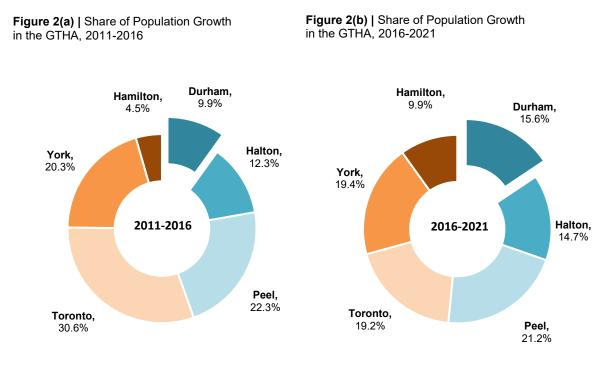


Figure 1 | Comparison of Population Growth Rates in the GTHA, 1996-2021

Share of Population Growth

5.3 Regional shares of GTHA growth is shown in Figures 2(a) and 2(b). Durham's share increased significantly from 9.9% in the 2011-2016 period to 15.6% during the 2016-2021 period. During this time, Peel had the greatest share of population growth (21.2%) followed by York (19.4%) and Toronto (19.2%).

³ Census divisions (CDs) are groups of neighbouring municipalities joined together for the purposes of regional planning and managing common services (such as police or ambulance services). These groupings are established under laws in effect in certain provinces of Canada. Census divisions are intermediate geographic areas between the province/territory level and the municipality (census subdivision).



Population Growth Rates

5.4 Durham, Halton, and Hamilton experienced an increase in their rate of population growth overall compared to the previous 5-year period, while Toronto, Peel, and York experienced a decrease (refer to Figure 3). Toronto, in particular, experienced a significant decline (-11.4%) in its growth rate from 30.6% in 2011-2016 to 19.2% in the 2016-2021 period.

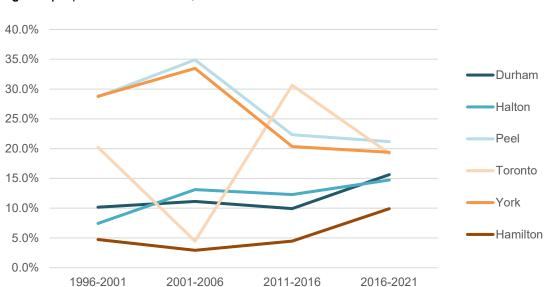


Figure 3 | Population Growth Rates, 1996-2021

Household Growth

5.5 While the population in Durham increased by 7.9% from 2016 to 2021, the number of occupied private dwellings (i.e. "households") only increased by 6.6%, from 227,906 in 2016 to 243,048 in 2021, indicating that, for the first time since 1976, the Region's population has grown at a faster rate than the number of households. This is consistent with Durham's significant increase in its share of the GTHA population between 2016 and 2021, as illustrated in Figures 2(a) and 2(b).

Persons per Household

5.6 In previous years, the national trend of persons per household declining over time generally meant that more housing units have sheltered the same number of people. The 2021 Census data suggests that the average number of persons per household has increased for the first time since 1976 from 2.83 persons in 2016 to 2.87 persons in 2021. Figure 4 illustrates this trend in Durham, and the shifts it has experienced in the 2016-2021 period.

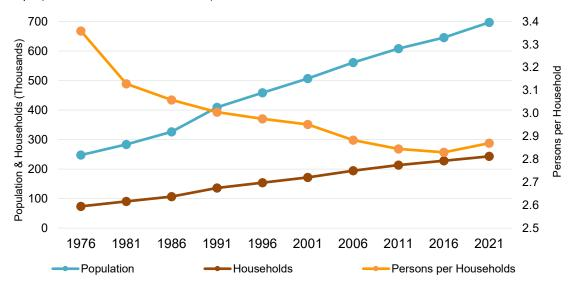


Figure 4 | Population, Households, and Persons per Household in Durham, 1976-2021

Potential Impacts of COVID-19

5.7 The COVID-19 pandemic has had significant impacts on population and demographic growth trends across the globe. The pandemic has also influenced growth patterns in the GTHA. For example, employers moving towards remote and virtual workspaces could potentially mean portions of the population are no longer required to live close to their place of work, and have moved outside of highly urbanized areas to places where housing could be more affordable. These trends

are observed in the GTHA, and demonstrated by the decline in growth rates in Toronto, York, and Peel, and subsequent increases in Durham, Halton, and Hamilton, as illustrated in Figure 3. While local factors, such as a lack of vacant and/or developable land, could have an impact on declining growth rates, it is possible that the pandemic played a key role. Another potential trend includes adult children staying at home longer, or moving back into their family homes due to remote work or school, resulting in a higher number of persons per household on average, as illustrated in Figure 4. Future data releases of the 2021 Census and beyond will provide further insight into these shifts, the longevity of their impacts, and whether they represent long-term trends.

6. Area Municipal Growth Trends

6.1 The population growth trends for Durham's area municipalities between 1996 and 2021 are illustrated in Figure 5. All area municipalities in Durham experienced population growth between 2016-2021, except Scugog, which experienced a 0.2% decline in its population. Clarington experienced the highest rate of growth (10.2%), followed by Oshawa (10%), and Pickering (8.1%).

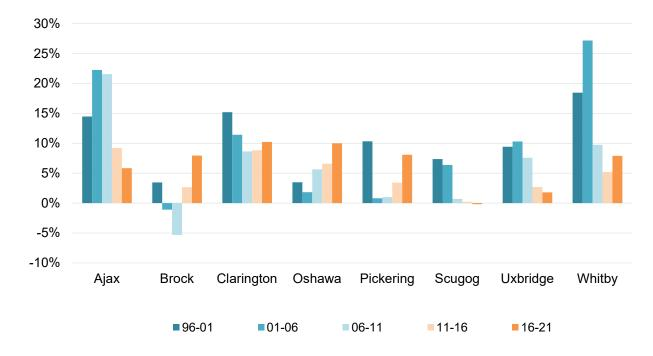
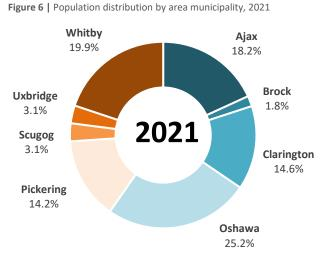


Figure 5 | Periods of population growth in Durham by Area Municipality, 1996-2021

6.2 The rate of population growth varies with each Census period, with some municipalities growing more rapidly than others. The growth rate in Brock increased significantly by 13.2% over a 10-year period between 2011 and 2021, from -5.3% in

2011 to +7.9% in 2021. Other municipalities have also experienced an increased rate of growth in the last 10-year period, including Pickering (+7.1%), Oshawa (+4.3%), and Clarington (+1.6%).

6.3 Figure 6 illustrates the share of population distribution among Durham's area municipalities in 2021. Oshawa continues to maintain the dominant share of Durham's population with 25.2%, an increase from 24.7% in 2016. Clarington (14.6%) and Pickering (14.2%) also experienced an increase in population share, while Brock and Whitby maintained their share. All other municipalities decreased their share of Durham's population distribution since 2016.



- 6.4 As previously noted, total households in
 Durham increased 6.6% (15,142 households) between 2016 and 2021. Clarington experienced the largest increase in household growth with 9.5% (3,115 households), followed by Pickering (8.1%), Whitby (6.7%), and Oshawa (6.5%).
- 6.5 Oshawa maintained the largest share of household distribution among Durham's area municipalities with 27.4% in 2021, followed by Whitby (19.1%), Ajax (16.3%) and Clarington (14.8%). Clarington, Pickering, and Whitby increased their share of households; while all other municipalities decreased their share (refer to Attachment 1, Table 2).
- 6.6 The 2021 Census count of Durham's households (243,048) is slightly below the 244,385 households estimated by the Planning and Economic Development Department in its December 2021 Monitoring of Growth Trends report (Commissioner's Report 2021-INFO-132). Minor differences between the Census and the Monitoring of Growth Trends reporting may occur because of differences between the completion and occupancy of a dwelling, demolitions of existing dwellings, and the timing of the Census enumeration day.

7. Relationship to Strategic Plan

7.1 This report aligns with/addresses the following strategic goals and priorities in the Durham Region Strategic Plan:

a. Goal 5.3 – Demonstrate commitment to continuous quality improvement and communicating results.

8. Conclusion

- 8.1 The Census is an essential source of data on the demographic characteristics over time. Statistics Canada expects to release the following additional data this year:
 - April 27 Age, sex, and type of dwelling;
 - May 11 Census of Agriculture
 - July 13 Families, households, and marital status; Canadian military experience; and income;
 - August 17 Language
 - September 21 Indigenous peoples and housing;
 - October 26 Immigration, place of birth, and citizenship; ethnocultural and religious diversity, and mobility and migration;
 - November 30 Education, labour, language of work, commuting, instruction in the official minority language.
- 8.2 The 2021 Census information will be used as input to various Regional projects, including the update to the Regional Official Plan through the Municipal Comprehensive Review (Envision Durham), infrastructure master planning, annual infrastructure capital budgets and forecasts, the annual Business Plan and Budgeting process, Development Charges Studies, and the Durham Region Profile.
- 8.3 The Planning and Economic Development Department will update the Durham Region Profile once all the 2021 Census data is released. The Profile provides important statistical data about Durham's population, households, families, and other demographic factors. To help communicate the 2016 Durham Profile, the Department introduced an interactive <u>data dashboard</u> and plan to use a similar dashboard for 2021 Census data.
- 8.4 The under-enumerated population (net undercoverage) is taken into account when completing planning-related studies and analyses. As previously noted, the 2021 net undercoverage for Durham is estimated to be approximately 3.75%. Statistics Canada has confirmed that final adjustments for net under-enumeration is scheduled to be released in 2023.
- 8.5 A copy of this report will be forwarded to the area municipalities and be made available on the Region's website.

9. Attachments

Attachment #1: Statistics Canada Census of Population, First Release

Respectfully submitted,

Original signed by

Brian Bridgeman, MCIP, RPP Commissioner of Planning and Economic Development

Attachment 1

Statistics Canada Census of Population, First Release (Population and Dwellings)

| Municipality | 2016 # | 2016 % | 2021 # | 2021 % | % change |
|--------------|---------|--------|---------|--------|----------|
| Ajax | 119,677 | 18.5% | 126,666 | 18.2% | 5.8% |
| Brock | 11,642 | 1.8% | 12,567 | 1.8% | 7.9% |
| Clarington | 92,013 | 14.2% | 101,427 | 14.6% | 10.2% |
| Oshawa | 159,458 | 24.7% | 175,383 | 25.2% | 10.0% |
| Pickering | 91,771 | 14.2% | 99,186 | 14.2% | 8.1% |
| Scugog | 21,748 | 3.4% | 21,706 | 3.1% | -0.2% |
| Uxbridge | 21,176 | 3.3% | 21,556 | 3.1% | 1.8% |
| Whitby | 128,377 | 19.9% | 138,501 | 19.9% | 7.9% |
| Durham | 645,862 | 100.0% | 696,992 | 100.0% | 7.9% |

Table 1Population change in Durham municipalities

Note: The population of Scugog includes the Township of Scugog (21,581 persons) and the Mississaugas of Scugog Island First Nation (125 persons).

| Municipality | 2016 # | 2016 % | 2021 # | 2021 % | % change |
|--------------|---------|--------|---------|--------|----------|
| Ajax | 37,549 | 16.5% | 39,488 | 16.2% | 5.2% |
| Brock | 4,543 | 2.0% | 4,788 | 2.0% | 5.4% |
| Clarington | 32,838 | 14.4% | 35,953 | 14.8% | 9.5% |
| Oshawa | 62,595 | 27.5% | 66,634 | 27.4% | 6.5% |
| Pickering | 30,919 | 13.6% | 33,425 | 13.8% | 8.1% |
| Scugog | 8,270 | 3.6% | 8,292 | 3.4% | 0.3% |
| Uxbridge | 7,663 | 3.4% | 8,008 | 3.3% | 4.5% |
| Whitby | 43,529 | 19.1% | 46,460 | 19.1% | 6.7% |
| Durham | 227,906 | 100.0% | 243,048 | 100.0% | 6.6% |

Table 2Households in Durham municipalities

Note: The number of households for Scugog includes the Township of Scugog (8,243 households) and the Mississaugas of Scugog Island First Nation (49 households).

Table 3Population change in Greater Toronto and Hamilton Area (GTHA) municipalities

| Municipality | 2016 # | 2016 % | 2021 # | 2021 % | % change |
|--------------|-----------|--------|-----------|--------|----------|
| Durham | 645,862 | 9.3% | 696,992 | 9.6% | 7.9% |
| Halton | 548,435 | 7.9% | 596,637 | 8.2% | 8.8% |
| Peel | 1,381,739 | 19.9% | 1,451,022 | 19.9% | 5.0% |
| Toronto | 2,731,571 | 39.3% | 2,794,356 | 38.4% | 2.3% |
| York | 1,109,909 | 16.0% | 1,173,334 | 16.1% | 5.7% |
| Hamilton | 536,917 | 7.7% | 569,353 | 7.8% | 6.0% |
| GTHA | 6,954,433 | 100.0% | 7,281,694 | 100.0% | 4.7% |

| Rank | Census Metropolitan Area | 2016 # | 2021 # | % change |
|------|----------------------------------|-----------|-----------|----------|
| 1 | Toronto | 5,928,040 | 6,202,225 | 4.6% |
| 2 | Montreal | 4,104,074 | 4,291,732 | 4.6% |
| 3 | Vancouver | 2,463,431 | 2,642,825 | 7.3% |
| 4 | Ottawa - Gatineau | 1,371,576 | 1,488,307 | 8.5% |
| 5 | Calgary | 1,392,609 | 1,481,806 | 6.4% |
| 6 | Edmonton | 1,321,441 | 1,418,118 | 7.3% |
| 7 | Quebec | 806,406 | 839,311 | 4.1% |
| 8 | Winnipeg | 783,099 | 834,678 | 6.6% |
| 9 | Hamilton | 747,545 | 785,184 | 5.0% |
| 10 | Kitchener - Cambridge - Waterloo | 523,894 | 575,847 | 9.9% |
| 11 | London | 494,069 | 543,551 | 10.0% |
| 12 | Halifax | 426,932 | 465,703 | 9.1% |
| 13 | St. Catherines - Niagara | 406,074 | 433,604 | 6.8% |
| 14 | Windsor | 398,718 | 422,630 | 6.0% |
| 15 | Oshawa | 379,848 | 415,311 | 9.3% |

Table 4Census Metropolitan Areas (CMA)

| Rank | Census Division | 2016 # | 2021 # | % change |
|------|----------------------------|-----------|-----------|----------|
| | | | | |
| 1 | Toronto | 2,731,571 | 2,794,356 | 2.3% |
| 2 | Greater Vancouver | 2,463,431 | 2,642,825 | 7.3% |
| 3 | Montreal | 1,942,044 | 2,004,265 | 3.2% |
| 4 | Division No. 6 (Alberta) | 1,498,778 | 1,590,639 | 6.1% |
| 5 | Division No. 11 (Alberta) | 1,366,050 | 1,462,041 | 7.0% |
| 6 | Peel | 1,381,739 | 1,451,022 | 5.0% |
| 7 | York | 1,109,909 | 1,173,334 | 5.7% |
| 8 | Ottawa | 934,243 | 1,017,449 | 8.9% |
| 9 | Division No. 11 (Manitoba) | 708,823 | 753,938 | 6.4% |
| 10 | Durham | 645,862 | 696,992 | 7.9% |
| 11 | Halton | 548,435 | 596,637 | 8.8% |
| 12 | Quebec | 569,717 | 588,777 | 3.3% |
| 13 | Waterloo | 535,154 | 587,165 | 9.7% |
| 14 | Hamilton | 536,917 | 569,353 | 6.0% |
| 15 | Simcoe | 479,635 | 533,169 | 11.2% |

Table 5Census Division (CD)



April 4, 2022



The Regional Municipality of Durham

Office of the Chief Administrative Officer

605 Rossland Rd. E. Level 3 PO Box 623 Whitby, ON L1N 6A3 Canada

905-668-7711 1-800-372-1102 Fax: 905-430-8635

durham.ca

James Kilgour Director To Regional Chair and Members of Regional Council

RE: Nuclear Public Alerting System Testing

Durham Emergency Management is deferring its next test of the nuclear public alerting system to fall 2022. The test was originally scheduled for spring 2022.

Durham Emergency Management and Durham Regional Police will continue to conduct weekly silent tests of the nuclear public alerting sirens to ensure readiness of the system. In addition, during the first week of May, Durham Emergency Management will be conducting internal training and drills to test the alerting plans and procedures but will not initiate the public auto dialler and/or the siren systems.

If you hear from members of the community who have questions about the test, the Durham Emergency Management team would be happy to speak with them. Our team can be reached at 1-866-551-5373.

For more information about the <u>nuclear public alerting system</u>, visit durham.ca/NuclearPreparedness.

If you have any questions, please do not hesitate to contact me. Thank you for your support.

Sincerely,

7-ghter

James Kilgour Director, Emergency Management cc: Elaine Baxter-Trahair, C.A.O.





Notice of Public Meeting

A land use change has been proposed, have your say!

The Municipality is seeking public comments before making a decision on an application for a proposed Plan of Subdivision and an application for a Zoning By-law Amendment.

Proposal

Headgate Developments Inc. has submitted applications for Draft Plan of Subdivision and Rezoning to permit a plan of subdivision with six single detached dwellings and a future townhouse block. The subdivision would extend Tabb Avenue to the east.

The Rezoning application would also rezone development blocks associated with a Draft Approved Plan of Subdivision (S-C-2009-0001). The blocks were not rezoned with the Subdivision application due to a former auto wrecking yard being adjacent at the time.

The applications are deemed complete.

Property

1824 Nash Road, north side of Nash Road, east of Harry Gay Drive in Courtice.



| Date: | April 25, 2022 |
|--------|--|
| Time: | 6:30 pm |
| Place: | Electronic Teams meeting by way of on-line device or telephone |

If you wish to speak at the public meeting, please pre-register and you will be provided with further instructions.

You can pre-register by completing the online form at <u>www.clarington.net/delegations</u> or contact the Clerk's Department at 905-623-3379 ext. 2109 or <u>clerks@clarington.net</u> by Friday, April 22, 2022 at 3:30 p.m.

If you are unable to participate electronically, please contact the Clerk's Department and we will do our utmost to accommodate you.

We encourage you to submit your written comments for Committee's consideration to Brandon Weiler at <u>bweiler@clarington.net</u> or by mail or drop box to 40 Temperance Street, Bowmanville, ON L1C 3A6 prior to the date of the public meeting. File Numbers: S-C-2021-0002 & ZBA2021-0009

Freedom of Information and Protection of Privacy Act

The personal information you submit will become part of the public record and may be released to the public. Questions about the information we collect can be directed to the Clerk's Department at 905-623-3379, extension 2102.

Accessibility

If you have accessibility needs and require alternate formats of this document or other accommodations, please contact the Accessibility Coordinator at 905-623-3379 ext. 2131.

Appeal Requirements

If you do not speak at the public meeting or send your comments or concerns to the Municipality of Clarington before the by-law is passed: a) you will not be entitled to appeal the decision to the Ontario Land Tribunal; and b) you will not be able to participate at a hearing of an appeal before the Ontario Land Tribunal, in the opinion of the Tribunal, there are reasonable grounds to do so.

Autom tote

Ryan Windle, MCIP, RPP, AICP Director of Planning and Development Services



| Corporate Services Department Legislative Services Division | | |
|---|----------------|--|
| Date & Time | April 06, 2022 | |
| Received: | 2:38 pm | |
| Original To: | CIP | |
| Copies To: | | |
| Take Appropriate Action File | | |
| Notes/Comments: | | |

The Corporation of The Township of Brock 1 Cameron St. E., P.O. Box 10 Cannington, ON LOE 1E0 705-432-2355

Sent via email

April 6, 2022

Carolyn Morton, Chairperson Durham District School Board carolyn.morton@ddsb.ca Morgan Ste. Marie, Chairperson Durham Catholic District School Board morgan.ste.marie@ddsb.ca

Re: Provincial Funding to Municipalities to Widen Dead-End Roads in Durham Region for the Safe Operation of School Buses

This is to acknowledge receipt of your correspondence dated February 3, 2022 as well as the City of Pickering's communication number 85/22 (attached) which were considered by Council of the Township of Brock at their meeting held on March 28, 2022.

Please be advised that the following resolution was adopted:

C-2022-062

BE IT RESOLVED THAT Communication Number 85/22 with respect to the City of Pickering's endorsement of the letter authored by the Durham Catholic District School Board and the Durham District School Board to the Honourable Caroline Mulroney requesting Provincial funding to municipalities to widen dead-end roads in Durham Region for the Safe Operation of School Buses, be endorsed, and

THAT copies be forwarded to the Honourable Caroline Mulroney and Laurie Scott, MPP Haliburton-Kawartha Lakes-Brock.

Should you have any questions or concerns please do not hesitate to contact the undersigned.

Yours truly,

THE TOWNSHIP OF BROCK

Fernando Lamanna Clerk/Deputy CAO

FL:dh

Encl.

If this information is required in an accessible format, please contact the Township at 705-432-2355.

TownshipOfBrock.ca

The Hon. Caroline Mulroney, Minister of Transportation - caroline.mulroney@pc.ola.org CC. The Hon. Doug Ford, Premier of Ontario - Premier.Correspondence@ontario.ca The Hon. Stephen Lecce, Minister of Education - stephen.lecce@pc.ola.org The Hon. Peter Bethlenfalvy, Minister of Finance - peter.bethlenfalvy@pc.ola.org The Hon. Kinga Suma, Minister of Infrastructure - kinga.surmaco@pc.ola.org Lindsey Park, MPP, Durham - LPark@ola.org Laurie Scott, MPP, Haliburton-Kawartha Lakes-Brock - laurie.scottco@pc.ola.org Susan Cassel, City Clerk, City of Pickering - clerks@pickering.ca Cheryl Bandel, Acting Regional Clerk - clerks@durham.ca Becky Jamieson, Director of Corporate Services/Clerk, Township of Scugog clerks@scugog.ca Nicole Cooper, Director of Legislative & Information Services, Town of Ajax clerks@ajax.ca Chris Harris, Clerk, Town of Whitby – clerks@whitby.ca Debbie Leroux, Clerk, Township of Uxbridge - info@town.uxbridge.on Mary Medeiros, City Clerk, City of Oshawa - service@oshawa.ca June Gallagher, Clerk, Municipality of Clarington – clerks@clarington.net



Corporate Services Department Legislative Services

Sent by Email

March 4, 2022

Carolyn Morton Chairperson Durham District School Board carolyn.morton@ddsb.ca Morgan Ste. Marie Chairperson Durham Catholic District School Board morgan.ste.marie@dcdsb.ca

85/22 CII

Subject: Re: Provincial Funding to Municipalities to Widen Dead-End Roads in Durham Region for the Safe Operation of School Buses Corr. 13-22 File: A-1400-001-22

The Council of The Corporation of the City of Pickering considered the above matter at a meeting held on February 28, 2022 and adopted the following resolution:

That Corr. 13-22, from Carolyn Morton, Chairperson, Durham District School Board and Morgan Ste. Marie, Chairperson, Durham Catholic District School Board, dated February 3, 2022, regarding Provincial Funding to Municipalities to Widen Dead-End Roads in Durham Region for the Safe Operation of School Buses, be received and endorsed.

A copy of the original correspondence is attached for your reference.

Should you require further information, please do not hesitate to contact the undersigned at 905.420.4660, extension 2019.

Yours truly

Case

Susan Cassel City Clerk

SC:am

Enclosure

Copy: The Hon. Doug Ford, Premier of Ontario The Hon. Caroline Mulroney, Minister of Transportation The Hon. Stephen Lecce, Minister of Education The Hon. Peter Bethlenfalvy, Minister of Finance The Hon. Kinga Surma, Minister of Infrastructure Lindsey Park, Member of Provincial Parliament, Durham Laurie Scott, Member of Provincial Parliament, Haliburton-Kawartha Lakes-Brock Christine Thatcher, Trustee, Town of Whitby, Durham District School Board Patrice Barnes, Trustee, Town of Ajax, Durham District School Board Michael Barrett, Trustee, City of Oshawa, Durham District School Board Chris Braney, Trustee, City of Pickering, Durham District School Board Paul Crawford, Trustee, City of Pickering, Durham District School Board Donna Edwards, Trustee, Town of Ajax, Durham District School Board Darlene Forbes, Trustee, City of Oshawa, Durham District School Board Niki Lundguist, Trustee, Town of Whitby, Durham District School Board Linda Stone, Trustee, City of Oshawa, Durham District School Board Scott Templeton, Trustee, Town of Whitby, Durham District School Board John Rinella, Trustee, Town of Whitby, Durham Catholic District School Board Richard Damianopoulos, Trustee, Townships of Scugog, Uxbridge and Brock, Durham Catholic District School Board Robert De Souza Trustee, City of Oshawa, Durham Catholic District School Board Monique Forster, Trustee, Town of Ajax, Durham Catholic District School Board Jim McCafferty, Trustee, City of Pickering, Durham Catholic District School Board Janice Oldman, Trustee, Town of Ajax, Durham Catholic District School Board Mikhail Yurkoski, Trustee, Town of Whitby, Durham Catholic District School Board Cheryl Bandel, Acting Regional Clerk, Regional Municipality of Durham Becky Jamieson, Director of Corporate Services/Clerk, Township of Scugog Nicole Cooper, Director of Legislative & Information Services, Town of Ajax Chris Harris, Clerk, Town of Whitby Fernando Lamanna, Clerk, Township of Brock Debbie Leroux, Clerk, Township of Uxbridge Mary Medeiros, City Clerk, City of Oshawa

Chief Administrative Officer

Corr. 13-22

February 3, 2022

Honourable Caroline Mulroney Minister of Transportation 777 Bay Street, 5th Floor Toronto, ON M7A 1Z8 <u>caroline.mulroney@pc.ola.org</u>

Re: Provincial funding to municipalities to widen dead-end roads in Durham Region for the safe operation of school buses

Dear Minister Mulroney,

We are writing to you on behalf of Durham Student Transportation Services (DSTS) as the Durham District School Board (DDSB) and Durham Catholic District School Board (DCDSB) representatives to request that provincial infrastructure funding be provided to municipalities to ensure they can appropriately construct areas for school bus vehicles to safely turn around on dead-end roads. Many dead-end roads, particularly in rural areas of the municipalities of Durham Region, do not currently have the appropriate conditions and turning radius for school bus vehicles to turn around safely.

As you are no doubt aware, student transportation is complex, requiring careful attention to safety considerations, routing, vehicle size and student needs. It has been suggested that spotters be available on bus routes to facilitate safe turnarounds of school bus vehicles on dead-end roads, and that buses should make three-point turns utilizing private driveways. The significant shortage of school bus drivers, the cost prohibitive nature of adding a second driver on each bus route, the liability of using private property, and the increased risk of potential accident when attempting to turn around on existing dead-end roads where there is no certainty that private driveways will be maintained to an appropriate standard, mean this solution is simply not feasible. Unfortunately, there have been times in the past when buses have been stuck in ditches and on shoulders. Alternatively, the use of smaller school bus vehicles on routes where dead-end roads are present has been considered, but in many cases, the roads are still not wide enough to facilitate safe turnaround and the driver shortage and cost increase of running additional buses on single routes confirm this solution is also not feasible.

In seeking ways to mitigate additional stress to school bus drivers who are already managing the significant responsibility of transporting students, we have worked with municipalities through their Public Works and Transportation departments to explore and determine feasibility of all available solutions. Unfortunately, municipalities have not been willing to make upgrades to their roadways and this issue has been a cause for many conflicts between DSTS and municipalities over the past few years.

We do understand that municipalities may not have sufficient funding from the property tax base to do this and are unlikely to increase taxes to fund such an endeavour. Ultimately, dead-end roads need to be widened to accommodate an appropriate turning radius for school buses. Alternatively, student transportation providers are left with no choice but to find safe places for school buses to stop to pick-up passengers. As municipalities are responsible for the provision and maintenance of roadways that are safe for bus and all other vehicle travel, funding to complete these projects is essential and that is why

we are reaching out directly to you to seek your support in providing funding for these types of turnarounds.

In addition to seeking infrastructure funding, we are also advocating for proactive change. Going forward all municipalities should be required to construct subdivisions and roads where the design of any dead-end roads includes a wide enough radius for school bus vehicles to safely turn around.

Thank you in advance for your time and attention to this matter. We look forward to your response.

Sincerely,

| Carolyn Morton | Morgan Ste. Marie |
|------------------------------|---------------------------------------|
| Chairperson | Chairperson |
| Durham District School Board | Durham Catholic District School Board |

Cc:

Hon. Doug Ford, Premier of Ontario
Hon. Kinga Surma, Minister of Infrastructure
Hon. Peter Bethlenfalvy, Minister of Finance
Hon. Stephen Lecce, Minister of Education
M.P.P Lindsey Park, Durham
M.P.P Laurie Scott, Haliburton – Kawartha Lakes – Brock
Trustees, Durham District School Board
Trustees, Durham Catholic District School Board
Durham Regional Council
Municipal Councils, Cities of Pickering and Oshawa, Towns of Ajax and Whitby, Townships of Brock,



| Corporate Services Department Legislative Services Division | | |
|--|----------------------------|--|
| Date & Time Received: | April 04, 2022 11:10 am | |
| Original To: | CIP | |
| Copies To: | | |
| Take Appropriate A | ction File | |
| Notes/Comments: | | |

Margaret Quirk, BASc MAYOR

Resolution by Town of Georgina Council dated March 2, 2022

RESOLUTION NO. C-2022-0080

Moved By Councillor Neeson Seconded By Councillor Fellini

WHEREAS Lake Simcoe is one of Ontario's largest watersheds, home to First Nations since time immemorial, and situated in the growing communities of Simcoe County, York Region, Durham Region, and the cities of Barrie and Orillia;

WHEREAS the watershed faces threats due to eutrophication, largely from phosphorus runoff and other contaminants into the lake and its tributaries;

WHEREAS the lake is a significant source of drinking water, as well as being integral for local recreation, tourism, agriculture and other key economic drivers;

WHEREAS the previous federal government funded a "Lake Simcoe Clean-Up Fund" of \$65 million over 10 years between 2007 - 2017, but that fund has not been renewed;

WHEREAS during the 2019 federal election, the Hon. Chrystia Freeland committed \$40 million over 5 years towards Lake Simcoe;

And WHEREAS during the 2021 federal election, the Liberal Party of Canada committed to "Implement a strengthened Freshwater Action Plan, including an historic investment of \$1 billion over 10 years. This plan will provide essential funding to protect and restore large lakes and river systems, starting with the Great Lakes-St. Lawrence River System, Lake Simcoe...";

And WHEREAS the Conservative Party of Canada also committed to re-funding the Lake Simcoe Clean-Up Fund in the 2019 and 2021 general elections with an investment of \$30 million over five years;

And WHEREAS, further to the Minister of the Environment and Climate Change's mandate letter dated December 16th, 2021, which directs the Minister to "...establish a Canada Water Agency and implement a strengthened Freshwater Action Plan, including a historic investment to provide funding to protect and restore large lakes and river systems, starting with the Great Lakes-St. Lawrence River System, Lake Simcoe..."

THEREFORE BE IT RESOLVED that the Council of the Town of Georgina:

 Supports federal funding for a Lake Simcoe Restoration Fund that represents a significant percentage of the overall Freshwater Action Plan Fund, with funding in excess of previous commitments, beginning in the 2022 budget;

Georgina, 26557 Civic Centre Rd., Keswick ON L4P 3G1 905-476-4301 Sutton 905-722-6516 Pefferlaw 705-437-2210 mquirk@georgina.ca www.georgina.ca

- 2. Asks that such funding be used to undertake:
 - 1. Shoreline mitigation and restoration, including in the tributaries of the Holland River, Maskinonge River, Black River, Pefferlaw River and the Holland Marsh;
 - 2. The assistance of the federal government to achieve up to or more than 40 percent high quality natural cover;
 - 3. Projects to ameliorate contaminated sites in the watershed;
 - Upgrades to help retrofit municipal infrastructure such as wastewater and stormwater facilities to decrease total current discharges from existing facilities;
 - 5. Purchasing and conservation of more forests and wetlands under the auspices of the Lake Simcoe Region Conservation Authority (LSRCA); and
- 3. That a copy of this resolution, along with a letter from the Mayor, be sent to the federal Minister of Finance; the Minister of the Environment and Climate Change; the President of the Treasury Board; the Members of Parliament for York-Simcoe, Newmarket-Aurora, Barrie-Springwater-Oro-Medonte, Barrie-Innisfil, Simcoe North, Haliburton-Kawartha Lakes-Brock, and Durham; and to all Lake Simcoe-region municipalities and the LSRCA, with a request for their endorsement.

Carried Unanimously.



Margaret Quirk, BASc MAYOR

March 29, 2022

The Honourable Chrystia Freeland PC MP Deputy Prime Minister and Minister of Finance Department of Finance Canada House of Commons Parliament Buildings OTTAWA, Ontario K1A 0G5

Re: Lake Simcoe Restoration Fund

Honourable Deputy Prime Minister Freeland:

I am writing to you today to make a pre-budget submission in accordance with a motion presented by my colleague Councillor Dave Neeson and passed unanimously by members of the Town of Georgina Council asking that the federal government fulfil bipartisan commitments towards creating a Lake Simcoe Restoration Fund in the upcoming federal budget.

The motion is enclosed for your reference.

As you know, both local Liberal and Conservative MPs ran on the promise of restoring and exceeding funding that used to exist to help protect Lake Simcoe under the auspices of the Lake Simcoe Clean-up Fund. You yourself made such a commitment of a \$40-million fund during the 2019 election in Barrie. The commitment to a billion-dollar Freshwater Action Fund, which would include funding for Lake Simcoe, is in the Hon. Steven Guibeault's mandate letter as Minister of the Environment and Climate Change.

We ask that funding greater than previous commitments be invested to protect the Lake Simcoe watershed in this year's budget. Such funding should be over and above previous commitments given that funding for the Lake has been in hiatus since the previous fund expired in 2017, and due to inflationary pressures. As the motion outlines, such funding could be used for land conservation, shoreline restoration, cleaning up contaminated sites, reducing discharges from existing wastewater treatment plants, and other tangible means to restore the health of the watershed.

The Town of Georgina and other Lake Simcoe Region Municipalities, are growing and so we need to take environmental mitigation and restoration efforts seriously, alongside a federal partner.

Georgina, 26557 Civic Centre Rd., Keswick ON L4P 3G1 905-476-4301 Sutton 905-722-6516 Pefferlaw 705-437-2210 mquirk@georgina.ca www.georgina.ca I understand this motion has also passed in the Town of Bradford West Gwillimbury, the Town of Innisfil, the Town of Newmarket and is being considered by several other municipalities across our region, demonstrating, I believe, the great unity in our area for federal action to protect Lake Simcoe.

Thank you for considering this request.

Sincerely yours,

Mayor Margaret Quirk

Town of Georgina

cc:

Hon. Steven Guibeault, PC MP, Minister of Environment and Climate Change, House of Commons, Ottawa, ON K1A 0A6

Hon. Mona Fortier PC MP, Federal President of the Treasury Board

Tony Van Bynen, Newmarket-Aurora MP

Scot Davidson, York-Simcoe MP

Doug Shipley, Barrie-Springwater-Oro-Medonte MP

John Brassard, Barrie-Innisfil MP

Adam Chambers, Simcoe-North MP

Jamie Schmale, Haliburton-Kawartha Lakes-Brock MP

Erin O'Toole, Durham MP

Lake Simcoe Region Conservation Authority c/o Robert Baldwin, CAO

Lake Simcoe-region Municipalities; Mayors and Councils

| C | | * * * | | |
|----|---------|-------|------|---|
| | | | 200 | |
| | | | Y | |
| | T | T | コ | |
| | She was | | 3 | |
| PI | MPTON | * | MING | 3 |
| - | MPION | MAO | MING | ~ |

| | Corporate Services Department Legislative Services Division | | |
|------------------------------|--|--|--|
| Date & Time | April 06, 2022 | | |
| Received: | 10:58 am | | |
| Original To: | CIP | | |
| Copies To: | | | |
| Take Appropriate Action File | | | |
| Notes/Comments: | | | |

Doug Ford, Premier of Ontario premier@ontario.ca (Sent via email)

April 1st 2022

Re: Funding Supports for Infrastructure Projects – Bridge / Culvert Replacements in Rural Municipalities

Please be advised that on March 30th 2022 the Town of Plympton-Wyoming Council passed the following motion supporting the Township of Clearview regarding their resolution for Funding Supports for Infrastructure Projects – Bridge / Culvert Replacements in Rural Municipalities (attached).

Motion 18 Moved by Gary Atkinson Seconded by Mike Vasey That Council support correspondence item 'n' from Township of Clearview regarding Funding Supports for Infrastructure Projects – Bridge / Culvert Replacements in Rural Municipalities. Motion Carried.

If you have any questions regarding the above motion, please do not hesitate to contact me by phone or email at <u>dgiles@plympton-wyoming.ca</u>.

Sincerely,

Jenny How

Denny Giles Deputy Clerk Town of Plympton-Wyoming

Cc: (all sent via e-mail) Hon. Peter Bethenfalvy, Ontario Minister of Finance <u>minister.fin@ontario.ca</u> Hon. Chrystia Freeland, Federal Minister of Finance <u>chrystia.freeland@fin.gc.ca</u> ROMA <u>roma@roma.on.ca</u> AMO <u>amo@amo.on.ca</u> All Ontario Municipalities From: Municipal Finance Officers Association of Ontario <no-reply@mfoa.on.ca> Sent: March 30, 2022 6:15 PM To: Clerks <Clerks@durham.ca> Subject: Province Tables Bill 109, More Homes for Everyone Act, 2022







Hello,

Province Releases Bill 109, More Homes for Everyone Act, 2022

Minister Steve Clark has tabled Bill 109, *More Homes for Everyone Act, 2022.* Subsequent consultations are now open.

In response to the recent Housing Affordability Task Force Report and the Provincial-Municipal Housing Summit, Minister Steve Clark has tabled <u>Bill 109</u>, <u>More Homes for Everyone Act, 2022</u> (Bill 109). Bill 109 is part of a four-year plan to implement the recommendations from the Housing Affordability Task Force Report. The omnibus bill includes changes to the *Development Charges Act, 1997, Planning Act, 1990*, and more. Some highlights of the proposed changes include:

Changes to the Development Charges Act, 1997

• Increasing transparency by requiring Treasurer Statement's relating to development charge bylaws available to the public on municipal websites.

Changes to the Planning Act, 1990

- Municipalities that do not process site plan applications and official plan amendment applications within the legislated timelines will need to gradually refund the application fees: 50% of the fee if not processed within 60 days of receiving a completed application, 75% of the fee if not processed within 75 days of receiving a completed application, full refund of the fee if not processed within 120 days of receiving a completed application.
- Creation of a Community Infrastructure and Housing Accelerator, a new tool to help accelerate the municipal planning process. Municipalities would need to pass a council resolution and submit a formal request to the Minister of Municipal Affairs and Housing to utilize the tool.
- Require municipalities with a Community Benefits Charge by-law to publicly consult and undergo a by-law review every 5 years.
- For Transit-Oriented Community developments, alternative parkland dedication rates are amended to allow: for sites with 5 hectares or less, parkland dedication rate is capped at 10% of the land or its value; for sites with more than 5 hectares, parkland dedication rate is capped at 15% of the land or its value.
- For Transit-Oriented Community developments, the Minister of Infrastructure may identify encumbered land to be conveyed for parkland or other public recreational purposes.
- Empower the Minister of Infrastructure to make a regulation to authorize land owners and applicants the use of types of surety bonds and other prescribed instruments to secure agreements for local approval of land use planning matters.

The Province has also announced a number of consultations related to housing, available on the Environmental Registry of Ontario and Regulatory Registry.

• <u>Seeking Feedback on Housing Needs in Rural and Northern Municipalities</u> - this consultation is seeking feedback on ways to address the unique housing needs of rural and northern

municipalities in Ontario (comments close April 29, 2022).

- Opportunities to increase missing middle housing and gentle density, including supports for multigenerational housing this consultation is focused on finding ways to support gentle density and increase Ontario's missing middle housing, including encouraging multigenerational housing solutions (comments close April 29, 2022).
- <u>Community Infrastructure and Housing Accelerator Proposed Guideline</u> the proposed guideline would set out matters such as where and how to apply the proposed Community Infrastructure and Housing Accelerator tool (comments close April 29, 2022).
- <u>Proposed Planning Act Changes (the proposed More Homes for Everyone Act, 2022)</u> this consultation is related to Schedule 5 of Bill 109 (comments close April 29, 2022).
- Proposed Development Charges Act changes (the proposed More Homes for Everyone Act, 2022) this consultation is related to Schedule 2 of Bill 109 (comments close April 29, 2022).
- Proposed amendments to O. Reg. 82/98 under the Development Charges Act, 1997 in support of the proposed More Homes for Everyone Act, 2022 - this consultation relates to reporting requirements for municipalities that levy DCs (comments close April 6, 2022).
- Proposed amendments to O. Reg. 509/20 under the Planning Act in support of the proposed More Homes for Everyone Act, 2022 - this consultation relates to reporting requirements for municipalities that have a CBC by-law or parkland dedication provision (comments close April 6, 2022).

MFOA Next Steps

MFOA staff are currently reviewing Bill 109 and subsequent consultations and will continue to monitor the situation and update its members. To hear initial thoughts from your peers, sign up for MFOA's April Discussion Forums by population size:

- Population Size 100,000+ April 1 at 10AM
- Population Size 10,000 100,000 April 1 at 12PM
- Population Size Under 10,000 April 1 at 2PM

Join MFOA on April 13th from 12-1:30PM EST for **Affordable Housing and Housing Affordability**, a discussion forum on the municipal role in housing. Learn from our panel of experts and chat with your colleagues on this hot button issue. Registration is now open, <u>click here to learn more</u>.

Our Sponsors



Contact Us: Municipal Finance Officers' Association of Ontario 2169 Queen Street East, 2nd Floor Toronto, Ontario, M4L 1J1 Tel.: (416) 362-9001 Fax: (416) 362-9226

Unsubscribe

Powered by Higher Logic