

City of Toronto

Note: 1) This map forms part of the Official Plan of The Regional Municipality of Durham and must be read in conjunction with the text. 2) Roads are for reference purposes only. 3) Adopted by Regional Council, as Amended - May 2023. Sources: 1) Regional Natural Heritage System: In partnership with legal Area Municipalities and Consequences

Ajax

Sources:
 1) Regional Natural Heritage System: In partnership with local Area Municipalities and Conservation Authorities, 2023, and Ministry Of Natural Resources and Forestry, 2017.
 2) Enhancement Opportunity Areas: In Partnership with local Conservation Authorities, 2023.

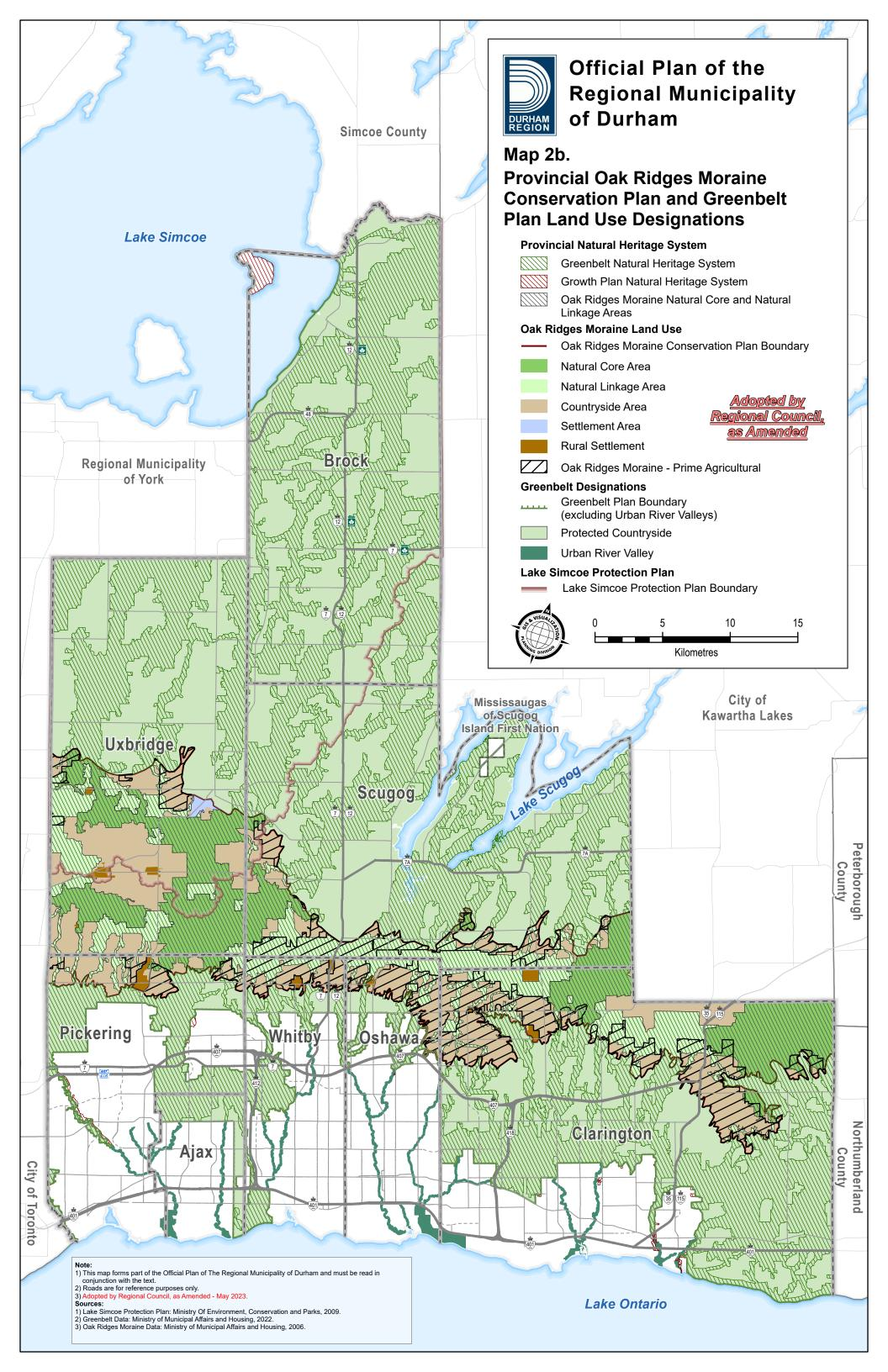
#6

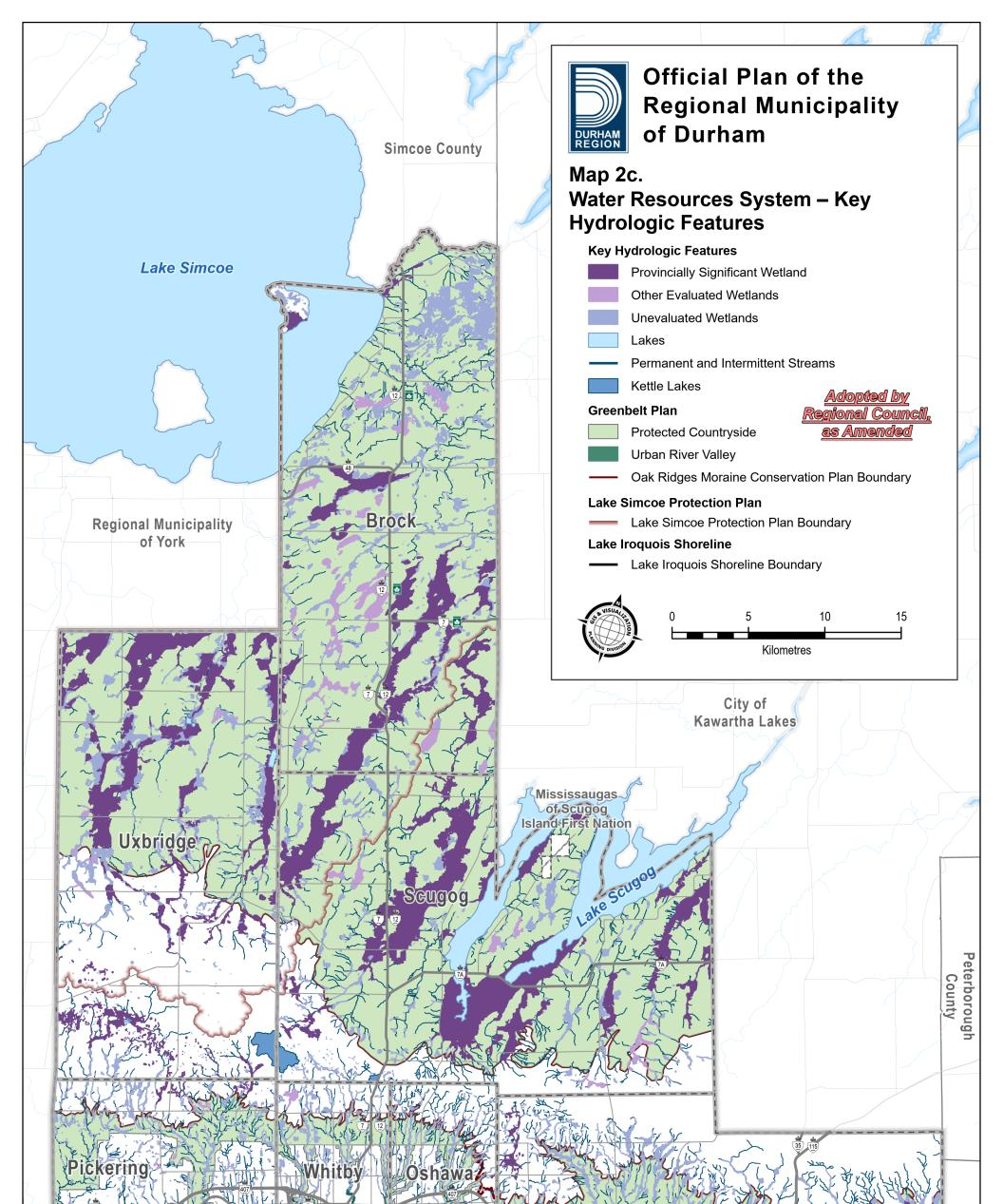
Lake Ontario

Clarington

Northumberland

County





Ċ

laring

Lake Ontario

Northumberland

0 ounty

<u><u></u></u> of Toronto

- Note:

 1) This map forms part of the Official Plan of The Regional Municipality of Durham and must be read in conjunction with the text.

 2) Roads are for reference purposes only.

 3) This map may not depict all relevant features. The absence of a feature on this map shall not be construed as evidence that a feature does not exist on the landscape. Site-specific investigation may be required.

 4) Adopted by Regional Council, as Amended May 2023.

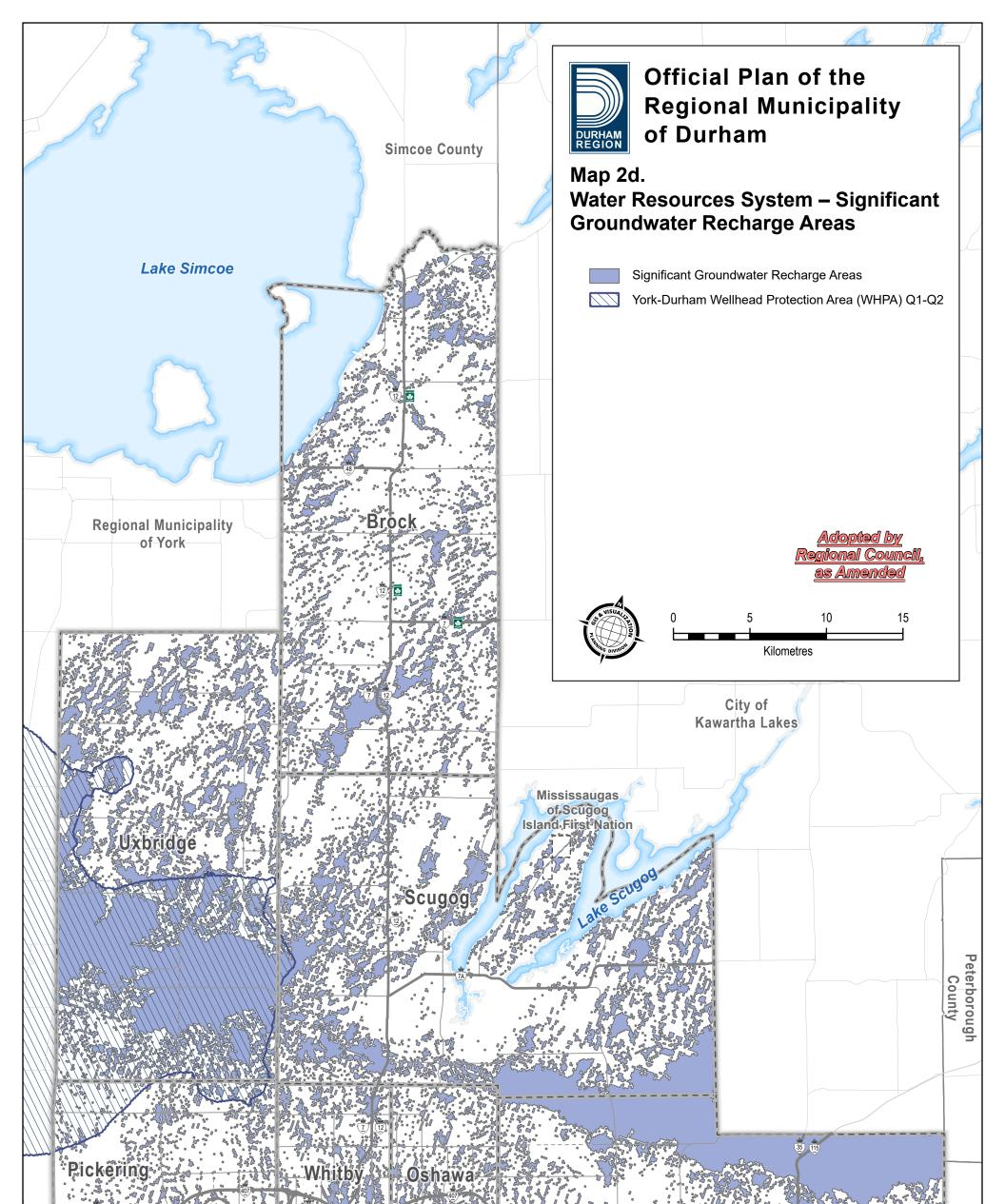
 Sources:

 1) Water Features: In partnership with local Conservation Authorities, 2021, and Ministry of Natural Resources and Forestry, 2019/2023.

 2) Greenbelt Data: Ministry of Municipal Affairs and Housing, 2022.

 3) Oak Ridges Moraine Data: Ministry of Municipal Affairs and Housing, 2006.

 4) Lake Iroquois Shoreline: © The Regional Municipality of Durham.



City of Toronto

80

老 (2)

- Note:

 1) This map forms part of the Official Plan of The Regional Municipality of Durham and must be read in conjunction with the text.

 2) Roads are for reference purposes only.

 3) This map may not depict all relevant features. The absence of a feature on this map shall not be construed as evidence that a feature does not exist on the landscape. Site-specific investigation may be required.

 4) Adopted by Regional Council, as Amended May 2023.

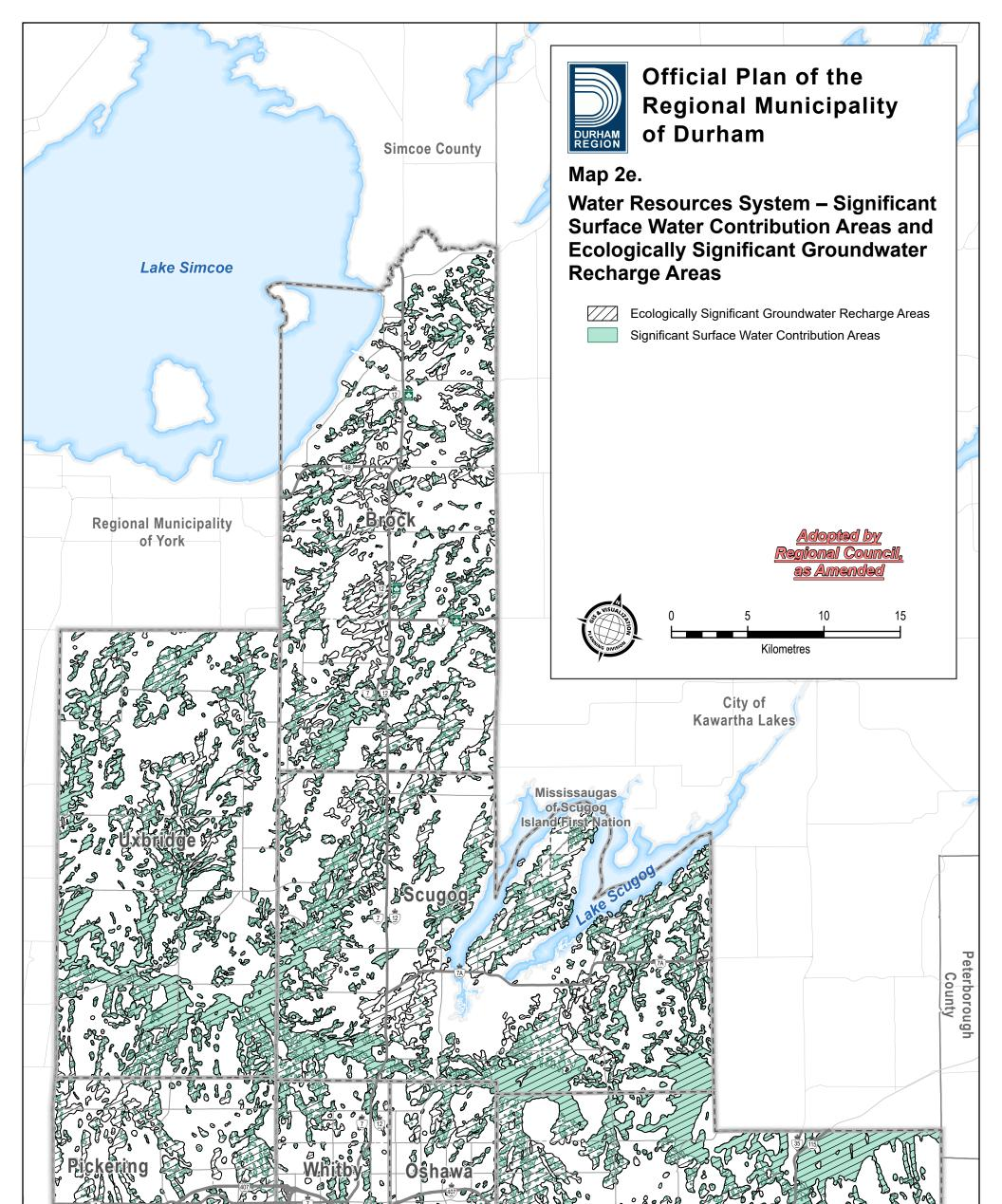
Adopted by Regional Council, as Amended - May 2023. Sources: Water Resources: © The Regional Municipality of Durham, 2021.

Lake Ontario

aringtor

Northumberland

County



City of Toronto

- Note:

 1) This map forms part of the Official Plan of The Regional Municipality of Durham and must be read in conjunction with the text.

 2) Roads are for reference purposes only.

 3) This map may not depict all relevant features. The absence of a feature on this map shall not be construed as evidence that a feature does not exist on the landscape. Site-specific investigation may be required.

 4) Adopted by Regional Council, as Amended May 2023.

4) Adopted by Regional Council, as Amended - May 2023.

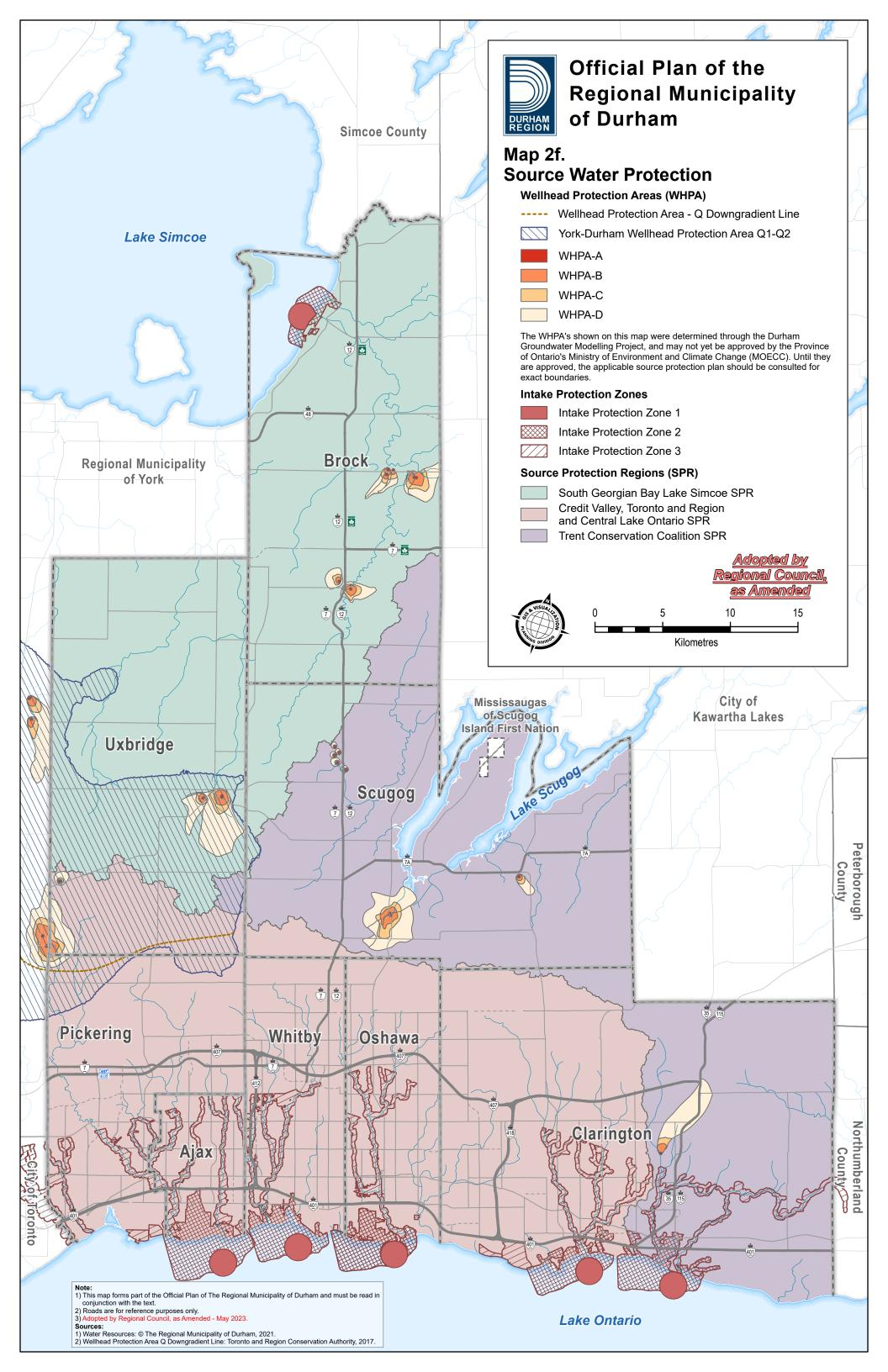
a) National Devices and the regional Municipality of Durham, 2021.

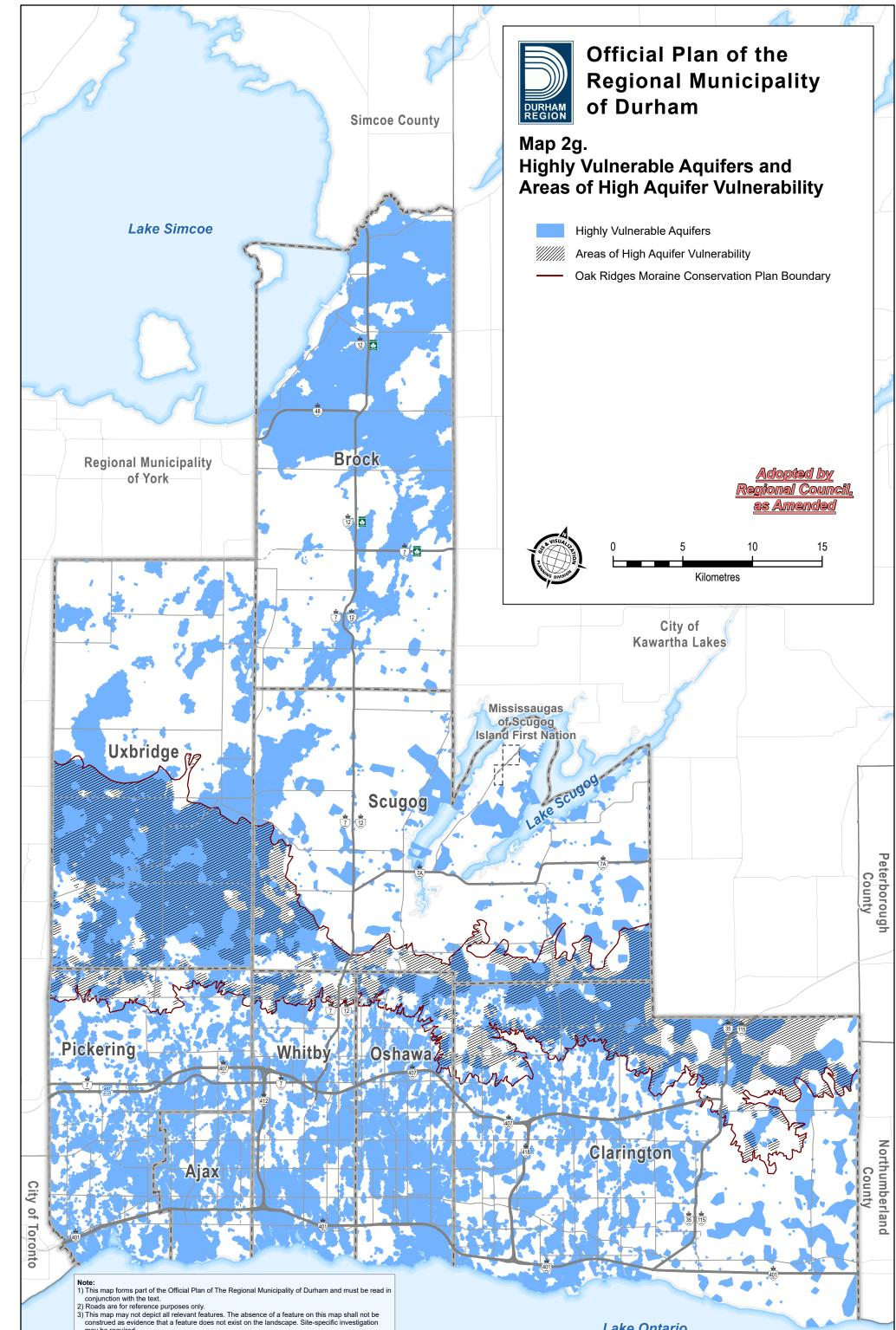
Lake Ontario

4

 \bigtriangledown

Northumberland ounty





may be required.

4) Adopted by Regional Council, as Amended - May 2023

a) Adopted by Regional ocarbo, as anoned any provide any

Lake Ontario

