If this information is required in an accessible format, please contact 1-800-372-1102 ext. 2564



The Regional Municipality of Durham Report

To:	Planning and Economic Development Committee
From:	Commissioner of Planning and Economic Development
Report:	#2021-P-7
Date:	March 2, 2021

Subject:

Envision Durham – Proposed Policy Directions, File: D12-01

Recommendation:

That the Planning and Economic Development Committee recommends:

That this report be received for information.

Report:

1. Purpose

- 1.1 The purpose of this report is to advise Committee members that Proposed Policy Directions, contained in Attachment #1, are being released for public and agency comment. These policy directions are a key component of Envision Durham, the Municipal Comprehensive Review (MCR) of the Regional Official Plan (ROP).
- 1.2 Comments on the Proposed Policy Directions are being requested by June 30, 2021, a 120-day (four month) submission window.
- In addition, submissions for new and/or amended requests for Settlement Area Boundary Expansion are requested by May 31, 2021, a 90-day submission window.

2. Previous Reports and Decisions

- 2.1 Envision Durham is a multi-year project that received authorization to proceed in May 2018, see Report <u>#2018-COW-93</u>. This project has been the subject of several reports to Council. Recent activities have included:
 - a. Developing and reporting upon the Employment Area conversion criteria and submission process (see Reports <u>#2020-P-11</u> and <u>#2020-INFO-94</u>);
 - b. Commenting on Amendment 1 to A Place to Grow (Growth Plan), which updated population and employment forecasts for Durham to 2051 (see Reports <u>#2020-P-14</u> and <u>#2020-INFO-83</u>);
 - c. Establishing a new framework, with a streamlined structure and approach to support a new and compelling ROP (see Report <u>#2020-P-24</u>); and
 - d. Examining and preparing proposed policy directions and delineations for existing and future Major Transit Station Areas, to be provided as a standalone amendment (see Report <u>#2020-P-27</u>).

3. Background

- 3.1 Envision Durham is currently in Stage 3 ("Direct"). The attached Proposed Policy Directions were developed and informed based on best practice reviews, research, public engagement and feedback received during Stages 1 ("Discover") and 2 ("Discuss") of the Envision Durham process. They are also intended to respond to submissions received through Stage 2, a summary of which can be found at <u>durham.ca/EnvisionDurhamSubmissions</u>.
- 3.2 These Proposed Policy Directions present potential changes to land use planning policies, and public input is being requested. The proposed directions are not intended to be exhaustive but introduce certain directions where further input is being sought before draft policies are introduced within a proposed new ROP.
- 3.3 As a key component of Envision Durham, a Growth Management Study (GMS) is being completed in two phases. The first phase of the GMS focuses on the completion of a Land Needs Assessment (LNA). The LNA is a comprehensive review and calculation of the Region's land base, including existing urban areas, to determine how the Growth Plan population and employment forecasts can be accommodated and how much, if any, additional urban land is required. The second phase of the GMS, if required, will focus on determining the most appropriate location for Urban Boundary Expansions.

3.4 Attachment #2 to this report provides a Growth Opportunities and Challenges Report prepared by the Region's consultants. This report serves as a starting point for the LNA and related technical studies and provides essential context; discusses impacts from broader demographic and economic trends, local growth and development trends; and describes other factors that affect growth. The Growth Opportunities and Challenges Report includes several recommendations that will carry forward into the LNA and help shape the overall outcome of the GMS.

4. Overview of Proposed Policy Directions

- 4.1 Based on the framework endorsed by Regional Council in November 2020, the proposed policy directions provide an indication of how the new ROP will be structured around chapters that represent seven balanced, aspirational, outcome-oriented Strategic Directions, reflective of the region's diverse characteristics:
 - a. Prosperous Economy;
 - b. Healthy Communities;
 - c. Supportive Infrastructure;
 - d. Vibrant Urban System;
 - e. Thriving Rural System;
 - f. Protected Greenlands System; and
 - g. Connected Transportation System.
- 4.2 Each Strategic Direction describes a series of policy topics, discusses comments where received and introduces proposed policy direction(s), where applicable.
- 4.3 Global events, such as the COVID-19 pandemic, underscore the importance of planning and preparing for a resilient, prosperous economy at the regional scale. To date, the economic disruption of COVID-19 has been severe, while the longer-term sustained economic impact worldwide, and more specifically within Durham, is largely unknown.
- 4.4 The impacts of COVID-19, resulting primarily from travel restrictions and economic disruption, are anticipated to have a negative impact on near term labour force growth and keep near-term (i.e. 2020 and 2021) immigration levels across Canada, including in Durham, below recent historical averages. On the other hand, the Oshawa CMA had the highest rate of population growth in 2020, Canada-wide. While the Region has limited control over its ability to influence these macro-economic and policy factors, the Region does have the ability to recognize emerging trends. As a result, staff will continue to closely monitor the impacts of

COVID-19 on near-term and long-term population and employment growth across the GGH and Durham.

4.5 To solicit feedback on the Proposed Policy Directions, an online survey was developed to help facilitate input. Each proposed policy direction has been highlighted by report section, with a corresponding "poll" survey at <u>durham.ca/EnvisionDurhamDirections</u>. Specific comments can also be provided directly into the survey for each proposed direction.

Prosperous Economy

- 4.6 Economic development objectives evolve over time with changes in broader economic trends, regional growth, and in response to changing local priorities and issues. Proposed policy directions that are intended to support a prosperous economy include:
 - a. Determining and implementing an appropriate supply of Employment Areas with access to municipal water and sewage services;
 - b. Supporting balanced population and employment growth and the diversification of the region's employment base;
 - c. Supporting collaboration with educational institutions and the business community in programs that create and maintain a highly skilled regional labour force;
 - d. Supporting the agricultural and agri-food sector, including new opportunities for agri-tourism, on farm diversified uses and the diversification of agricultural operations; and
 - e. Recognizing the importance of, and encouraging the expansion of leadingedge technologies, including high-speed broadband infrastructure.

Healthy Communities

- 4.7 The built environment has a direct effect on our health. Establishing and implementing policies that shape the development of healthy communities that address quality of life, health, safety, convenience and well-being of present and future residents is one of the primary functions of an official plan.
- 4.8 Proposed policy directions intended to foster healthy communities include:
 - a. Introducing a greenhouse gas (GHG) emission reduction target in the new ROP so as to achieve net-zero as an aspirational objective;

- b. Encouraging and supporting climate resilient development, redevelopment and retrofits;
- c. Encouraging community hubs in transit-supportive locations where existing cultural and community services and facilities exist, especially within Strategic Growth Areas;
- d. Collaborating with area municipalities on developing age-friendly design guidelines;
- e. Completing a Regional Housing Assessment Report to enable the Region's area municipalities to undertake Inclusionary Zoning within their respective jurisdictions; and
- f. Establishing a new affordable housing target of at least 35 per cent of new housing within Strategic Growth Areas.

Supportive Infrastructure

- 4.9 Ensuring supportive municipal infrastructure is in place (or will be in place for future needs) and maintained on a regular basis is essential for a growing, economically competitive region. Proposed policy directions intended for supportive infrastructure include:
 - a. Encouraging stormwater management practices supporting low impact development (LID) and sustainable urban design within the public realm;
 - Recognizing energy conservation and efficiency measures, and renewable and alternative energy systems as critical to reducing greenhouse gas emissions;
 - c. Adapting and building resiliency to the impacts of climate change; and
 - d. Permitting and promoting alternative energy systems and renewable energy systems in accordance with provincial and federal requirements, while prohibiting large-scale commercial renewable energy facilities in Prime Agricultural Areas and critical environmental areas.

Vibrant Urban System

4.10 The Urban System is comprised of lands within the Region's Urban Area Boundary, designated to accommodate the vast majority of the region's forecasted population and employment growth. The Urban System is intended to comprise distinct Urban Areas, functioning as healthy and complete communities, and guided by policies that aim to separate incompatible uses, provide for focal points, concentrations of urban activities and essential connections.

- 4.11 Additional policy directions for the Urban System and finalization of those proposed will be released as the various phases of the GMS are completed.
- 4.12 Some of the proposed policy directions that would foster a vibrant Urban System, as contained with Attachment #1, include:
 - a. Reviewing and refining existing Regional Centres against the density targets and planned function as described in ROP policy, in consultation with area municipal staff;
 - b. Designating and delineating Regional Centres in Beaverton, Cannington, Sunderland, Uxbridge and Port Perry as "Rural Regional Centres" in recognition of their role as unique places and their historic function;
 - c. Designating Highway 2 from the Toronto/Durham border easterly to Highway 418 in Clarington, and Simcoe Street from Gibb Street in downtown Oshawa to Highway 407 as "Rapid Transit Spine Intensification Corridors", signaling their status as Strategic Growth Areas with densities, built form and a mix of uses that will support Light Rail Transit in the long term;
 - d. Allowing Places of Worship within Employment Areas subject to meeting criteria including land use compatibility; and
 - e. Encouraging the redevelopment of brownfield sites and greyfield sites and prioritize the redevelopment of brownfield and greyfield sites within Strategic Growth Areas and other intensification areas.
- 4.13 If necessary, settlement area boundary expansions will be considered through the GMS (Phase 2), after the completion of the LNA, that will determine the amount of urban land required to accommodate the 2051 growth forecasts.
- 4.14 To inform this work, a 90-day submission window for new and/or amended requests for Settlement Area boundary expansions will allow proponents the opportunity to respond to or address the criteria identified within Settlement Area Boundary Expansion section of Attachment #1.
- 4.15 The final date to submit a Settlement Area boundary expansion request for consideration through Envision Durham will be May 31, 2021. All submissions and supporting information should be made directly via email to <u>EnvisionDurham@durham.ca</u>.

Thriving Rural System

4.16 The current Rural System comprises 84 per cent of the region's land base and houses approximately eight per cent of Durham's population (54,000 residents).

With almost 300,000 acres of Durham in production, agriculture is one of the largest primary goods producing sectors within the Region. Most of the rural area is planned for agricultural and open space uses, interspersed with rural settlements. Proposed policy directions intended to support a thriving Rural System include:

- Permitting a full range of agricultural, agriculture-related and on-farm diversified uses in accordance with the provincial Guidelines on Permitted Uses in Ontario's Prime Agricultural Areas;
- b. Continuing to prohibit the creation of parcels of land for agricultural uses of less than 40 hectares; and
- c. Requiring the rehabilitation of Aggregate Resource Extraction Areas back to an agricultural condition for sites in Prime Agricultural Areas and incorporating relevant Greenbelt Plan rehabilitation policies.
- 4.17 The Region is currently reviewing the provincial Agricultural System, comprised of the agricultural land base and agri-food network. Systems-based ROP mapping will be developed and refined through 2021 for inclusion in the draft ROP.

Protected Greenlands System

- 4.18 The current Greenlands System comprises approximately 40 per cent of the region's land base weaving through both the Urban and Rural Systems. It contains areas with the highest concentrations of sensitive and/or significant natural features and functions, agricultural and rural lands. Examples of proposed policy directions that would support a protected Greenlands System include:
 - a. Recognizing Traditional Ecological Knowledge in understanding sites and ecological features and in assessing cumulative impacts;
 - Establishing a water resources system that includes ground and surface water features and areas, the Lake Simcoe watershed boundary and former Lake Iroquois Shoreline;
 - c. Ensuring conservation authorities, area municipalities and other stakeholders consider climate change and the effects of severe weather events and cross-watershed impacts while preparing and updating watershed plans;
 - d. Seeking to reduce stormwater runoff volume and pollutant loadings within Designated Urban Areas in the Lake Simcoe watershed, in accordance with the Lake Simcoe Protection Plan; and
 - e. Requiring new development and redevelopment to incorporate native and drought tolerant vegetation.

- 4.19 The Provincial Policy Statement, 2020, requires the establishment of a Natural Heritage System (NHS) that includes key natural heritage features and areas, and the connections between them. In addition to satisfying provincial conformity requirements, a systems-based approach reflects best practices in natural heritage planning because it recognizes the critical role that linkages between features play in establishing and maintaining ecological integrity.
- 4.20 Staff are currently developing a Regional NHS, in consultation with the Envision Durham Conservation Authority and Area Municipal Working Groups. Systemsbased ROP mapping will be developed and refined through 2021 for inclusion in the draft ROP.

Connected Transportation System

- 4.21 The Region's Transportation System is designed to move people and goods. Proposed policy directions for a connected Transportation System include:
 - a. Incorporating Transit Oriented Development (TOD) strategies as part of the development approvals process within Strategic Growth Areas connected by Higher Order Transit corridors;
 - b. Ensuring that the transportation network is designed and planned to support sustainable and multi-modal transportation options of walking, cycling and the use of transit and supports mixed-use development;
 - c. Providing for transit-supportive urban design and an improved active transportation network, so that 80 per cent of residents and workers in the urban area are within 400 metres or a five-minute walk to the nearest transit stop;
 - d. Including the Primary Cycling Network and Regional Trail Network as part of the Regional Transportation System;
 - e. Leveraging the Vision Zero Strategic Road Safety Action Plan through the design of facilities to support active transportation, control traffic speeds and promote safe and attractive environments for pedestrians and cyclists;
 - f. Establishing a new Schedule showing future right-of-way (ROW) width requirements for all arterial roads under regional and area municipal jurisdiction; and
 - g. Ensuring the transportation and road network is designed and planned to support sustainable and multi-modal transportation options of walking, cycling and use of transit.

5. Relationship to Strategic Plan

5.1 This report aligns with/addresses all the strategic goals and priorities in the Durham Region Strategic Plan.

6. Summary

- 6.1 The Proposed Policy Directions were prepared by Regional planning staff in consultation with Regional staff from the Office of the CAO, Legal, Works, Finance, Health, Durham Region Transit, Social Services – Housing Services, and Economic Development and Tourism.
- 6.2 Regional staff continue to meet with and receive input from the Envision Durham Conservation Authority and Area Municipal Working Groups. Feedback from these Working Groups helped to inform the proposed policy directions.
- 6.3 Comments on the Proposed Policy Directions are requested by June 30, 2021, a 120-day submission window. The online survey will be closed to submissions immediately following this date.
- 6.4 Submissions for new and/or amended requests for Settlement Area boundary expansion are requested by May 31, 2021, a 90-day submission window. Submissions should have regard for the criteria outlined in the Settlement Area Boundary Expansion section of the enclosed report and include mapping of the subject property and a description of the proposed land use and built form. Settlement Area boundary expansion requests should be made directly via email to EnvisionDurham@durham.ca.
- 6.5 Following these commenting/submission periods, the proposed policy directions will be reviewed based on feedback received through the consultation process and will form the basis for our new Official Plan's draft policies.

7. Next Steps

- 7.1 The Proposed Policy Directions will be posted to the project web page at <u>durham.ca/EnvisionDurham</u> for public and agency input. Interested parties are encouraged to provide feedback using the online survey at <u>durham.ca/EnvisionDurhamDirections</u>. The Proposed Policy Directions and survey will be announced by way of:
 - a. News releases and public service announcements;
 - b. Social media platforms, including Facebook, Twitter and LinkedIn; and

- c. Email notifications and report circulation, as detailed below.
- 7.2 A copy of this report, the Proposed Policy Directions and an invitation to complete the online survey will be forwarded to Durham's area municipalities, Indigenous communities, conservation authorities, BILD – Durham Chapter, the Ministry of Municipal Affairs and Housing, the Envision Durham Interested Parties List, as well as to any stakeholders that have already made Settlement Area boundary expansion requests and/or inquiries, for review and comment.

8. Attachments

Attachment #1: Proposed Policy Directions

Attachment #2: Growth Challenges and Opportunities Report, prepared by Urban Strategies Inc. and Watson & Associates Ltd. for the Region's Growth Management Study

Respectfully submitted,

Original signed by

Brian Bridgeman, MCIP, RPP Commissioner of Planning and Economic Development

Recommended for Presentation to Committee

Original signed by

Elaine C. Baxter-Trahair Chief Administrative Officer

Proposed Policy Directions Report



March 2021 Durham Region Planning and Economic Development Department These Proposed Policy Directions are published for public and agency comment as part of Envision Durham, the Municipal Comprehensive Review of the Regional Official Plan.

Report contents and proposed directions do not necessarily represent the position of Regional Council on changes that may be considered to the Regional Official Plan.

All information reported and/or collected through this report and related online survey will help inform and be used as part of the Municipal Comprehensive Review.

Please provide your comments on these Proposed Policy Directions by June 30, 2021.

About Envision Durham

Envision Durham, the Municipal Comprehensive Review (MCR) of the Regional Official Plan (ROP), is an opportunity to plan for fundamental change, by replacing the current ROP and establishing a progressive and forward-looking planning vision for the Region to 2051.

The Region is undertaking Envision Durham to review:

- How and where our cities and towns may grow.
- How to use and protect our land and resources.
- What housing types and job opportunities are needed for our residents.
- How people and goods move within, across and beyond our region.

We're planning for an attractive place to live, work, play, grow and invest – and we're asking for your help.

Why review the Official Plan?

The ROP guides decisions on long-term growth, infrastructure investment and development—providing policies to ensure an improved quality of life—to secure the health, safety, convenience and well-being of present and future residents of Durham.

Under the Planning Act, there is a legislative requirement to review the current ROP every five years; whereas new official plans must be reviewed within 10 years of coming into effect. Since the approval of the last ROP update (January 2013), the Province of Ontario has completed several significant provincial policy initiatives, including a coordinated review and update of the following provincial plans:

- The Growth Plan for the Greater Golden Horseshoe, 2017, which was replaced by A Place to Grow: Growth Plan for the Greater Golden Horseshoe in May 2019, and further amended by Amendment 1 in August 2020.
- The Greenbelt Plan, 2017.
- The Oak Ridges Moraine Conservation Plan, 2017 (ORMCP).
- Provincial Policy Statement, 2020 (PPS).

The Planning Act requires the Region to complete a provincial plan conformity exercise to amend the ROP to ensure that it:

- Conforms with provincial plans or does not conflict with them.
- Has regard to matters of provincial interest.
- Is consistent with Provincial Policy Statements.

Envision Durham constitutes Durham's provincial plan conformity exercise and its five-year review of the ROP within this broader MCR process, satisfying these legislative requirements.

How to get involved

Public input is integral to the success of Envision Durham – we want to hear from you! Please use this opportunity to have your say about our future – tell us if we're headed in the right direction on the key Proposed Policy Directions described throughout this document.

Join the conversation by visiting <u>durham.ca/EnvisionDurhamDirections</u> to submit your comments directly online.

To receive timely notifications on the Envision Durham process, please visit <u>durham.ca/EnvisionDurham</u> to subscribe for project updates

Table of Contents

Why review the Official Plan? 1 Executive summary 8 Introduction 10 Background 10 Stage 1 – Discover. 10 Stage 2 – Discuss 10 Outreach and Engagement: 11 Stage 3 – Direct. 11 Policy Review Approach 13 Format of Report. 14 Proposed Policy Directions 15 Prosperous Economy 15 Goals for a Prosperous Economy 16 Economic Development Policies 16 Broadband Infrastructure 17 Pickering Federal Airport Lands 18 Healthy Communities 20 Goals for Healthy Communities 20 Goals for Healthy Communities 21 Sustainability 21 Greenhouse Gas Reduction 22 Climate Resilient Development 25 Air Quality 27 Tree Canopy 28 Complete Communities 29 Urban Agriculture 31 Public Realm and Urban Design 32 Downtowns <th>About Envision Durham</th> <th>1</th>	About Envision Durham	1
Introduction 10 Background 10 Stage 1 – Discover 10 Stage 2 – Discuss 10 Outreach and Engagement: 11 Stage 3 – Direct 11 Policy Review Approach 13 Format of Report 14 Proposed Policy Directions 15 Prosperous Economy 15 Goals for a Prosperous Economy 16 Economic Development Policies 16 Broadband Infrastructure 17 Pickering Federal Airport Lands 18 Healthy Communities 20 Goals for Healthy Communities 21 Sustainability 21 Greenhouse Gas Reduction 22 Climate Resilient Development 25 Air Quality 27 Tree Canopy 28 Complete Communities 29 Urban Agriculture 31 Public Realm and Urban Design 32 Downtowns 34 Community Hubs 36	Why review the Official Plan?	1
Background10Stage 1 - Discover.10Stage 2 - Discuss10Outreach and Engagement:11Stage 3 - Direct.11Policy Review Approach13Format of Report.14Proposed Policy Directions.15Prosperous Economy16Economic Development Policies16Broadband Infrastructure17Pickering Federal Airport Lands18Healthy Communities20Goals for Healthy Communities21Sustainability21Greenhouse Gas Reduction22Climate Resilient Development25Air Quality27Tree Canopy28Complete Communities29Urban Agriculture31Public Realm and Urban Design32Downtowns.34Community Hubs36	Executive summary	8
Stage 1 – Discover.10Stage 2 – Discuss.10Outreach and Engagement:11Stage 3 – Direct.11Policy Review Approach.13Format of Report.14Proposed Policy Directions.15Prosperous Economy.16Economic Development Policies16Broadband Infrastructure17Pickering Federal Airport Lands.18Healthy Communities20Goals for Healthy Communities21Sustainability21Greenhouse Gas Reduction22Climate Resilient Development25Air Quality.27Tree Canopy.28Complete Communities29Urban Agriculture.31Public Realm and Urban Design.32Downtowns.34Community Hubs.36	Introduction	
Stage 2 - Discuss.10Outreach and Engagement:11Stage 3 - Direct.11Policy Review Approach.13Format of Report.14Proposed Policy Directions.15Prosperous Economy.15Goals for a Prosperous Economy.16Economic Development Policies16Broadband Infrastructure.17Pickering Federal Airport Lands.18Healthy Communities20Goals for Healthy Communities.21Sustainability21Greenhouse Gas Reduction22Climate Resilient Development25Air Quality.27Tree Canopy.28Complete Communities29Urban Agriculture31Public Realm and Urban Design.32Downtowns.34Community Hubs.36	Background	10
Outreach and Engagement:11Stage 3 - Direct.11Policy Review Approach.13Format of Report.14Proposed Policy Directions.15Prosperous Economy.15Goals for a Prosperous Economy.16Economic Development Policies16Broadband Infrastructure.17Pickering Federal Airport Lands.18Healthy Communities20Goals for Healthy Communities.21Sustainability21Greenhouse Gas Reduction22Climate Resilient Development25Air Quality.27Tree Canopy.28Complete Communities29Urban Agriculture31Public Realm and Urban Design.32Downtowns.34Community Hubs.36	Stage 1 – Discover	10
Stage 3 - Direct. 11 Policy Review Approach 13 Format of Report. 14 Proposed Policy Directions. 15 Prosperous Economy. 15 Goals for a Prosperous Economy. 16 Economic Development Policies 16 Broadband Infrastructure. 17 Pickering Federal Airport Lands. 18 Healthy Communities 20 Goals for Healthy Communities. 21 Sustainability 21 Greenhouse Gas Reduction 22 Climate Resilient Development 25 Air Quality 27 Tree Canopy. 28 Complete Communities. 29 Urban Agriculture 31 Public Realm and Urban Design. 32 Downtowns. 34 Community Hubs 36	Stage 2 – Discuss	10
Policy Review Approach13Format of Report14Proposed Policy Directions15Prosperous Economy15Goals for a Prosperous Economy16Economic Development Policies16Broadband Infrastructure17Pickering Federal Airport Lands18Healthy Communities20Goals for Healthy Communities21Sustainability21Greenhouse Gas Reduction22Climate Resilient Development25Air Quality27Tree Canopy28Complete Communities29Urban Agriculture31Public Realm and Urban Design32Downtowns34Community Hubs36	Outreach and Engagement:	11
Format of Report14Proposed Policy Directions15Prosperous Economy15Goals for a Prosperous Economy16Economic Development Policies.16Broadband Infrastructure.17Pickering Federal Airport Lands.18Healthy Communities.20Goals for Healthy Communities.21Sustainability.21Greenhouse Gas Reduction.22Climate Resilient Development.25Air Quality.27Tree Canopy28Complete Communities.29Urban Agriculture.31Public Realm and Urban Design.32Downtowns34Community Hubs.36	Stage 3 – Direct	11
Proposed Policy Directions.15Prosperous Economy15Goals for a Prosperous Economy.16Economic Development Policies16Broadband Infrastructure17Pickering Federal Airport Lands18Healthy Communities20Goals for Healthy Communities21Sustainability21Greenhouse Gas Reduction22Climate Resilient Development25Air Quality27Tree Canopy28Complete Communities29Urban Agriculture31Public Realm and Urban Design32Downtowns34Community Hubs36	Policy Review Approach	
Prosperous Economy15Goals for a Prosperous Economy16Economic Development Policies16Broadband Infrastructure17Pickering Federal Airport Lands18Healthy Communities20Goals for Healthy Communities21Sustainability21Greenhouse Gas Reduction22Climate Resilient Development25Air Quality27Tree Canopy28Complete Communities29Urban Agriculture31Public Realm and Urban Design34Community Hubs36	Format of Report	14
Goals for a Prosperous Economy16Economic Development Policies16Broadband Infrastructure17Pickering Federal Airport Lands18Healthy Communities20Goals for Healthy Communities21Sustainability21Greenhouse Gas Reduction22Climate Resilient Development25Air Quality27Tree Canopy28Complete Communities29Urban Agriculture31Public Realm and Urban Design32Downtowns34Community Hubs36	Proposed Policy Directions	
Economic Development Policies16Broadband Infrastructure17Pickering Federal Airport Lands18Healthy Communities20Goals for Healthy Communities21Sustainability21Greenhouse Gas Reduction22Climate Resilient Development25Air Quality27Tree Canopy28Complete Communities29Urban Agriculture31Public Realm and Urban Design32Downtowns34Community Hubs36	Prosperous Economy	15
Broadband Infrastructure17Pickering Federal Airport Lands18Healthy Communities20Goals for Healthy Communities21Sustainability21Greenhouse Gas Reduction22Climate Resilient Development25Air Quality27Tree Canopy28Complete Communities29Urban Agriculture31Public Realm and Urban Design34Community Hubs36	Goals for a Prosperous Economy	16
Pickering Federal Airport Lands18Healthy Communities20Goals for Healthy Communities21Sustainability21Greenhouse Gas Reduction22Climate Resilient Development25Air Quality27Tree Canopy28Complete Communities29Urban Agriculture31Public Realm and Urban Design32Downtowns34Community Hubs36	Economic Development Policies	16
Healthy Communities20Goals for Healthy Communities21Sustainability21Greenhouse Gas Reduction22Climate Resilient Development25Air Quality27Tree Canopy28Complete Communities29Urban Agriculture31Public Realm and Urban Design32Downtowns34Community Hubs36	Broadband Infrastructure	
Goals for Healthy Communities21Sustainability21Greenhouse Gas Reduction22Climate Resilient Development25Air Quality27Tree Canopy28Complete Communities29Urban Agriculture31Public Realm and Urban Design32Downtowns34Community Hubs36	Pickering Federal Airport Lands	
Goals for Healthy Communities21Sustainability21Greenhouse Gas Reduction22Climate Resilient Development25Air Quality27Tree Canopy28Complete Communities29Urban Agriculture31Public Realm and Urban Design32Downtowns34Community Hubs36	Healthy Communities	20
Sustainability21Greenhouse Gas Reduction22Climate Resilient Development25Air Quality27Tree Canopy28Complete Communities29Urban Agriculture31Public Realm and Urban Design32Downtowns34Community Hubs36		
Climate Resilient Development25Air Quality27Tree Canopy28Complete Communities29Urban Agriculture31Public Realm and Urban Design32Downtowns34Community Hubs36		
Climate Resilient Development25Air Quality27Tree Canopy28Complete Communities29Urban Agriculture31Public Realm and Urban Design32Downtowns34Community Hubs36	Greenhouse Gas Reduction	22
Air Quality27Tree Canopy28Complete Communities29Urban Agriculture31Public Realm and Urban Design32Downtowns34Community Hubs36		
Complete Communities		
Urban Agriculture	Tree Canopy	
Urban Agriculture	Complete Communities	
Public Realm and Urban Design		
Downtowns	-	
Community Hubs	-	
Community Safety and Well-Being Planning38		

Report

Diverse Housing	
Supply of Land for Housing	40
Housing Mix:	40
Housing Options	41
Affordable Housing	43
Affordable Housing Definition:	43
Affordable Housing Targets:	44
Supporting Affordable Housing:	45
Inclusionary Zoning	47
Secondary Units	47
Microhomes	49
Shared Living	50
Adaptive Re-use	51
Condominium Conversion and Demolition Control	51
Short-term Rentals	53
Special Needs Housing	54
Supportive Infrastructure	56
Goals for Supportive Infrastructure	56
Green Infrastructure	57
Waste Management	58
Telecommunications Infrastructure	59
Energy	59
Vibrant Urban System	62
Regional Growth Management Study	64
Regional Population and Employment Forecasts	65
Goals for a Vibrant Urban System	66
Delineated Built-Up Areas and Designated Greenfield Areas	68
Identifying and Planning for Strategic Growth Areas	69
Centres:	70
Major Transit Station Areas:	72
Corridors:	73
Waterfront Places:	75
Supporting Strategic Growth Areas:	75

Living Areas	79
Central Pickering Development Plan Area	79
Updated Targets and Measuring Density	80
Planning for Employment	83
Employment Areas:	83
Employment Related Policies:	87
Certain Sensitive Land Uses in Employment Areas:	88
Land Use Compatibility:	
"Mixed Use Employment Areas":	89
Employment Area Conversion:	91
Brownfields and Site Contamination	92
Settlement Area Boundary Expansion	92
Secondary Plan Considerations	95
Thriving Rural System	97
Goals for a Thriving Rural System	99
Provincial Agricultural System	
Rural System	
Cemeteries	101
Minimum Distance Separation	102
Rural Settlements	
Edge Planning	
Specific Policy Areas	104
Cannabis Cultivation and Processing	105
Rural Lot Creation	107
Secondary Dwellings for Farm Help:	
On-Farm Diversified Uses:	
Parcels for Agricultural Uses:	
Abutting Surplus Farm Dwellings:	109
Non-Abutting Surplus Farm Dwellings:	110
Regional Nodes	111
Aggregate Resource Extraction Areas	111
Protected Greenlands System	114

Report

Goals for a Protected Greenlands System	116
Traditional Ecological Knowledge	
Natural Heritage System	
Open Space Linkages and Waterfront Links	
Key Natural Heritage and Key Hydrologic Features	
Vegetation Protection Zones	
Water Resources	
Identifying a Water Resources System:	
Watershed Planning:	
Lake Simcoe Protection Plan	
Source Protection	
Natural Hazards	
Shoreline Hazards:	
Wildland Fire	
Open Space Areas and Greenbelt Urban River Valleys	
Oak Ridges Moraine Areas	
Waterfront Areas	
Tourist Activity/Recreation Nodes	
Environmental Stewardship	
Ecosystem Compensation	
Invasive Species Management	
Excess Soil Management	
Septage	
Environmental Noise	
Environmental Assessments	
Connected Transportation System	
Goals for a Connected Transportation System	
Transit Oriented Development	
Transit Oriented Development in MTSAs:	147
Transit Oriented Development in SGAs:	147
Transit-Supportive Development:	148
Commuter Stations	
Active Transportation	

General Policies for Active Transportation:	152
Active Transportation within a Connected Transportation System:	153
Active Transportation within a Vibrant Urban System:	154
Active Transportation within Healthy Communities:	154
Active Transportation within Supportive Infrastructure:	154
Active Transportation within a Protected Greenlands System:	
Transportation Demand Management	155
Arterial Right-of-Way Protection	157
Multi-Modal Level of Service	159
Additional Provincial Conformity Considerations	160
Other Transportation-Related Policy Reviews	161
Freight and Goods Movement:	161
Environmental Assessments for Arterial Roads:	162
Emerging Technologies:	163
Supporting Sections	165
Introductory Components	165
Honouring and acknowledging Indigenous Populations within the region	165
Indigenous Territory Acknowledgement:	165
Mississaugas of Scugog Island First Nation:	
Supporting Implementation of the Plan	
Public Consultation and Engagement	167
Review and Monitoring	168
How to provide feedback	
Next steps	170
Appendix A: Glossary of Proposed New/Amended Terms	
Appendix B: Requests for Employment Area Conversion	178
Appendix C: Settlement Area Boundary Expansion – Evaluation Criteria	196
Appendix D: Requests for Boundary Expansion	204

Executive summary

The Region is entering a period of significant growth and change. By 2051, the Region is forecast to accommodate a population of 1.3 million residents, and 460,000 jobs. This represents nearly a doubling of the Region's 2020 population of approximately 705,000, and a more than doubling of the Region's approximately 210,000 jobs.

Envision Durham's Proposed Policy Directions present potential changes to land use planning policies intended to support this period of change with directions that respond to:

- heightening expectations to address climate change by embracing a lowcarbon pathway to reducing greenhouse gas emissions, particularly within the transportation and building sectors;
- growing demands to improve mobility options by emphasizing increased opportunities for active transportation and transit availability;
- focusing intensification within strategic growth areas, including along corridors and the areas surrounding existing and planned GO Stations;
- establishing a systems-based approach to promote the continued protection of the natural environment;
- planning approaches that further support the region's Agricultural System, agrifood network, and an increasingly diversifying agricultural sector; and
- facilitating the development of highquality job opportunities by supporting collaboration with educational institutions, the business community,

service providers, and governments at all levels.

The Proposed Policy Directions are not intended to be exhaustive, but introduce over 250 directions where further input is being sought before draft policies are introduced within a proposed new Regional Official Plan (ROP).

This report is structured around the new ROP framework, endorsed by Regional Council in November 2020, that reflects seven balanced, aspirational, outcome-oriented Strategic Directions:

- Prosperous Economy;
- Healthy Communities;
- Supportive Infrastructure;
- Vibrant Urban System;
- Thriving Rural System;
- Protected Greenlands System; and
- Connected Transportation System.

Each Strategic Direction describes a series of policy topics, discusses comments where received and introduces proposed policy direction(s), where applicable.

To solicit feedback on the Proposed Policy Directions, an online survey was developed to help facilitate input. Each proposed policy direction has been highlighted by report section, with a corresponding "poll" survey at <u>durham.ca/EnvisionDurhamDirections</u>. Specific comments can also be provided directly into the survey for each proposed direction. Comments on these Proposed Policy Directions are requested by June 30, 2021.

Following this 120-day submission window, the proposed directions will be reviewed based on feedback received through the consultation process and will form the basis for a new forward-looking ROP that will guide growth and change in Durham in the years ahead – providing the blueprint for Durham to become known as the place to live, learn and thrive by 2051.

Introduction

The purpose of this report is to introduce proposed policy directions for public review and input. Informed by best practice reviews, research, public engagement and feedback received during Stages 1 and 2 of the Envision Durham process, this report responds to submissions received through the Stage 2 Discussion Papers. It also outlines how to provide feedback on the proposed policy directions.

Input received on these proposals will inform the development of draft policies for the new Regional Official Plan.

Background

Envision Durham was authorized by Regional Council to proceed in May 2018 (<u>Report</u> <u>#2018-COW-93</u>). The multi-year project has been taking place in four stages, as follows:

- Stage 1 Discover
- Stage 2 Discuss
- Stage 3 Direct
- Stage 4 Draft

Each stage provides an opportunity to share information, solicit input, and to re-engage the public and interested parties.

Stage 1 – Discover

In February 2019, the first stage ("Discover") commenced, with a public engagement program launched with an online project hub (<u>durham.ca/EnvisionDurham</u>). A public opinion survey (<u>Report #2019-P-4</u>) was released, posing a series of questions on a variety of planning and development topics across the region.

Stage 2 – Discuss

Over 2019, the second stage ("Discuss") was advanced. Six theme-based discussion papers were prepared and released, each of which provided background information and posed separate questions on specific topics:

- Agriculture and Rural System released March 5, 2019 (<u>Report #2019-P-12</u>)
- Climate Change and Sustainability released May 7, 2019 (<u>Report #2019-P-</u> <u>26</u>)
- Growth Management: The Urban System

 released June 4, 2019 (<u>Report #2019-P-31</u>)
- Environment and Greenlands System released September 3, 2019 (<u>Report</u> <u>#2019-P-39</u>)
- Transportation System released October 1, 2019 (<u>Report #2019-P-41</u>)
- Housing Policy Planning released December 3, 2019 (<u>Report #2019-P-47</u>)

These Discussion Papers included background information that informed the discussion and analysis within this report. Readers are encouraged to refer to respective Discussion Papers for additional information and policy context when reviewing the proposed policy directions.

Also, in 2019, professional consulting services were retained to assist with the Growth Management Study (GMS) component of Envision Durham.

Outreach and Engagement:

Participation opportunities have occurred across a variety of platforms, including popup information kiosks, in-person and virtual meetings and presentations (including to Regional Advisory Committees and the BILD Durham Chapter Liaison group), working group sessions, workbooks, email and social media campaigns and a public opinion survey. Feedback and research on a variety of topics helped inform the development of a new ROP framework and proposed policy directions.

In response to the COVID-19 State of Emergency initiated in March 2020, staff have continued to evaluate public and stakeholder feedback, while meeting remotely with the Area Municipal and Conservation Authority Working Groups, various proponents and the GMS consultants. Public comments and questions continue to be received, and project progress continues to be communicated online via the Envision Durham web page and through interested parties email list.

Stage 3 – Direct

Envision Durham is currently in Stage 3 ("Direct"). Over the course of 2020, the Growth Management Study has continued to progress.

In August, 2020 Amendment 1 to A Place to Grow: Growth Plan for the Greater Golden Horseshoe came into effect (<u>Report #2020-</u> <u>INFO-83</u>), allowing significant components of the GMS to continue, including:

- The comprehensive Land Needs
 Assessment supported by the required technical and feasibility studies; and
- The area municipal allocations of the new regional population employment forecasts, now with a 2051 time-horizon.

As of January 2021, a detailed examination of the intensification potential of Strategic Growth Areas is being examined, and employment conversion requests are being evaluated, informed by Council-endorsed criteria and a submission process (Report <u>#2020-P-11</u>). A total of 42 employment conversion requests were received by the September 23, 2020 submission deadline (Report <u># 2020-INFO-94</u>). Five additional conversion requests were received outside of the Region's 90-day submission window (also see the Employment Area Conversion section).

In November, 2020 Regional Council endorsed the framework for the new ROP that would include a streamlined structure and approach to support a new and compelling ROP (<u>Report #2020-P-24</u>).

In December, 2020 Proposed Policy Directions for Major Transit Station Areas (MTSAs) (<u>Report #2020-P-27</u>) was released for public review and comment.

The presentation of the Proposed Policy Directions within this report represents a significant milestone in Envision Durham. The Growth Management Study, including the Land Needs Assessment and the advancement of a Major Transit Station Area policies is proceeding concurrently and will

Report

be reported on separately as these components are completed.

As required by the Growth Plan, the timeframe for completing Envision Durham for submission to the Province remains July 1, 2022. Although continued changes to provincial policies and plans have impacted the ability of all Greater Golden Horseshoe (GGH) Regions to complete their MCRs by the prescribed conformity date, as well as disruptions caused by the COVID-19 pandemic, all necessary steps are being taken in an effort to meet this deadline. Ultimately, the goal of the Envision Durham exercise is to deliver a new forward-looking official plan that will guide growth and change in Durham in the years ahead – providing the blueprint for Durham to become known as the place to live, learn and thrive by 2051.

Policy Review Approach

Policy reviews and proposed directions generally fall within one of three categories:

- Matters of provincial conformity proposed policy changes required to satisfy legislative requirements based on new or updated provincial policies and plans (i.e. "Policy areas that **must** change").
- Housekeeping components of the current ROP that are still relevant, in principle, but may require an update, clarification, or streamlining and therefore may be carried-forward to a new ROP with refinements (i.e. "Policy areas that **should** change").
 - While the entirety of the ROP is under review, there are instances where there are generally sound policy directions that are aligned and consistent with best practices and are reflected across other regions in the GGH. Such policies are being reviewed as a matter of housekeeping but may not change substantially.
- New policies or approaches generally identified through research, within the Discussion Papers, and/or received through submissions from stakeholders (i.e. "Policy areas that could change").

Online Compendium of Submissions

These Proposed Policy Directions are intended to respond to submissions received through Stage 2. Discussion paper submissions and responses have been summarized in an online compendium. To view this compendium, please visit <u>durham.ca/EnvisionDurhamSubmissions</u>.

Report

Format of Report

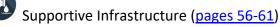
Based on a framework that has been endorsed by Regional Council, the new ROP will be structured around chapters that represent seven balanced, aspirational, outcome-oriented Strategic Directions, reflective of the region's diverse characteristics:



Prosperous Economy (pages 15-19)



Healthy Communities (pages 20-55)



Vibrant Urban System (<u>pages 62-96</u>)

Thriving Rural System (pages 97-113)

Protected Greenlands System (<u>pages</u> <u>114-141</u>)

Connected Transportation System (pages 142-164)

Each Strategic Direction will be supported by long-term goals that will guide a suite of planning objectives and policies.

The Proposed Policy Directions provide an indication of the framework for the new ROP. Each Strategic Direction describes a series of policy topics, discusses comments where received, and introduces proposed policy direction(s), where applicable. **The Proposed Policy Directions are not intended to be** exhaustive but introduce certain directions where further input is being sought before draft policies appear within a proposed new Regional Official Plan.

Proposed Policy Directions will be highlighted using shaded call-out boxes and are numbered to allow for cross-referencing.

Where commentary and resulting proposed policy direction(s) relates to a discussion question from Stage 2, the connection will be noted in text, identifying the applicable Discussion Paper.



Figure 1: Stage 2 theme-based Discussion Papers, released through 2019.

Where a proposed policy direction is tied to a potential Key Performance Indicator (KPI) in the new ROP, an "analytics" icon is illustrated.

The identification of relevant targets and measures intended to be monitored on a regular basis, based on data availability, will be developed internally by the Region or, to satisfy those mandated by the Province (also see the Review and Monitoring section).

Proposed Policy Directions

Prosperous Economy

Since the first ROP was approved in 1978, the Plan has contained regional goals and objectives for Economic Development. These goals and objectives have evolved over time with changes in broader economic trends, regional growth, as well as in response to changing local priorities and issues.

Many of the themes and policies currently found in Section 3 – Economic Development, such as striving to balance population and employment growth, diversifying the regional employment base, and working in partnership with area municipalities, industry, and educational institutions continue to resonate. However, it is important that these goals, objectives and policies remain current, compelling and actionable. The proposed updated objectives and policies were informed by the Durham Region Strategic Plan, the Region's Economic Development Strategy and Action Plan, the Broadband Strategy, and responds to updated provincial policies, including the PPS and Growth Plan.

While focused primarily on the structural components of the Urban System and on how to effectively manage future growth, the Urban System Discussion Paper broadly discussed regional employment and other economic development related topics. A review of Economic Development policies identified the need to strengthen through policy the interrelationship between key infrastructure and development, the importance of supporting and fostering innovation, and the value of developing targeted strategies and action plans, in furthering economic development initiatives in the region.

Global events, such as the COVID-19 pandemic, underscore the importance of planning and preparing for a resilient, prosperous economy at the regional scale. To date, the economic disruption of COVID-19 has been severe, while the longer-term sustained economic impact worldwide, and more specifically within Durham, is largely unknown.

The impacts of COVID-19, resulting primarily from travel restrictions and economic disruption, are anticipated to have a negative impact on near term labour force growth and keep near-term (i.e. 2020 and 2021) immigration levels across Canada, including in Durham, below recent historical averages. While the Region has limited control over its ability to influence these macro-economic and policy factors, the Region does have the ability to recognize emerging trends. As a result, staff will continue to monitor the impacts of COVID-19 on near-term and longterm population and employment growth across the GGH and Durham Region.

For additional commentary on the impacts of COVID-19, please refer to the Durham Growth Management Study consultant's Growth Opportunities and Challenges Report that accompanies these Proposed Policy Directions.

This chapter outlines the proposed policy directions intended to support a prosperous economy.

Report

Goals for a Prosperous Economy

1. Proposed Direction: Goals for a Prosperous Economy

The following Goal is proposed for the Prosperous Economy section of the ROP:

 Support the development of a strong, resilient and prosperous economy that maximizes opportunities for business and employment growth (jobs), innovation, and partnerships, to develop the region to its fullest economic potential.

Economic Development Policies

2. Proposed Direction: Economic Development Policies

The following policy directions are proposed for the Prosperous Economy section of the ROP:

- Recognize the importance of infrastructure to facilitate economic development, including a policy requiring that Strategic Growth Areas be appropriately serviced with Regional infrastructure to achieve their development and/or intensification potential.
- 2. Determine and implement an appropriate supply of Employment Areas with access to municipal water and sewage services be provided, with a requirement that the supply and development of such lands be regularly monitored.
- 3. Recognize the importance of knowledgebased industries and emerging leading-

edge technologies, including policies that support the expansion of related infrastructure.

- Support the ongoing growth of Durham's energy sector, including the continued safe operation of existing Nuclear Generating Stations, the potential future expansion of the Darlington Nuclear Generating Station, and the ongoing growth of related energy businesses and industries.
- 5. Support the Region's transition to a clean energy economy as articulated in the Durham Community Energy Plan.
- Promote collaboration between the energy sector and post-secondary institutions to attract clean energy industries including supply chain and research and development to Durham Region.
- 7. Support the establishment and expansion of innovation hubs within the region.
- 8. Support balanced population and employment growth and the diversification of the region's employment base, including a policy requirement to monitor on a regular basis the regional job to population ratio, the achievement of population and employment forecasts, and the growth, distribution and composition of the region's employment base.
- Identify Strategic Growth Areas as appropriate locations to focus highdensity mixed-use development, including major office and major institutional uses.

- 10. Support collaboration with educational institutions and the business community in programs that create and maintain a highly skilled regional labour force.
- Support the agricultural and agri-food sector, including the changing nature of agricultural operations and new opportunities such as agri-tourism, on farm diversified uses, and the diversification of agricultural operations.
- Recognize that it has been a long-12. standing Regional aspiration to balance population and employment growth to the extent possible, to lower the burden on the residential tax base, reduce pressure on the road system and above all, provide diverse employment opportunities for Regional residents close to home. Therefore, the Region's planning, economic development, and growth management programs and initiatives will be on the basis of achieving the Provincial Population and Employment Forecasts, while continuing to aspire to achieve a jobs to population ratio of 50 per cent (one job for every two residents) by seeking and supporting employment intensive developments as opportunities arise.
- 13. Support the expansion of GO Rail service to Bowmanville, the implementation of Rapid Transit, the expansion of the Goods Movement Network, the implementation of the Regional Cycling Plan, and effective use of special intermodal facilities such as the Oshawa Executive Airport and the Port of Oshawa in recognition of the correlation between transportation

networks/infrastructure and job creation/economic development.

 Require the preparation and/or regular updating of a Regional Economic Development Strategy and Action Plan, a Regional Marketing Plan, Agricultural Strategy and a Regional Tourism Development Strategy.

Broadband Infrastructure

In recognition of the growing shift of economic, social, educational and entertainment activities to online formats dependent on high-speed broadband infrastructure, the Region undertook the preparation of Broadband Strategy which was completed in 2019. The Strategy identified that part of the Region, especially the north, do not have adequate broadband service, and recognizes the importance of broadband infrastructure. The Strategy outlines a series of actions to promote the expansion of broadband networks, particularly to underserved areas. Action 2C directs the consideration of ROP policies that support broadband infrastructure as part of the MCR. The Durham Region Strategic Plan reinforces this action item by prioritizing the enhancement of communication networks to better connect people more effectively.

To inform the implementation of the Broadband Strategy and Strategic Plan, the Urban System Discussion Paper asked the following discussion question #17: "What type of Regional Official Plan policies should be provided to support the deployment of broadband infrastructure?". Responses expressed wide support for broadband policies that acknowledge the importance of

Report

broadband as essential infrastructure for economic development, and for policies that support its deployment within both urban and rural communities. There was general agreement that policies should encourage broadband infrastructure as part of new development/construction.

3. Proposed Direction: Broadband Infrastructure

- Recognize the importance and encourage the expansion of leading-edge technologies, including high-speed broadband infrastructure.
- 2. Require new development to be designed to enable the implementation of high-speed broadband, where feasible.
- 3. Support the establishment of a Regional Broadband Network and continue to engage our area municipal partners and service providers.
- Enable the Region to participate, financially or otherwise, in projects that may include those from Internet Services Providers or as may be identified through a potential Community Improvement Plan that would expand broadband infrastructure to underserved areas.
- Encourage the provincial and federal governments to continue to provide funding programs that support the expansion of high-speed broadband services to underserved areas and to provide access to their infrastructure to promote co-location opportunities.

Pickering Federal Airport Lands

In 1972, the federal government acquired land within the municipalities of Markham, Uxbridge and Pickering for the purpose of developing a new major international airport. Following this direction by the federal government, the Region has taken steps to prepare for an eventual airport. These steps include protecting the lands for a future airport in the ROP by designating a land use planning structure of compatible and complimentary uses surrounding and connecting the future airport site, and by planning and constructing infrastructure, including the oversizing of municipal services, to support a future airport.

In recent years, there have been several changes in the status of the federal airport lands. Concluding in 2017, the federal government transferred over 50 per cent of the original federal airport lands towards the creation of the Rouge National Urban Park. While the remaining 3,885 hectares continue to be held for an airport and related uses, a definitive decision has not yet been made by the federal government as to whether it will advance the development of an airport on the remaining lands.

Since the federal government acquired the lands, the prospect of an airport in Pickering has elicited both support and opposition by various stakeholders and interest groups. Although the Urban System Discussion Paper did not seek input on the development of an airport in Pickering, submissions were received that both sought continued protection and support of the development of an airport through ROP policy, as well as submissions that opposed the development

of an airport in favor of continued agricultural use of the lands.

Although the decision of whether to proceed with an airport remains outstanding and fully within the jurisdiction of the Federal Government, Regional Council continues to support the development of an airport and related aviation hub in Pickering. These lands provide an opportunity to create an innovative, sustainable hub that protects and integrates the approximately 3,885 hectares of green space and agricultural uses into its site design from the start. This position is reflected in the Durham Region Strategic Plan, recent Council resolutions, and through the reports and studies commissioned by the Region that demonstrate the need and economic benefit of an airport that incorporate the substantial agricultural land assets through innovative sustainability and environmental management approaches.

4. Proposed Direction: Pickering Federal Airport Lands

- Revise ROP mapping to reflect the current boundaries of the Pickering Federal Airport Lands.
- Support the development of an airport on the Federal Airport Lands in Pickering and encourage the federal government to make a timely decision to develop an airport on the Lands.
- 3. Support the development of an aviation based multimodal employment hub surrounding the airport, and that the necessary municipal services and supporting transportation and transit

infrastructure be provided by the responsible service providers.



The built environment has a direct effect on our health. The PPS broadly states that healthy, liveable and safe communities are generally sustained by:

- encouraging efficient development and land use patterns;
- accommodating a range and mix of housing options, including affordable and market-based choice;
- providing ample opportunities for employment, institutional uses, recreation, park and open space, and other uses to meet long-term needs;
- promoting the integration of land use planning, growth management, intensification, infrastructure planning and transit-supportive development;
- improving accessibility for persons with disabilities and older persons by addressing land use barriers which restrict their full participation in society;
- promoting development and land use patterns that protect the natural environment and conserve biodiversity; and
- preparing for the regional impacts of a changing climate.

Establishing and implementing policies that shape the development of healthy communities is one of the primary functions of an official plan. Policies that address quality of life, health, safety, convenience and well-being of present and future residents of the region are contained within the current ROP, most notably in the following sections:

- Section 2: Environment
- Section 4: Housing
- Section 5: Cultural, Health and Community Facilities, and Infrastructure

However, there is a continually growing imperative to address climate change and improved performance and resiliency of the built environment, while improving access and availability of jobs, services and infrastructure and the affordability of homes. It is therefore appropriate that greater policy guidance be given for healthy and safe communities under such themes as:

- Sustainability, including climate change adaptation/mitigation and climate resilient development;
- Complete communities, including accessible design within the public realm and a wide range of housing options; and
- Community health and services, including community hubs, age-friendly planning, community safety and well-being planning, and cultural, health and community facilities.

The Region is dedicated to making sure that everyone in Durham has the same opportunities to live, work, study and play in a community that welcomes and supports them. This commitment to diversity, equity and inclusion is also reflected in the Durham Region Strategic Plan's Goal (2.5) to building a healthy, inclusive, age-friendly community where everyone feels a sense of belonging. The Region recognizes that the demographic and socio-economic makeup of the Durham

is always evolving, and as a result strives to maintain a detailed understanding of these changes by preparing the Durham Profile following each five year Census period.

This chapter provides proposed policy directions intended to foster healthy communities.

Goals for Healthy Communities

5. Proposed Direction: Goals for Healthy Communities

The following overarching goals are intended to be broad, all-encompassing goals to foster Healthy Communities across the region:

- 1. Prepare built and natural environments to be low-carbon and climate-resilient.
- 2. Plan complete communities that improve the quality of life for residents.
- 3. Enhance community health, safety and well-being by planning for sufficient community services.

Sustainability

Policies in the PPS, Growth Plan, Greenbelt Plan, ORMCP and Lake Simcoe Protection Plan support the development of complete communities, a prosperous economy, a clean and healthy environment and social equity. Although there are existing policies in the ROP that reflect these broad directions, there is an opportunity to strengthen these policies, particularly under the theme of sustainability.

For example, Goal 1 of the Durham Region Strategic Plan is to protect the environment for the future by demonstrating leadership in sustainability and addressing climate change, including the following priorities:

- accelerate the adoption of green technologies and clean energy solutions through strategic partnerships and investment;
- increase diversion and resource recovery;
- protect, preserve and restore the natural environment, including greenspaces, waterways, parks, trails, and farmlands;
- demonstrate leadership in sustainability and addressing climate change; and
- expand sustainable and active transportation.

These priorities are supported by provincial direction requiring the Region to prepare for the impacts of a changing climate. To further emphasize the Region's commitment to accelerate the transition towards a low-carbon, climate-resilient community, Regional Council declared a <u>climate</u> <u>emergency</u> on January 29, 2020 that acknowledged the role of municipalities to respond through policies, programs, and capital investments to reduce greenhouse gas emissions in Durham. The following action items from the declaration are being considered through the development of the new ROP:

- reduce overall greenhouse gas emissions to prepare for the Region's future climate;
- review current corporate plans and identify how climate change considerations will be embedded across all elements of Regional business;

- recognize environmental sustainability and climate change as a priority in the Regional Strategic Plan and the Regional Official Plan; and
- work with senior levels of government to reduce emissions and build resiliency to climate impacts.

The new ROP will include policies that that protect the natural environment, establish and grow healthy communities, and support the development of a strong, diverse economy. Policy language will be either augmented or added throughout the Plan to:

- identify, protect and enhance a new regional Natural Heritage System and Water Resources System, including key natural heritage features and key hydrologic features and areas and their ecological functions;
- increase the rate of intensification to, at a minimum, achieve the requirements of the Growth Plan, and thereby reduce the potential need and rate of greenfield development;
- support the rural economy by protecting the agricultural land base and broadening agricultural land use permissions;
- optimize the use of existing infrastructure and coordinate new infrastructure development with planning for growth;
- promote and facilitate a range of housing types and tenures, including attainable and affordable housing;
- prioritize projects and initiatives that would improve accessibility and safety in our communities so that universal access

to community services for all ages and abilities is achieved;

- strive to conserve and promote significant cultural heritage resources and landscapes;
- balance jobs and population and encourage economic diversity;
- take action to improve air quality and employ climate change mitigation and adaptation measures;
- reduce reliance on the single occupant automobile as the preferred mode of travel while increasing access to more sustainable transportation modes; and
- take advantage of opportunities to improve climate resilience in the waste, water, and energy sectors for the benefit of the Region and its residents.

Greenhouse Gas Reduction

As a leader in climate change, Durham Region is committed to understanding and responding to the impacts of a changing climate. Regional Council established a Sustainability Office and the Durham Region Roundtable on Climate Change (DRRCC) in 2009 under the Office of the CAO, and since that time have released a series of key climate change initiatives:

- <u>Durham Community Climate Change</u> Local Action Plan;
- <u>Durham Community Climate Adaptation</u> <u>Plan</u> (awarded a Federation of Canadian Municipalities (FCM) Sustainable Communities Award in the Climate Change category for the Adaptation Plan);

- <u>Keeping Our Cool: Managing Urban Heat</u> <u>Islands in Durham Region</u>; and
- <u>Durham Community Energy Plan</u>.

Regional Council has endorsed a series of long-term greenhouse gas (GHG) reduction targets. First introduced in the Community Climate Change Local Action Plan in 2012, and then within the Durham Community Energy Plan in 2019, these targets were as follows:

- 5 per cent reduction of GHG emission by 2015;
- 20 per cent reduction by 2020; and
- 80 per cent reduction by 2050 over the 2007 baseline levels.

The current ROP supports incremental reduction of GHG emission and other air pollutants generated by the Region's own corporate activities and functions (policy 2.3.46). However, it does not include policies that reflect Council-endorsed GHG emission reduction targets, neither as an overall goal, nor as part of the consideration for future development applications as a climate change mitigation, adaptation, and resiliency measure.

The Climate Change and Sustainability Discussion Paper posed discussion question #3: "Should the additional GHG reduction policies that are encouraged in the Growth Plan and Greenbelt Plan be incorporated into the Regional Official Plan? How do you think this topic should be addressed?". Area municipalities and conservation authorities support policies that would address GHG reduction and further the goals and objectives outlined in the Durham Community Climate Local Action Plan and the Durham Community Climate Adaptation Plan, and the "Low Carbon Pathway" illustrated in the Durham Community Energy Plan. Submissions indicate a desire to adopt progressive GHG reduction policies that exceed the requirements of the provincial policies, while also supporting area municipal initiatives.

The Durham Region Sustainability Office provided feedback indicating the importance of including Durham's GHG emission reduction targets in the ROP to support Council direction and its commitment to achieving the Region's targets, with a mechanism to monitor progress regularly. Since the release of the Climate Change and Sustainability Discussion Paper, the federal government has introduced legislation (Bill C-12) that would require the setting of national targets for the reduction of GHG emissions to attain net-zero emissions in Canada by 2050.

Several responses expressed the desire to exceed provincial requirements, including the current requirements of the Ontario Building Code, and adopt best practices. Feedback also spoke to including GHG reduction initiatives within the ROP such as identifying climate change vulnerabilities through mapping of floods, vulnerable populations, and neighbourhood scale resiliency; developing a Regional budget for infrastructure planning and asset mapping; expanding transit and green energy infrastructure; and creating a formal monitoring/reporting program for GHG targets.

Other upper and single tier municipalities within Ontario incorporate GHG reduction

Report

targets at varying degrees within their official plans. For example, the Cities of Guelph and Kingston can be seen as best practices by adopting GHG emission reduction targets within their Official Plans. Kingston includes a detailed section on climate change that makes the connection between the climate adaptation and mitigation measures within its official plan as a means to achieve its Council-adopted GHG targets and includes considerations for GHG emission in the development review process. Toronto, York, and Peel Regions include GHG emission reduction as part of key themes, goals, and objectives within their official plans, with associated policies on energy, air quality, the environment, and healthy, sustainable communities. The York Region Official Plan includes policy language that implements and supports the York Region Sustainability Strategy.

Some of the area municipal official plans within Durham incorporate policies that support GHG emission reductions as part of their general sustainability and climate change policies. Some have incorporated these policy approaches into additional subject areas including water conservation, energy, building design, air quality, and urban agriculture. The City of Oshawa Official Plan includes policies to monitor GHG emissions of corporate facilities and activities.

- 6. Proposed Direction: Greenhouse Gas Reduction
- Encourage a culture of energy and water conservation for new and existing development and promote greenhouse gas (GHG) emission reduction from all

sources, in particular the transportation and building sectors, as a key objective.

- 2. Include Council-endorsed GHG emission reduction targets in the Official Plan so as to achieve net-zero as an aspirational objective.
- Support the development of green infrastructure including low impact development and stormwater management systems, planting of native tree species, green roofs and other sustainable design practices.
- 4. Encourage energy efficient construction and green building design, including net-zero and net-zero ready development.
- Support the implementation of a regionwide building retrofit program that provides support for home and building owners in making deep energy retrofits through access to finance, utility programs and contractors.
- 6. Encourage renewable, alternative and district energy systems (also see Energy Conservation section).
- Identify and address links between climate change, community planning and public health.
- Promote the uptake of electric, hybrid, or alternative fuel vehicles, through the provision of public charging infrastructure, the delivery of education and awareness initiatives and through leadership in adopting such vehicles in the Regions fleet where appropriate.
- Implement energy efficiency and distributed renewable energy systems in the design and construction of new

Regional facilities and through retrofits of existing facilities to demonstrate local market leadership.

- Encourage area municipalities to develop GHG reduction targets for their corporate operations that demonstrate municipal sector leadership in the community-wide effort to reach net-zero emissions by 2050 and implement corporate GHG reduction programs.
- 11. Encourage area municipalities to develop and implement community-wide GHG reduction programs in collaboration with the Region, energy utilities and other key stakeholders.
- Encourage collaboration between the Region, area municipalities, waste collection providers and waste producers to:
- achieve consistent delivery of waste management services across the region;
- require that all new residential developments, higher density residential buildings and mixed-use buildings incorporate multi-stream waste collection and diversion capabilities; and
- support the migration of existing higher density residential and mixed-use buildings to multi-stream waste collection and diversion.
- Encourage area municipalities to provide policies, programs and standards to support achievement of these targets and monitor progress.

Climate Resilient Development

Regional Council has made a commitment to adapting to and mitigating the impacts of a changing climate by building resilient, healthy, and sustainable communities. This commitment is demonstrated through Council's adoption of GHG emission reduction targets which serve as a key indicator of climate action. One key anchor of this commitment includes the Durham Community Energy Plan. It outlines a "Low Carbon Pathway" which includes specific action items to achieve the Region's GHG targets. These action items include various land use considerations, including green building and design, net-zero development, and retrofit programming.

The current ROP generally supports an energy efficient living environment and promotes energy efficient buildings and infrastructure, including retrofits and energy efficient practices for existing and future developments, and orienting buildings to maximize solar exposure. It also supports the adoption of sustainable practices in area municipal official plans. However, these policies are relatively high level, and do not elaborate specifically on matters of green infrastructure, green building design, netzero or low carbon development, and retrofits of existing buildings.

Area municipalities, conservation authorities, and members of the public have responded to various discussion questions (#2, 5, 6, 8, and 9) from within the Climate Change and Sustainability Discussion Paper, and question #19 of the Environment and Greenlands Discussion Paper with strong support for

climate resilient development policies, specifically around three key areas:

- low carbon and net-zero development such as solar/cool roofs, alternative energy, and passive design;
- green infrastructure including stormwater management, low impact development, tree planting, green roofs, and other green design components within the urban realm; and
- retrofits of existing development.

Significant feedback indicates support of aligning policies with the Low Carbon Pathway outlined in the Durham Community Energy Plan, which highlights low carbon and net-zero development as a key action item. Submissions also demonstrate a desire to have a region-wide green development standard, and a green infrastructure asset management plan.

Additional feedback indicated support for policies that go beyond the requirements of the Ontario Building Code, to consider LEED standards, including factors such as building orientation, window location, increased insulation, and passive design¹. There is also support for green infrastructure such as tree planting, and low impact development.

Other upper and single tier municipalities, including York, Peel, and Guelph have woven climate resilient development into various sections of their plans, ranging from water conservation, energy, and urban design. The City of Kingston has incorporated policies within its development review and energy conservation sections. The City of Toronto has incorporated policies into its sections that speak to urban centres, mixed use areas, institutional areas, and the public.

Area municipal official plans support climate resilient development in various sections, including general directions, stormwater management, urban design sustainability and climate change, built form, parking (in relation to low impact and permeable parking lots), and energy.

7. Proposed Direction: Climate Resilient Development

- Establish a Climate Resilient Development subsection as a component of the Healthy Communities chapter that addresses key areas including:
- a) energy efficiency, including low carbon and net-zero/net-zero ready new development and retrofits of existing buildings and infrastructure;
- b) water conservation;
- natural environment based climate solutions, as proposed in the Protected Greenlands System chapter; and
- d) sustainable urban design, including the encouragement of green building design and materials, passive design

¹ Passive design refers to minimizing energy use, particularly from heating and cooling systems, by taking advantage of natural energy (i.e. passive solar gain) where possible. Examples include solar

orientation, air sealing, increased/enhanced insulation, strategic placement of windows and daylighting, as well as designing buildings to take advantage of natural ventilation, where possible.

(such as solar orientation) and green infrastructure.

- Incorporate objectives and policies that encourage and support climate resilient development, redevelopment and retrofits.
- Request that the Government of Ontario update the Ontario Building Code to require improvements to the standards of residential construction that would improve resilience to the effects of climate change and improved sustainability.
- Encourage area municipalities to establish guidelines, practices and incentive programs to improve the energy, water and stormwater management performance of new construction from the effects of climate change.
- Encourage measures to improve energy efficiency in new buildings, including building design that promotes low carbon and net-zero development.
- Promote building conservation and adaptive re-use, including the recycling of building materials.
- Encourage measures within new development which provide for water conservation and re-use.
- Promote and encourage energy and water conservation and efficiency strategies, including demand management, water recycling, green infrastructure and low impact development across all sectors.
- 9. Encourage area municipalities to include water conservation considerations in the development of local green development

practices and sustainability guidelines. These considerations may include establishing water conservation targets for new development.

- 10. Require the submission of supporting information that addresses green infrastructure, net-zero ready development and proposed building practices; and demonstrate how the proposed development would help support the Region's Climate Resilient Development and Sustainability objectives, as a requirement for a complete application.
- 11. Require area municipalities to include policies for developments subject to site plan control to include sustainable design elements including exterior sustainable design, landscaping, permeable paving materials, bicycle parking and street furniture as part of their official plan updates.

Air Quality

The PPS and Growth Plan requires that municipalities promote land use patterns that minimize impacts to air quality and support energy efficiency through:

- compact built form;
- active transportation and transit between residential and employment uses;
- focus travel intensive land uses close to existing/planned transit;
- focus freight intensive land uses to higher order transportation facilities;
- transit supportive development and intensification with a mix of uses;

- design that maximizes energy efficiency; and
- vegetation and green infrastructure.

Although no explicit questions on air quality were asked as part of the Climate Change and Sustainability Discussion Paper, submissions received identified "air quality" as an area that could use additional policy support.

Current ROP policies focus on creating healthy and sustainable communities by promoting alternative modes of transportation and protecting environmental features. However, there is an opportunity to strengthen the connection between policies in the ROP and how they would help improve air quality.

8. Proposed Direction: Air Quality

- Include policy language that explicitly references improved air quality as an objective for ROP by:
- a) promoting and facilitating alternative/active modes of transportation;
- b) improving the energy efficiency of buildings and modes of travel, including infrastructure that encourages the use of low-carbon vehicles;
- c) increasing the tree canopy;
- d) protecting and enhancing the natural environment; and
- e) promoting intensification and compact built form.
- 2. Require the submission of an Air Quality Study as part of complete application

requirement where air quality is a potential concern between facilities and sensitive land uses.

Tree Canopy

The PPS requires that municipalities prepare for and minimize the negative impacts to air quality and climate change and that planning authorities should maximize vegetation within settlement areas, where feasible.

The Growth Plan includes the requirement to mitigate and adapt to the impacts of a changing climate, improve resilience and reduce GHG emissions, and integrate green infrastructure and appropriate low impact development.

The current ROP does not include tree canopy targets, however, it does encourage area municipalities to develop Urban Tree Strategies (ROP policy 2.3.19 (g)), which may or may not include targets. Examples of this approach include Ajax's Urban Forestry Management Plan, Clarington's Urban Forest Strategy, and Whitby's Urban Forest Master Plan.

While some area municipalities may not have urban tree strategies, they do incorporate tree preservation and planting into urban design guidelines, and as part of development review and approvals processes. Area municipalities also promote various tree planting initiatives.

Discussion question #10 of the Climate Change and Sustainability Discussion Paper asked: "Should a tree canopy target be established? If so, should there be separate targets for urban versus rural areas?".

Although there was no consensus on whether the Region should adopt a tree canopy target, some suggested both urban and rural targets while others noted that it may be more practical to have a natural cover target for the rural area. Some suggested enabling policies to support area municipalities in their tree preservation and planting efforts. It was noted that if a tree canopy target is included, the establishment of a baseline of current tree canopy and forest inventory/management plan would be required. Others suggested that the Region coordinate an Urban Forest Strategy.

York Region developed a Forest Management Study (including tiered woodland canopy targets of 25 per cent by 2031, canopy cover of 35 per cent by 2031, and 40 per cent by 2051) that can serve as a reference.

9. Proposed Direction: Tree Canopy

- Recognize that increasing tree canopy cover has many public health, environmental, social and economic benefits including, but not limited to:
- a) reducing the urban heat island effect;
- b) creating and linking wildlife habitats; and
- c) improving air quality.
- Include policy language that commits the Region to establishing regional tree canopy target in urban and rural areas as part of a Regional Forest Management Plan or similar study.
- Continue to encourage area municipalities to develop Urban Tree Strategies that provide direction related to protection, stewardship, monitoring

and outreach that would preserve and enhance the urban tree canopy.

- Provide policies to ensure that tree preservation and/or planting is considered as part of area municipal tree by-laws and the development review and approvals process.
- Encourage area municipalities to participate in programs and initiatives that contribute to increasing regional tree canopy cover including:
- a) tree planting programs on private lands;
- b) land stewardship and restoration programs (e.g. land conservancies/trusts); and
- programs that would enhance tree cover on area municipal road allowances.
- Introduce tree planting on Regional road allowances and on Regionally owned properties where practical and appropriate.
- 7. Require that native tree species be used in new tree planting initiatives.

Complete Communities

The Durham Region Strategic Plan includes a Goal (2.1) to revitalize existing neighbourhoods and build complete communities that are walkable, wellconnected, and have a mix of attainable housing.

The current ROP identifies a broad goal of creating healthy and complete sustainable communities and has incorporated policy directions within various sections, including: Environment, Economic Development, Housing, Cultural, Health, and Community Facilities, Urban System, and Transportation System. However, there is an opportunity to strengthen the notion of "complete communities" as a theme that would permeate the new ROP.

The Urban System Discussion Paper solicited feedback through question #1: "Is the Urban System achieving the Regional Official Plan vision of creating distinct Urban Areas, balancing population and employment growth, and achieving healthy and complete communities?".

In addition, questions #2, 3, 5, 18, 19, and 20 all solicited feedback from area municipalities, agencies, and the public which denoted strong support for enhancing the Region's complete communities' policies. Feedback also indicated this goal has only been partially achieved through the current ROP.

In general, feedback encouraged the Region to better connect compact, complete communities and its relationship to climate mitigation and adaptation. It was also noted that there is a need to distinguish complete communities within the context of the northern, rural municipalities within Durham.

Other upper and single-tier municipalities within the GTHA approach complete communities at varying degrees. For example, the York and Peel Regional Official Plans dedicate entire chapters to the theme of complete communities, while weaving it into various other relevant sections of their plans, including: housing, sustainability, transit, and water and wastewater servicing, employment areas, and energy. The City of Toronto Official Plan incorporates the theme of complete communities within its vision and public realm policies.

10. Proposed Direction: Complete Communities

- Establish a Complete Communities subsection as a component of the Healthy Communities chapter that includes a revised definition of "complete communities", and include its various components, including but not limited to:
- a) a full range of attainable housing options;
- b) a variety of employment opportunities;
- c) institutional facilities and amenities, including places of worship, schools and hospitals;
- an appropriate supply of recreational facilities, places, and spaces;
- e) a readily available supply of healthy, local, and affordable food options;
- f) easily accessible community hubs;
- g) universally accessible and age-friendly communities for residents of all ages and abilities;
- a variety of transit supportive, mixeduse Strategic Growth Areas;
- an interconnected system of ecological, urban, and rural systems;
- an enhanced and protected natural environment;
- k) a view to climate adaptation and mitigation, where greenhouse gas emissions are reduced by:

- implementing a multi-modal transportation system that supports increased transit use and alternative, active modes of travel, thereby reducing vehicle emissions;
- ii. improving the climate resiliency of new and existing development;
- iii. improving the energy efficiency of buildings and modes of transportation;
- iv. implementing local distributed and renewable energy systems; and
- v. other sustainable development practices.
- An integrated approach to land use planning, growth management, transitsupportive development, intensification, infrastructure planning and the optimization of transit investments; and
- m) Establishing vibrant places and spaces, including a public realm characterized by compact built form.
- Require, within area municipal official plan updates and new secondary plans, policies relating to complete communities, that include:
- a) a range of housing options;
- b) community hubs within a reasonable walking distance, supporting community needs including retail, community services, facilities and health care;
- c) live-work opportunities through policies and zoning standards, including permissions for mixed uses;

- high quality urban design, with a public realm that incorporates universally accessible design;
- e) energy efficiency in new development;
- f) climate resilient development, including low carbon or net-zero designs, solar, green, and cool roofs, green infrastructure, low impact design and other similar measures; and
- an integrated and easily accessible open space network that includes a variety of recreational facilities, opportunities and public spaces.
- Rationalize the existing definition of "healthy and complete, sustainable communities" with the provincially defined term "complete communities" for consistency.
- 4. Embed policies for complete communities including: housing, transportation, urban system, public realm, employment, community hubs and climate resilient development sections of the new ROP.

Urban Agriculture

While the current ROP supports the notion of food security and an Urban System that provides convenient access to fresh locally grown produce, farmer's markets and community gardens, additional policies that encourage urban agriculture and enable provincial policies are necessary in the new ROP.

The Growth Plan directs municipalities to expand convenient access to urban agriculture, and to include urban agriculture in public open space systems. In addition, the Growth Plan requires that local food and food security must be included official plan policies for the reduction of greenhouse gases.

The Greenbelt Plan requires that municipalities support urban agriculture in settlement areas and as part of the agri-food network.

In addition, comments received in response to discussion question #4 on "How can the Region support urban agriculture through policy in the ROP?" noted the following:

- new policies should be added to support urban agriculture, but it should remain high level and allow for area municipal flexibility;
- definitions for "urban agriculture" and "agri-food system" should be added; and
- permissions for establishing urban agricultural uses within appropriate land use designations should be included.

Currently, Urban Agriculture is referenced in the Directions and Urban Systems sections of the current ROP, as matters of food security and locally grown food, but not in terms of urban agriculture in itself. It is appropriate that the Urban Agriculture policies be updated and broadened in recognition of its benefits, including how its helps mitigate climate change, economically supports the local agricultural community, and helps improve food security.

11. Proposed Direction: Urban Agriculture

1. Add a definition for "urban agriculture" as noted in the Glossary (see Appendix A).

 Require the inclusion of polices for urban agriculture and community gardens with consideration for scale and compatibility within area municipal official plan updates, or secondary plans as appropriate.

Public Realm and Urban Design

Regional Council, through its Age-Friendly Strategy and Action Plan for Durham (Age-Friendly Durham), has indicated its commitment to be a healthy community where all residents – regardless of age, ethnicity, race, gender, or ability – feel included, respected, and enjoy a high quality of life. This Strategy has implications on the design of public spaces and the application of universal design principles (also see Age-Friendly Planning section).

The current ROP acknowledges that good urban design is a key component of the public realm and is addressed in policies on the Regional Structure, the Urban System, Centres, Corridors, Waterfront Places, Living Areas, Employment Areas, and in Road Network Design. The ROP currently requires area municipalities to include detailed urban design policies in their official plans or secondary plans. There is an opportunity to incorporate additional public realm policies that include age-friendly urban design and sustainability as a component of healthy and complete communities.

The City of Oshawa provided comments on the Urban System Discussion Paper with strong support for policies addressing urban design and built form that contribute to a strong public realm. Additionally, area municipalities responded to discussion

question #3 on "How can Regional Official Plan Policies support the needs of an aging population?" with strong support for urban design policies that incorporate universal design principles within the built environment that support populations of all ages and abilities.

Other upper and single tier municipalities in Ontario incorporate public realm and urban design policies. The Official Plans for the Regions of York and Peel, and the Cities of Toronto and Kingston include general policies that signal the importance of good urban design as contributing to accessible, strong, and vibrant communities - including centres, corridors, employment areas, and residential areas. The Official Plans for York Region and the City of Kingston specifically tie good urban design to broader sustainability principles, by incorporating green infrastructure policies and other elements of the public realm that contribute to climate resiliency. All surveyed upper tier municipal official plans direct area municipalities to include more detailed urban design guidelines or require that good urban design principles be addressed through secondary planning.

12. Proposed Direction: Public Realm and Urban Design

 Establish a Public Realm and Urban Design subsection as a component of the Healthy Communities chapter with policies that support key areas through the review and approval of development applications, including:

- a high quality public realm where the character, and the built and natural heritage of existing areas is respected;
- support for a variety of placemaking opportunities, with active pedestrianoriented destinations;
- c) support for the use of sustainable landscaping and streetscape design approaches, including green infrastructure, while promoting energyefficient building design (also see Climate Resilient Development section); and
- support compatibility and integration of new buildings with the surrounding built form, incorporating transit oriented development, promoting accessible, age-friendly design, and ensuring a high quality of public spaces including parkland and urban squares.
- Continue to support current ROP policies
 2.3.5 (a, b, c and d) that promote the enhancement of visual amenities in the urban environment; encourage area municipalities to enact by-laws that relate to urban design and the public realm; identify, protect, and upgrade attractive gateways and access points to the Region; and encourage native trees as visual barriers along provincial highways.
- That where feasible, through the design, development and operation of new Regional facilities, that energy efficient building designs and approaches be implemented, such as water conservation and waste reduction techniques, sustainable landscape, sustainable streetscape and building development practices, parking for hybrid or electric

fleet vehicles, active transportation infrastructure, adaptive reuse where feasible, and partnerships to promote a vibrant public realm.

- 4. Cooperate with area municipalities in the establishment of an age-friendly community design guideline.
- Require area municipal official plans, secondary plans, and zoning by-laws to have regard for high quality and sustainable urban design, a vibrant public realm, parking management, street design and the public realm and urban design policies, particularly within downtown areas.
- Add definitions for "public realm" and "universal accessibility design principles" as noted in the Glossary (see Appendix A).

Downtowns

The current ROP includes policies related to downtowns as part of the Urban System's policy framework for "Centres". The Urban System describes a hierarchy of Centres within the Regional Structure, including Urban Growth Centres, Regional Centres, and Local Centres.

Not all Centres are similar. Some Centres, like Downtown Whitby or Downtown Port Perry are the historic cores of their community, characterized by an existing fine-grained pattern of streets and blocks, with buildings scaled to the pedestrian and oriented to face a traditional "main street". Other Centres, like Downtown Ajax or the Pickering City Centre are characterized by larger parcels of land, existing on-site surface parking areas with a larger format retail focus, with a variety of public, recreational and institutional uses. These Centres tend to be better suited to accommodate larger scale redevelopment or intensification opportunities. These downtowns are the heart of their communities.

Still other areas such as Taunton/Baldwin in Whitby and Highway 2/Trulls Road in Courtice are also identified as Regional Centres and accommodate retail and services in a plaza format, but would not constitute "downtowns", do not include extensive leisure or cultural activities, nor do they have extensive opportunities for social gathering.

Discussion question #18 within the Urban Systems Discussion Paper asked: "How can Regional Official Plan policies support the achievement of strong, vibrant, and healthy downtowns?". Area municipalities generally indicated a need for policy support around achieving strong, vibrant, and healthy downtowns that support a high quality and well-connected public realm as a paramount design objective. Additional feedback suggested a desire to integrate the natural environment into urban areas, including a suggestion to go beyond the minimum intensification targets to support further growth within downtowns.

There is an opportunity to better reflect the diverse character of Centres by incorporating policies that acknowledge the unique characteristics of existing downtowns. Responsiveness to local historic character is necessary in historic districts; whereas larger emerging downtowns may have more significant urban redevelopment opportunities, but the finer grained urban

fabric of local streets, blocks and street facing buildings is yet to materialize.

Area municipal official plans include policies for downtowns (separate from commercial or urban growth centres) to varying degrees, depending on their geography (i.e. northern vs. southern municipalities).

Other upper and single tier municipal official plans include policies on the characterization of downtowns that serve as best practice examples for the ROP to consider.

13. Proposed Direction: Downtowns

- Recognize downtowns as key destinations based on their historic/traditional function as centres for culture and commerce, their built form and their cultural/social importance.
- Include policies to strengthen and enhance the role of downtowns as walkable centres of tourism, recreation, higher density housing, employment, main street shopping and social gathering.
- Encourage the preservation and enhancement of the local, historical, and/or cultural heritage and character of Durham's downtowns.
- 4. Emphasize the importance of protecting the distinct character and heritage of downtowns during redevelopment/intensification through careful consideration for scale and massing, protection of important built elements and other heritage components, visual connections with historic neighbourhoods and the

preservation of cultural heritage of buildings and structures.

- Encourage economic development, tourism and shopping functions by promoting downtowns as key places to locate businesses, restaurants, cafés and other attractions that are well-served by transit, and accessible through a variety of modes of transportation.
- Include policies for downtowns so they may thrive as attractive locations for employment and residential growth, by:
- a) balancing intensification and redevelopment with sensitivity to local heritage and character;
- b) providing accessible and complete communities that meet the needs of local residents;
- c) incorporating a range of appropriate housing options;
- d) improving sustainability and climate resiliency;
- e) support active transportation; and
- f) supporting their function as focal points for culture, art, entertainment, and assembly.
- Encourage area municipalities to include policies that support downtowns, including policies that:
- a) strengthen their role and character within their respective municipalities;
- b) preserve and enhance historic and cultural resources and functions;
- c) provides for appropriate development that addresses the built, natural and

cultural heritage of the downtown within which it is situated;

- guides development, redevelopment and intensification while protecting and preserving heritage buildings, features and functions;
- e) support the restoration and where appropriate, the adaptive re-use of heritage buildings;
- f) provide an appropriate interface or transition between new developments and heritage buildings or heritage conservation districts as may be applicable; and
- g) provides for development that is compatible with existing communities.

Community Hubs

Community hubs are places where residents can access a range of services in one place. The Growth Plan recognizes the importance of co-locating services and facilities within community hubs and requires municipalities to concentrate public service facilities around existing facilities as a means to achieving complete communities.

Regional Council, through its Age-Friendly Strategy and Action Plan for Durham, has indicated its commitment to be a healthy community where all residents – regardless of age, ethnicity, race, gender, or ability – have access to community services, amenities, and health care.

The current ROP identifies the goal of creating healthy and complete communities, and locating cultural, health, and community services near Urban Areas and Hamlets to meet the needs of residents. There is an opportunity to incorporate language around community hubs and their role in facilitating complete and accessible communities.

Responses to the Urban Systems Discussion Paper commented on emerging trends and various ways to support the achievement of strong, vibrant, and healthy downtowns (i.e. discussion questions #18 and #20) and suggested the importance of strengthening connectivity between areas by co-locating public services.

Other upper and single-tier municipal official plans within the GTHA include policies on the co-location of services, amenities, and transit to meet the needs of residents. There is an opportunity for Durham to identify policies that support community hubs within the ROP.

14. Proposed Direction: Community Hubs

- 1. Incorporate objectives and directional policies for community hubs that:
- a) promote the co-location of new cultural, health, and community facilities and public services in community hubs;
- encourage the renovation and adaptation of existing community facilities, provide for co-location opportunities, and support the establishment of new community hubs within Strategic Growth Areas, Hamlets and other locations as appropriate;
- encourage the establishment and development of community hubs in transit-supportive locations where existing cultural and community

services and facilities exist, with preference given to Strategic Growth Areas as preferred locations;

- d) require area municipal official plans to include policies for community hubs;
- 2. Add a definition for "community hub" as noted in the Glossary (see Appendix A).

Age-Friendly Planning

In 2017, Regional Council endorsed the Age Friendly Durham Strategy and Action Plan. A primary component of the age-friendly vision for Durham is to ensure that all members of the community feel included, respected, and enjoy a high quality of life. Age-Friendly Durham places an emphasis on active, healthy aging where the needs of Durham residents are met across their lifespan. It includes action items in subject areas that include outdoor spaces and buildings, transportation, housing, and social participation.

Although the current ROP does not explicitly speak to the concept of age-friendly development, it does encourage assisted housing for families, seniors, and special needs groups.

The Growth Management discussion paper on the Urban System posed discussion question #3 on "How can Regional Official Plan Policies support the needs of an aging population?". Area municipalities responded to the discussion question with support for policies that would promote opportunities to support an aging population and would allow residents to age in place, primarily through policies on housing, urban design, and transportation. Other feedback from various stakeholders identified the need for development that supports an aging population, including multigenerational housing, garden suites and secondary units.

Other upper and single-tier municipalities refer to age-friendly development to various degrees. For example, Official Plans for York Region and the City of Toronto include agefriendly planning as basic policy directions as part of a framework for planning for an aging and diverse society that ensures accessibility for all ages and abilities. The City of Toronto Official Plan also incorporates these elements within its housing section. The Peel Region Official Plan, on the other hand, includes a full section on age-friendly planning that incorporates strong language for advancing accessible communities.

15. Proposed Direction: Age-Friendly Planning

- Establish an Age-Friendly subsection as a component of the proposed Healthy Communities section in the ROP that:
- a) recognizes and supports the needs of Durham's aging population and provides policies to improve opportunities for residents of all ages and abilities to age actively and in place;
- b) promotes the integration of agefriendly design considerations in the preparation of plans and policies, and in the design and construction of buildings and communities;
- c) encourages the use of universally accessible design in the built

environment that is flexible to people's various needs and abilities, and enhances the mobility and independence of all residents;

- requires the area municipalities to implement age friendly provisions within their respective official plans by including policies that provide a full range of housing options, and provides for universally accessible design as part of the development review and approval process; and
- e) cooperate with area municipalities and other stakeholders to identify and correct gaps in the built environment that would hamper access and mobility of vulnerable populations.
- Integrate language that supports agefriendly planning and the implementation of the Age-Friendly Durham Strategy and Action Plan within the various sections of the Healthy Communities and Vibrant Urban System chapters.
- Collaborate with area municipalities to consider developing age-friendly design guidelines.
- Include a policy in the Healthy Communities chapter that connects affordable housing options as a key component of age-friendly planning, by promoting a broad mix of housing types in proximity to community hubs and Strategic Growth Areas.
- Encourage area municipalities to develop policies and practices that would increase the supply of affordable and accessible housing types to support the needs of an aging population.

- 6. Include policies in the Connected Transportation System chapter so that transportation systems are designed to be inclusive of the needs of all ages and abilities, including accessible transit stations, terminals and stops; and that universal access to transit; is ensured through accessibility considerations that are addressed during the design stage.
- 7. Incorporate age-friendly planning and accessibility within active transportation policies that address: pedestrian access, safe pedestrian and cyclist connections, neighbourhood connectivity, prioritizes active transportation in the design of arterial rights-of-way, reduces barriers to active transportation, and prioritizes improvement to connections in areas of high need.
- Amend existing policy 4.3.6 such that the Region would not only promote but also seek additional federal and/or provincial programs for the provision of assisted housing for families, seniors, and special needs groups.
- Add definitions for "active aging", "agefriendly planning" and "diverse populations" as noted in the Glossary (see Appendix A).

Community Safety and Well-Being Planning

Across the province, communities are required to develop Community Safety and Well-Being Plans (CSWP). The Police Services Act requires the plan be developed regionally in partnership with Durham Regional Police Service and in collaboration with area

municipalities, community partners and the public.

Community safety and well-being describes a condition where everyone feels safe, has a sense of belonging, where individuals and families can meet their needs for education, health care, food, housing, income, and social and cultural expression.

The Province requires the CSWP to include the following:

- local priority risk factors;
- identify programs and strategies to address those factors; and
- measurable outcomes to ensure that the strategies are effective.

CSWPs are intended to formalize the shared responsibility of safe and healthy communities beyond policing. CSWPs require an integrated approach to bring municipalities, Indigenous communities and partners together to bring the right services, to the right people, at the right time. The Region's CSWP will proactively develop and implement evidence-based strategies and programs to address local priorities, such as risk factors, vulnerable groups, etc. related to crime and complex social issues, on a sustainable basis.

Once completed, the CSWP will serve as the Region's first Human Services Plan, aligning Durham Region with other local Regional models of service delivery. It is appropriate that policies be included within the new ROP that are informed by, and will implement recommendations of, the forthcoming CSWP, where appropriate.

Diverse Housing

Housing is a basic human need. It is the foundation for healthy and complete communities. Over the last few decades affordability and housing choice have become growing concerns, and many residents are challenged with finding a suitable home in Durham that they can afford. Providing housing options that are appropriate for households of various socioeconomic conditions and for people at different stages in their life cycle and abilities is vital to community-building.

Over the last decade, home prices and rents, not just in Durham, but globally, have increased significantly. Increases in wages have not kept pace with increases in housing costs. Although Durham has traditionally been among the more affordable places to live in the Greater Toronto and Hamilton Area (GTHA), affordability and attainability are increasing concerns. Upward pressure on housing prices continue to pose a challenge for the Region in achieving its current ROP affordable housing target of 25 per cent.

A wider range in the forms of housing are being constructed in Durham, including more medium- and high-density forms of housing, such as townhouses and apartments. Secondary units (such as basement apartments) are also becoming more prominent. Smaller residential units are often less expensive, offsetting higher prices in other segments of the housing market.

The Region supports increasing the range and mix of housing opportunities, including affordable and special needs housing. At Home in Durham – the Durham Region

Housing Plan (2014-2024), the Durham Region Strategic Plan, Age-Friendly Durham, and Affordable Rental and Seniors' Housing Task Force recommendations (2017) all support the development of diverse housing options.

The ROP supports complete communities through policies that promote housing options to meet the needs of current and future residents. Housing policies should both recognize the importance of providing a full range of housing in terms of size, form, tenure and affordability, and set out a framework to achieve this objective. Using land use planning, development tools and funding, municipalities can target areas of the housing spectrum that are not adequately provided for by the market.

This section of the Healthy Communities chapter outlines proposed policy directions that support a diverse supply of housing. The proposed policy directions are intended to achieve the following primary objectives:

- support a range of housing options;
- encourage the production of new affordable housing; and
- preserve and prevent the loss of existing rental housing.

Supply of Land for Housing

In an effort to address housing affordability, in 2019 the provincial government amended the PPS (policy 1.4.1) to extend the duration of time for which the minimum supply of land must be available through a combination of residential intensification and land suitably designated for housing from 10 years to a 15 years' supply. Municipalities have the discretion to increase the minimum supply of residential land suitably zoned to facilitate residential intensification and redevelopment, and land in draft approved and registered plans from three years to five years.

Durham's supply of future residential units within draft approved plans and intensification sites currently exceeds the minimum three-year requirement and continues to be appropriate to maintain a base requirement for a three-year supply as part of the ROP.

The region is forecasted to grow from an estimated population of 704,140 people in 2020² to 1,300,000 in 2051.³ The Growth Management Study will establish how much residential land supply will be required to accommodate the Region's forecasted population growth to 2051.

Housing Mix:

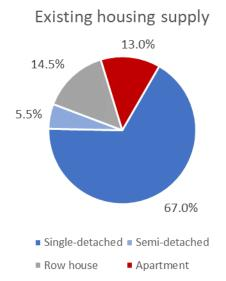
Some submissions to the Housing Policy Planning Discussion Paper encouraged the Region to ensure that there is a sufficient supply of low density housing and executive homes. Other responses indicated that there is a need for more affordable and special needs housing.

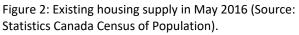
The existing housing supply in Durham is predominantly low density (roughly two-

³ Amendment 1 to A Place to Grow came into effect on August 28, 2020.

² Ibid.

thirds of households were single detached in the 2016 Census) and increasingly expensive. There is also sufficient capacity of vacant properties to support demand for larger, single-detached and estate homes. Research undertaken by the Region in 2018 indicates the potential for approximately 2,245 additional residential dwellings in the Rural Area, the majority of which would be outside of rural settlement areas. These additional dwellings translate to approximately 6,800 additional residents in the Rural Area. Conversely, the demand for affordable and special needs housing is often not met by the housing market and may require policy and/or regulatory tools, or incentives to be built.





Market demand is the total quantity demanded across all consumers in a market for all housing types. The Growth Management Study, in particular, the Land Needs Assessment will ultimately determine the supply and mix of housing that is appropriate to satisfy forecasted market demand for housing in Durham through 2051. The LNA is being developed under separate cover.

16. Proposed Direction: Supply of Land for Housing

- Provide a minimum 15 year supply of land through residential intensification and redevelopment and, if necessary, through urban boundary expansion so that sufficient lands will be designated and available for residential development in accordance with provincial policy.
- Clarify that the current requirement for a three year supply of residential units through lands suitably zoned to facilitate residential intensification and redevelopment, and land in draft approved and registered plans is a "minimum" as the Region targets a supply range of three to five years.

Housing Options

There is a need to accommodate an appropriate range and mix of housing, including affordable housing, seniors' housing, and secondary units. There are several policies which support a diverse mix of housing options throughout the PPS and Growth Plan. Recent changes to the PPS include a new definition for "housing options". Although the current ROP already includes goals and policies that support a range and mix of housing, it does not have a definition for housing options.

To help inform changes to the Region's housing policies, the Housing Policy Planning

Discussion Paper asked two questions to obtain input on "Where are the most appropriate locations to build mid-rise apartments in Durham?" (question #14) and "What ROP policies should be strengthened to support the development of diverse housing options including affordable housing?" (question #18).

Public submissions confirmed that ROP policies 4.3.9.b) and 8A.2.2 that direct higherdensity housing to Centres and Corridors are still appropriate. The Growth Management Study will assess appropriate locations for mid-rise residential development through the Intensification Strategy.

There was general support for policies to encourage a range of housing options, especially for housing needs that are not generally met by the housing market. Comments indicated that ROP policies should be strengthened to a full range and mix of housing, including affordable housing, to accommodate a range of incomes and household size, strategies to permit units in accessory buildings, opportunities for gentle density and missing middle housing.

There is a need to identify and support areas of the housing spectrum that are not adequately provided through the private market. For example, there is a need for affordable purpose-built rental and seniors' housing in Durham.

To identify gaps in the housing market, the Region will need to undertake a comprehensive assessment of housing through a review of the existing supply, identifying the needs of current and future residents, and targeting gaps where the demand for specific housing options such as affordable, rental and special needs housing are not being met. A Regional Housing Assessment report and policy guidance within the Regional Official Plan will enable area municipalities to implement inclusionary zoning policies through their own Official Plans and implemented through zoning bylaw amendments as opportunities arise.

Inclusionary zoning is a land-use planning tool that enables municipalities to require through the passage of a zoning by-law, affordable housing units be included in new residential developments.

Ontario Regulation 232/18 enables municipalities to implement inclusionary zoning. Prior to the passage of an inclusionary zoning by-law, an assessment report is required as part of the development of Official Plan policies. The assessment report must include an analysis of demographics, income, housing supply, and housing need and demand; current average market prices and rents; and analysis of the potential impacts of inclusionary zoning on the housing market.

On September 3, 2019, the Province of Ontario made changes to the legislation for inclusionary zoning through Bill 108 (More Homes, More Choice Act). The changes limit where municipalities can implement inclusionary zoning to protected major transit station areas (areas surrounding and including an existing or planned higher order transit station that have a detailed implementation framework in accordance with Section 16(15) and 16 (16) of the Planning Act) or areas where a development

permit system has been required by the Minister of Municipal Affairs and Housing.

17. Proposed Direction: Housing Options

- Add a definition, based on the PPS, for "housing options" as noted in the Glossary (see Appendix A).
- 2. Complete a Regional Housing Assessment Report and develop enabling policies that would allow the Region's area municipalities to undertake Inclusionary Zoning within their respective jurisdictions.
- 3. Strengthen policies to prevent the loss of rental housing.

Affordable Housing

Several discussion questions related to affordable housing were asked in the Housing Policy Planning Discussion Paper, and a total of 67 submission responses were received. Comments related to affordable housing included the following:

- the Region should maintain the ROP definition for affordable housing to be consistent with other municipalities in the GTHA and the PPS;
- affordable housing should be measured using median household income;
- regional policies that emphasize intensification, higher densities, secondary units and a broader mix and diversity of residential types would encourage the development of smaller units that could create opportunities for

affordable and more attainable home ownership; and

 area municipalities should be able to determine the appropriateness and implementation of targets at the local level that support the Region-wide affordable housing target.

First, there is a need to reexamine how we define affordable housing, including how we measure, monitor and report on such housing, and determine appropriate targets.

Second, there is a need to strengthen policy environment such that less expensive forms of housing are better enabled, while barriers to more affordable forms of housing are identified and removed.

Affordable Housing Definition:

Housing is generally described as "affordable" when households spend less than 30 per cent of income on housing. Both Statistics Canada's Census of Population and the Canada Mortgage and Housing Corporation's (CMHC) survey of core housing need report on the number of households spending 30 per cent or more of gross income on shelter costs. The PPS defines affordable housing the same way, but also includes market-based thresholds.

The PPS defines affordable housing as:

- a) in the case of ownership housing, the least expensive of:
 - housing for which the purchase price results in annual accommodation costs which do not exceed 30 per cent of gross annual household income for

low and moderate income households; or

- housing for which the purchase price is at least 10 per cent below the average purchase price of a resale unit in the regional market area;
- b) in the case of rental housing, the least expensive of:
 - a unit for which the rent does not exceed 30 per cent of gross annual household income for low and moderate income households; or
 - a unit for which the rent is at or below the average market rent of a unit in the regional market area.

The current ROP definition matches the PPS. Although some municipalities do not include market-based thresholds, they would only be considered if they were lower than the income-based thresholds. The PPS and current ROP definition therefore have a higher standard for affordable housing. It is worth mentioning that funding for affordable housing projects can target deeper levels of affordability like 80 per cent of average market rent.

Discussion questions #1 and #2 from the Housing Policy Planning Discussion Paper asked if the Region should maintain the ROP definition for affordable rental and ownership housing respectively. Public consultation confirmed that the ROP definition should be maintained to be consistent with the PPS and other GTHA municipalities.

Low and moderate income households are defined as those in the bottom 60th percentile. Some public responses suggested that the Region use median income (50th percentile) to calculate affordable housing. Using the median income would establish a lower threshold for determining "affordable" housing. It should be noted that most municipalities monitor affordable housing using the 60th percentile, while others including York Region also report on affordable housing using median household income.

18. Proposed Direction: Affordable Housing Definition

- The current ROP definition for affordable housing is consistent with the PPS and should be maintained.
- The Region should consider monitoring affordable housing using the 50th percentile in addition to using the 60th percentile.

Affordable Housing Targets:

The Housing Planning Policy Discussion Paper posed question #4: "Should the Region consider increasing or decreasing its affordable housing targets?". Responses generally agreed that targeting 25 per cent of all new housing as affordable is still appropriate. Moreover, many municipalities in Durham have their own targets for affordable housing that are based on local needs.

Many responses to question #4 stated that it was not a fair comparison to use a regional market area to measure affordability within each of the area municipalities. It is more difficult for municipalities in the south and

west of the region to achieve the same standard for affordability. However, the PPS defines the regional market area as typically being represented by the upper-tier municipality (i.e. Durham Region). In some cases, a regional market area can be larger, but the PPS does not contemplate using a smaller area.

To assist with the application of provincial policy, it is suggested that the ROP target of 25 per cent affordable housing be applied to the region as a whole. Applying this target to the region as a whole is a similar approach to other upper-tier municipalities such as York Region, which targets a minimum of 25 per cent of new housing units to be affordable "across the region". Area municipalities may consider the Regional target as a minimum or use a higher target where appropriate.

Within areas intended to accommodate intensification, certain municipalities including York and Clarington use a 35 per cent affordable housing target for their intensification areas. This approach is being suggested within Durham's Strategic Growth Areas to increase affordable housing opportunities in locations well-served by transit.

The Housing Policy Planning Discussion Paper posed question #5: "Should Durham consider higher affordable housing targets within specific locations, such as within Strategic Growth Areas that are near key transit corridors?". Responses were generally supportive of higher affordable housing targets in these areas. Official Plans for Clarington and York Region have higher targets for affordable housing in certain locations.

19. Proposed Direction: Affordable Housing Targets

- 1. Maintain a minimum affordable housing target of 25 per cent which would apply to the region as a whole.
- 2. Establish a new affordable housing target for at least 35 per cent of new housing within Strategic Growth Areas.

Supporting Affordable Housing:

The ROP should support complete communities with affordable housing choices. Affordable housing can take different forms from secondary units and to multi-residential apartments. Official Plan policies and local zoning by-laws can influence the supply of affordable housing by removing barriers⁴ to building less expensive housing.

The Housing Planning Policy Discussion Paper asked question #3: "Should the Region take a more active role to increase affordable home ownership options?". Responses generally agreed that the Region should continue to focus on affordable rental housing; however,

⁴ Barriers to affordable housing can include: a lack of housing options, by type, size and tenure; the planning approvals process, where zoning by-laws are not up to date or aligned with provincial regulations; a lack of

incentives for new construction or relief from planning fees; an absence of policies encouraging innovative housing forms and tenure, such microhomes and shared living arrangements, etc.

there is also support for increasing home ownership. Some have suggested that affordable ownership housing can be supported through policies that emphasize intensification, higher densities, smaller units and a broad mix of residential types.

Many responses also identified financial incentives to increase the supply of affordable housing. Currently, Durham Region provides the following tools which support the development of affordable housing:

- redevelopment credits under development charge by-laws;
- exemptions under the Development Charge Act, UOIT Act and Regional DC bylaws;
- 3. intensification servicing policy; and
- 4. Regional Revitalization Program (RRP).

Municipalities can also establish incentives through Community Improvement Plans (CIPs) under section 28 of the Planning Act. CIPs enable municipalities to provide grants, loans or other incentives for affordable housing projects, such as reductions or deferrals of application fees, and development charge deferrals or reductions. The Region is concurrently undertaking an investigation of a Regional CIP that could be used to support the delivery of affordable housing.



Figure 3: Ritson Residence, located in Oshawa, is an example of housing that received funding to build affordable rental units.

Not all incentives require direct public funding. Households in need of affordable housing often require less parking, which is expensive to construct and maintain. Although the regulation of residential parking standards is not within the Region's jurisdiction, the ROP could encourage area municipalities to consider reduced parking standards as one way to help offset some of the cost of developing affordable housing.

20. Proposed Direction: Supporting Affordable Housing

- Add a new policy to encourage less expensive housing including secondary units, microhomes, purpose-built rental housing and medium and high-density apartments in areas that are well served by local amenities including transit, schools and parks.
- Encourage reduced parking standards as a way to support the delivery of affordable housing, including purposebuilt rental housing.

Inclusionary Zoning

The Province recently amended the Planning Act to allow lower-tier municipalities to implement inclusionary zoning to create affordable housing. Although inclusionary zoning must be applied through area municipal zoning by-laws, there may be role for the Region to facilitate inclusionary zoning in Durham.

The inclusionary zoning regulation (O. Reg. 232/18) allows the use of inclusionary zoning within a protected Major Transit Station Area, Development Permit System (DPS) area, or as ordered by the Minister. The regulation prohibits the use of inclusionary zoning from developments which contain fewer than 10 residential units, although proposals from non-profit housing providers are exempt from this requirement. The regulation also includes minimum transition provisions for an Official Plan amendment and/or a Zoning by-law amendment made prior to the adoption of a municipal inclusionary zoning framework. The Planning Act allows municipalities to use inclusionary zoning to require up to 10 per cent of residential developments in protected MTSAs to be affordable.

To help inform changes to the Region's housing policies, the Housing Policy Planning Discussion Paper asked: "Should the ROP include policies on inclusionary zoning?" (question #8). Submissions generally supported ROP policies that encourage area municipalities to implement inclusionary zoning, as one tool to help increase affordable housing, and allow each area municipality to determine if inclusionary zoning is appropriate within their respective jurisdiction. Many respondents felt there could be a role for the Region to help facilitate and administer inclusionary zoning in Durham.

Provincial regulations prescribe how municipalities can implement inclusionary zoning and the first step is to complete an assessment report to understand local housing supply and demand, financial viability, as well as potential impacts which might arise from inclusionary zoning. Work on the Regional Housing Assessment Report was initiated in December 2020 and is expected to be completed in 2021. The assessment report will also serve as the basis for implementing inclusionary zoning within the Region's area municipalities (where permitted by provincial regulation).

21. Proposed Direction: Inclusionary Zoning

 As noted in Proposed Direction 17. (2.) above, complete a Regional Housing Assessment Report (currently underway) to address housing supply and demand as well as financial viability. Upon completion of the Regional Housing Assessment Report, establish inclusionary zoning policies in the Regional Official Plan to enable area municipalities to establish inclusionary zoning within their respective jurisdictions within Major Transit Station Areas.

Secondary Units

Significant updates to the Region's existing approach and policies related to "secondary units" are necessary to conform to the current provincial policy landscape. While

secondary units (referred to in provincial plans as "additional residential units") are encouraged within the current ROP as a means to increase affordable rental housing and residential intensification, regional initiatives and significant shifts in provincial direction highlight the importance of this form of housing and the need to bring ROP policies into conformity.

Both the At Home in Durham and the Affordable and Seniors' Housing Task Force recommendations support the creation and maintenance of rental housing, specifically acknowledging the need to encourage area municipalities to review and develop enabling policies for secondary units in existing housing and new housing developments. A key step towards achieving this objective is to update ROP policies in accordance with provincial plan directions and Planning Act regulations.

To help inform the Region's conformity exercise, the Housing Policy Planning Discussion Paper asked a discussion question (#7) to better understand "What other barriers should be removed to make it easier to build secondary units, such as basement apartments?". In addition to parking requirements, which were decidedly a local matter, other considerations highlighted servicing constraints (particularly within rural communities) and the potential impact of secondary unit regulations on temporary use housing, such as "garden suites".

Secondary units are an important tool in contributing to the supply of private sector affordable housing choices and are widely recognized as one of the most affordable forms of rental housing. This housing form contributes to affordability by optimizing the use of the existing housing stock and infrastructure, while also providing an income stream for homeowners, including younger and older homeowners, who may respectively have a greater need for income to help finance and/or remain in their homes.

22. Proposed Direction: Secondary Units

- 1. Introduce policies for secondary units that would:
- a) permit the authorization of secondary units in detached, semi-detached and townhouses, where feasible (local standard setting still applies);
- b) permit secondary units within buildings or structures ancillary to the primary dwelling. This direction applies even if the primary dwelling already contains a secondary unit; and
- c) encourage reduced parking requirements such as one parking space per secondary unit (including "tandem" parking), except where an area municipal by-law is passed to remove this requirement for one parking space (i.e. in areas well-served by transit, such as MTSAs, Regional Centres and Corridors).
- 2. Allow for secondary units subject to the availability of appropriate water and sewer servicing.
- Maintain permissions for "garden suites" as a housing option, provided they are authorized through a temporary use bylaw, and are identified as one of the potential forms of secondary units (i.e.

building or structure ancillary to a primary dwelling).

Microhomes

"Microhomes" or "tiny homes", are an emerging form of smaller, prefabricated dwellings that have risen in popularity due to their cost savings, that are quicker and cheaper to build and maintain than a typical house. Microhomes represent an alternative housing option and have the potential to assist with both affordable home ownership and rental housing supply.

The Region recently expedited innovative housing developments that feature modular homes (prefabricated units) and a "microhome pilot" for temporary supportive housing (<u>Report #2020-SS-9</u>), consistent with the goals of At Home in Durham and Council's commitment to increasing the supply of affordable housing.



Figure 4: An example of a 320 sq. ft. microhome pilot built in Oshawa by Durham Non-Profit Housing Corporation.

In light of this emerging housing solution, the Housing Planning Policy Discussion Paper posed question #13: "Should the Region encourage the development of tiny homes to enable more affordable housing options? If so, where?".

There was general support for tiny homes as a relatively low-cost housing solution, with an emphasis on the notion that these units are a potential option for housing that is: affordable; accessible; and can act as a temporary solution to assist with homelessness. While the potential benefits were recognized, from a policy perspective, it was acknowledged that barriers to building tiny/microhomes exist given there are currently no consistent practices, zoning bylaw provisions, or definition that contemplates size, mobility, etc.

Although there are no current barriers to constructing "microhomes" as a single detached dwelling type, to help reduce any perceived barriers, the following proposed policy directions focus on clarifying permissions that already exist to facilitate "microhomes" as a viable built form within the region.

23. Proposed Direction: Microhomes

- Add a definition for "microhomes" as noted in the Glossary (see Appendix A).
- Require that microhomes comply with the health and safety requirements of Ontario's Building Code, municipal zoning and other local by-laws.
- Clarify that a microhome may be an appropriate form for a temporary garden suite or secondary unit ancillary to the primary dwelling, where permitted.

Shared Living

Shared living is another potential solution to improving housing affordability. Innovative housing arrangements, including coownership and shared equity models, have the potential to create affordable ownership housing and can appeal to first-time homebuyers, seniors wanting to downsize and others. In addition, shared living arrangements provide for a range of health, economic and social benefits.

In recognition of the role that innovative living have on affordable housing, the Affordable and Seniors' Housing Task Force adopted recommendation 2-11 which "Supports the implementation of innovative forms of affordable rental and seniors' housing, including pocket housing, garden suites, secondary units, as well as innovative forms of tenure, including co-ownership and life-lease housing."

Planning policies and by-laws need to be crafted so they do not create unnecessary barriers to innovative housing arrangements such as shared living. As per Bill 69 (the Golden Girls Act, 2019), planning authorities cannot pass a by-law that has the effect of distinguishing between persons who are related and persons who are unrelated including, for greater certainty, unrelated seniors in respect to occupancy.

In light of this approach, the Housing Planning Policy Discussion Paper posed question #17: "Should the Region have a role in helping to facilitate shared living housing?". While there was general support for the notion of shared living, jurisdictional scans did not identify meaningful upper-tier tools that would help facilitate, or likewise, create barriers to, such arrangements. Current ROP policies do not preclude this form of housing arrangement.

Therefore, it is proposed that "innovative housing arrangements" be supported by a new definition for "housing options". The ROP would introduce policy to monitor new and innovative forms of affordable housing arrangements and encourage area municipalities to enable innovative housing arrangements through area municipal plans, policies and by-laws.

24. Proposed Direction: Shared Living

- Support the practice of shared living, including various iterations of innovative housing arrangements, by adopting a new definition for "housing options" consistent with the PPS (also see Housing Options section). This new definition should explicitly include a variety of housing arrangements and forms such as, but not limited to shared living, life lease housing, co-ownership housing, cooperative housing, community land trusts and land lease community homes.
- 2. Monitor and enable new and innovative affordable "housing options" which is inclusive of shared living arrangements, regardless of tenure.
- Encourage the development of new affordable rental and ownership housing options, including a variety of innovative housing arrangements.

Adaptive Re-use

Area municipalities are responsible for conserving, protecting and enhancing the built and cultural heritage resources of the municipality, but the Region has a role in supporting best practices including adaptive re-use.

A public submission received through the Housing Planning Policy Discussion Paper suggested that consideration be given to adaptive re-use of heritage properties, including residential as well as former commercial and industrial buildings, for the purposes of converting into multi-unit housing developments. The renovation of the Genosha Hotel in downtown Oshawa to mixed-use residential apartments above ground floor commercial uses was cited as a good example of adaptive re-use. This project was made possible in part by the Region's Revitalization Program (RRP).

There are existing provincial policies that support the notion of adaptive re-use, namely as a consideration before developing new public service facilities (PPS) and for building conservation as a means to promote integrated waste management (Growth Plan).

The Region already supports and participates through the RRP, financially and otherwise, in the intensification, redevelopment and revitalization of properties and entire areas, which does not preclude adaptive re-use of existing buildings.

In addition, the Region encourages the conservation, protection and/or enhancement of built and cultural heritage

resources, wherein adaptive re-use would be considered one of the methods for conserving and enhancing such resources.

Councils of the area municipalities have jurisdiction over how to utilize the Ontario Heritage Act to implement this policy direction. Nonetheless, there remains an opportunity for the Region to support adaptive re-use as a viable option to minimizing waste while strengthening built and cultural heritage.

25. Proposed Direction: Adaptive Re-use

- 1. Encourage built and cultural resource conservation through adaptive re-use.
- 2. Support the adaptive re-use of existing buildings.

Condominium Conversion and Demolition Control

Condominium ownership has become the dominant ownership model for higher density residential development. At the same time, the construction of new purpose-built rental housing has remained low. The existing rental housing stock is aging and in many cases is in need of repair. There is also increasing demand to convert existing rental buildings to condominium ownership, either as separate owner-occupied units or for purchase by investors as individually owned rental properties.

There is also increasing demand toward demolishing existing rental apartment buildings to permit higher density privatelyowned condominium buildings. Often, these

proposals are in areas that would support residential intensification.

When considering new development applications, in accordance with the PPS and Growth Plan, municipalities are required to support a range and mix of housing options. As a part of a balanced housing system, the region requires an appropriate balance between rental and private ownership to provide housing to residents of various socioeconomic needs.

Several Regional plans and strategies promote a range and mix of housing options. Affordable rental is identified as the second goal of At Home in Durham, and objective 4.1 of the Housing Plan is to preserve rental stock. Furthermore, Affordable Rental and Seniors' Housing Task Force recommendation 1.8 is to preserve purpose-built rental though demolition control.

Since the preservation of rental housing is a Regional priority, the Housing Policy Planning Discussion Paper asked three questions specifically related to condominium conversion and demolition (#9, 10 and 11):

- Should Durham continue to combine certain area municipalities as a part of its required three per cent vacancy rate for rental conversion?
- Should Durham consider reviewing its rental conversion policies to consider exceptions under certain circumstances?
- Should the ROP encourage municipalities to enact demolition control by-laws to preserve existing rental housing?

Responses to the Housing Policy Planning Discussion Paper generally support stronger policies to protect rental housing from condominium conversion. Some responses supported ROP policies to protect rental housing from demolition, although most believe that area municipalities should determine if and where such regulations should apply.

ROP policies currently protect rental supply by discouraging condominium conversions when vacancy rates are at or below three per cent. In recent years, the Region has received residential development requests for the following two scenarios:

- the conversion of existing rental properties to condominium tenure; and
- the construction of new condominium units at the expense of demolishing existing multi-unit rental housing.

In accordance with Section 99.1 (1) of the Ontario Municipal Act, 2001, where at least six dwelling units exist, area municipalities may prohibit and regulate the following:

- the demolition of residential rental properties; and
- the conversion of residential rental properties to a purpose other than the purpose of a residential rental property.

Many municipalities in Ontario have official plan policies that discourage conversion of residential rental units to condominium tenure and some single and lower-tier municipalities have demolition control bylaws. Although the current ROP contains policies that discourage condominium

conversions, opportunities exist to clarify and strengthen those policies to further protect rental housing.

26. Proposed Direction: Condominium Conversion and Demolition Control

- Amend ROP policy 4.3.4 for administrative simplicity to ungroup the area municipal rental vacancy thresholds, so that the vacancy rate must be three per cent or higher for one year in both the region as a whole and the respective area municipality, for a conversion from a rental property to a condominium to be permitted.
- Consider an exemption to current policy 4.3.4 provided that criteria are met to mitigate the loss of older rental housing stock, such as:
- a) demonstrating that there is a net benefit for housing in Durham that will advance the goals of the Region's 10year housing and homelessness plan (At Home in Durham);
- ensuring existing tenants will have the right of first refusal to purchase a replacement unit;
- requiring a suitable tenant relocation plan for any existing residents who may require relocation assistance; and
- a Regional Official Plan Amendment may be required if the rental vacancy rate is below three per cent.
- Add definitions for "rental housing", "rental property" and "condominium conversion" as noted in the Glossary (see Appendix A).

4. Consider policies that encourage area municipalities to protect rental housing from demolition.

Short-term Rentals

In the last decade short-term rentals have emerged as a significant challenge for many municipalities in the GTHA, Ontario and across the world. Although these types of accommodations can help tourism, they can also impact the supply of homes for people to live.

Short term rentals detract from a readily available supply of permanent housing units. It is important to preserve rental housing as a vital component of a healthy housing system in Durham.

Short-term rentals can provide some additional supply to the housing market for some residents that do not need a private kitchen and living space, but where these units replace existing homes and apartments, they can magnify affordability concerns.

The Housing Policy Planning Discussion Paper asked: "Should the ROP include policies regarding the regulation of short-term rental housing?" (question #12). Submissions received generally support ROP policies that encourage area municipalities to regulate short-term rentals, but there is still appears to be a desire to let each area municipality determine if and where such regulations are appropriate. Many respondents also believe that there is a role for the Region to monitor short-term rentals in Durham.

Single- and lower-tier municipalities can use regulation and licensing to help prevent the

loss of permanent rental housing from conversion to short-term rentals. Many municipalities including Toronto and Oshawa have implemented zoning by-laws that regulate short-term rentals as a way to mitigate the loss of housing. For example, some municipalities regulate short term rentals by allowing them only within an owner's principal residence, allowing hosts to rent suites or rooms but not an entire house or apartment.

Municipalities may choose to consider regulating short-term rentals where rental supply is low and demand for tourist accommodations are high. For example, in Durham's northern municipalities, there is also a need to enable tourism activities like fishing and hunting, where there are fewer tourist accommodation options. As a result, demand is created to existing rental units to tourists for a short-term stay. This scenario can put additional pressure on an already low supply of rental units for longer-term rentals.

To preserve existing rental housing the Region could encourage municipalities in Durham to regulate short-term rentals if there is significant risk to the local rental housing supply that would result in a decline in affordability.

The Region should monitor and identify trends associated with short-term rentals to help municipalities identify if there is a need to regulate them. Monitoring could include an annual survey of short-term rental units, monitoring academic research and following best practices from other communities.

27. Proposed Direction: Short-term Rentals

- Consider ROP policies that encourage area municipalities to enact zoning bylaws, regulate and license short-term rentals if and where they determine it to be appropriate.
- Support municipalities by undertaking an ongoing monitoring program to measure the number of short-term rentals by type (room or entire home) compared with the broader rental housing market.

Special Needs Housing

Provincial land use policies encourage housing options that accommodate all types of people and households throughout Ontario, including accessible housing options for seniors and other people with physical and mental health challenges. Accessible housing design entails eliminating mobility barriers like stairs and narrow doorways.

It is important to locate accessible and seniors' housing near services (institutional, community, commercial, etc.), amenities (parks, trails, etc.) and transit, typically found within designated intensification areas. ROP policies could be strengthened to protect and encourage accessible and seniors' housing within these areas as well.

28. Proposed Direction: Special Needs Housing

 Encourage and prioritize the development of accessible and supportive housing options for people with special needs in areas that have

access to community services, amenities and health care.

- Require that all major residential development applications within Strategic Growth Areas provide an Affordability and Accessibility Analysis within the Planning Justification Report. For the purposes of this policy, major residential development means the creation of 100 or more residential units, or, the construction of a residential building or buildings with a gross floor area of 10,000 square metres or more.
- Add a definition for "special needs housing" as noted in the Glossary (see Appendix A).



The planning, financing and provision of adequate municipal services⁵ is a principal role of the Region. Ensuring supportive municipal infrastructure is in place (or will be in place for future needs) and maintained on a regular basis is essential for a growing, economically competitive region.

The current ROP does an appropriate job of setting the context for policies that apply to addressing infrastructure needs, namely through:

- Section 5: Cultural, Health and Community Facilities, and Infrastructure; and
- Section 6: Finance.

In addition, specific policies throughout the current ROP are intended to ensure water and sewage services, both public and private, are available to support the health and sustainability of settlement areas. The key policies governing the provision of services within specific settlement area designations will largely be carried over, where appropriate, to the new ROP in accordance with the servicing hierarchy set out by the PPS. Under this hierarchy:

 municipal sewage services and municipal water services are the preferred form of servicing for settlement areas;

- where the above noted options are not available, planned or feasible, individual on-site sewage services and individual onsite water services may be used provided site conditions are suitable over the longterm;
- partial services shall only be permitted under certain circumstances, including where necessary to address failed individual on-site sewage and water services in an existing development, or within settlement areas to allow for infilling and minor rounding out of existing development provided site conditions are suitable over the longterm.

This chapter highlights proposed policy directions for supportive infrastructure.

Goals for Supportive Infrastructure

Envision Durham provides an opportunity to elevate the importance and emphasize the influence that supportive infrastructure has on region-building. As a result, "Supportive Infrastructure" is a strategic direction within the new ROP, where a new chapter is proposed to address the following themes:

• Financial management;

water distribution and treatment, and sewage collection and treatment.

in areas where full municipal sewage and water services are not available, planned or feasible, municipalities may allow the use of private communal sewage services and private communal water services;

⁵ Within the context of Supportive Infrastructure delivered by the Region, "municipal services" refers to growth-related infrastructure such as regional roads,

- Municipal servicing; and
- Energy and utilities.

29. Proposed Direction: Goals for Supportive Infrastructure

The following overarching goals are intended to reinforce the importance and provision of Supportive Infrastructure across the region:

- Maintain the long-term financial sustainability of the Region by managing its financial resources in a fiscally responsible and prudent manner.
- Provide the necessary Regional municipal services to meet current and projected needs for orderly growth in the region in an environmentally and financially sustainable manner.
- 3. Enable the efficient delivery, location and effective use of energy and utilities.

Recent provincial direction has emphasized the need for municipalities to undertake an integrated approach to land use planning, infrastructure investments, and environmental protection. While the Region has always taken a coordinated approach to asset management and to planning and financing infrastructure, there are several new Growth Plan conformity requirements, and emerging best practices pertaining to infrastructure that will be addressed within the new ROP, including:

 planning for infrastructure that is supported by infrastructure master plans and asset management plans to ensure infrastructure is financially viable over its full life cycle;

- considerations for low impact development and green infrastructure;
- encouraging the co-location of linear infrastructure; and
- requirements for assessing infrastructure vulnerability and identifying priority actions to increase infrastructure resilience and adapt to climate change.

In addition, the following proposed policy directions are intended supplement these anticipated changes and generally reinforce Supportive Infrastructure.

Green Infrastructure

Broad policy directions for climate resilient development are being proposed through the new Healthy Communities chapter. There remains an opportunity to promote the use of green infrastructure through the delivery of regional services.

Feedback from the Durham Sustainability Office, area municipalities and conservation authorities on the Climate Change and Sustainability and Environment and Greenlands Discussion Papers strongly recommended that policies be added into the ROP to support climate resilient development in order to adapt and mitigate to a changing climate, support the Region's commitment to reducing greenhouse gas emissions, and demonstrate leadership in climate mitigation. It was particularly emphasized that integrating green infrastructure and climate mitigation must be introduced at the start of the design process, and that begins with the community's underlying infrastructure.

30. Proposed Direction: Green Infrastructure

- 1. Establish policies which:
- a) encourage stormwater management practices through green infrastructure policies supporting low impact development (LID); and
- b) promote sustainable urban design within the public realm, incorporating principles of green infrastructure where feasible.
- 2. Require the submission of supporting information that demonstrates how the proposed development would help support the Region's Climate Resilient Development and Sustainability objectives, as a requirement for a complete application (also see Climate Resilient Development section).
- Add definitions for "green infrastructure" and "low impact development (LID) stormwater management practices" as noted in the Glossary (see Appendix A).

Waste Management

The ROP contains waste management policies that direct Regional Council to pursue measures related to the Rethink, Reduce, Reuse, Recycle and Recover waste principles and policies related to the development of landfills in the Region. The waste management section of the new ROP will incorporate changes to provincial policy. The Growth Plan directs municipalities to develop and implement official plan policies to support and plan comprehensively at the regional level for integrated waste management. These policies include enhancing waste reduction, organics management, reuse, recycling and recovery. The Growth Plan also directs municipalities to identify new opportunities for energy from waste.

The Region's current Long-Term Waste Management Plan 2021-2041 focuses on reducing waste generation and maximizing diversion of waste from disposal for the next 20 years. The ROP will help advance these goals by supporting waste diversion, reducing the quantity of waste to be managed and supporting sustainability to address climate change.

The current ROP definition of "landfill" closely aligns with the definition of "waste disposal site" found in the Environmental Protection Act and includes all manner of waste disposal sites, not only landfills. To increase clarity, rather than defining landfill sites, the new ROP should more broadly include a definition for "waste disposal site."

Additionally, further clarity is needed to determine which types of waste disposal sites require a regional official plan amendment (ROPA). Existing policy requires a ROPA for a landfill, but not for other types of waste disposal sites, such as waste transfer stations and recycling facilities.

It is proposed that where a waste disposal site triggers the requirement for an Environmental Assessment, the Region would require an official plan amendment to ensure that the requisite studies are completed and that adverse effects are avoided or mitigated.

31. Proposed Direction: Waste Management

- Support new opportunities for energy from waste, source reduction, reuse, diversion and energy from waste where appropriate, consistent with the Long-Term Waste Management Plan guiding principles.
- Recognize the Region's Long-Term Waste Management Plan and support for other Regional initiatives and coordination with area municipalities.
- Add a definition for "waste disposal site" as noted in the Glossary (see Appendix A).
- Require new waste disposal sites that trigger the requirement for an Environmental Assessment be considered through a Regional Official Plan Amendment.
- 5. Add a policy that requires studies to ensure the protection of human health and the environment, including studies that address impacts on air emissions, leachate, noise, odour, dust and recommendations that address such impacts as applicable prior to the approval of any new or expanded waste disposal site.

Telecommunications Infrastructure

In support of the proposed policy directions for Broadband infrastructure within the Prosperous Economy section, some responses to the Urban System Discussion Paper's discussion question #17: "What type of Regional Official Plan policies should be provided to support the deployment of broadband infrastructure?" also indicated a preference for more detailed policies related to co-location of

broadband/telecommunication infrastructure, the establishment of a "digonce" policy that would provide broadband conduit as part of road construction projects, and policies that allow regional funding for broadband projects through Community Improvement Plans.

32. Proposed Direction: Telecommunications Infrastructure

- Investigate the feasibility of a Dig Once policy, which would allow and/or require broadband infrastructure to be installed during road construction/reconstruction and other major development activities.
- 2. Encourage co-location on shared towers and structures, wherever possible.

Energy

Implementation of energy conservation and efficiency measures and the establishment of renewable and alternative energy systems across the region will help our communities mitigate, adapt and build resilience to the impacts of climate change.

While the current ROP supports renewable energy, a new emphasis on climate change and direction from the Durham Region Strategic Plan indicates a need for more comprehensive policies.

There is broad support for renewable and alternative energy systems across all provincial planning documents, including the specific identification of district energy. The area municipalities, to varying degrees, also support the development of alternative and renewable energy through their official plan policies.

The Climate Change and Sustainability Discussion Paper asked several questions pertaining to energy sources, production and distribution (questions #5 to #7). In summary, responses indicated:

- most municipalities support restrictions for large renewable energy facilities on prime agricultural lands, as well as within and/or in proximity to natural heritage systems, vegetation protection zones, and natural hazards;
- there is a desire for the Region to consult with area municipalities to develop renewable and alternative energy infrastructure;
- land use compatibility is paramount;
- district energy is an area that should be supported by the Region;
- opportunities should be sought for academic collaborations and support of new innovations, public/private partnerships and demonstration and pilot projects; and
- the Region should facilitate connections between area municipalities and energy providers.

33. Proposed Direction: Energy

 Recognize energy conservation and efficiency measures and renewable and alternative energy systems as critical to reducing greenhouse gas emissions and adapting and building resiliency to the impacts of climate change.

- Continue to promote efficient land use and development patterns that facilitate sustainable transportation, energy efficient design and low carbon district and renewable energy generation options.
- Encourage the development of Community Energy Plans as a part of the secondary planning process to help achieve reduced energy demand, support active transportation and transit and utilize renewable and alternative energy options.
- Add definitions, based on the PPS, for "alternative energy systems", "renewable energy systems" and "renewable energy source" as noted in the Glossary (see Appendix A).
- 5. Encourage and support prudent energy conservation and efficiency measures including:
- a) deep building retrofits (municipal and private) that reduce energy and GHG emissions by 40 per cent or greater;
- energy assessments for new development;
- municipal green development practices and related initiatives, including programs and incentives;
- d) green infrastructure and passive solar gains; and
- e) renewable natural gas production through Regional infrastructure.
- Permit and promote alternative energy systems and renewable energy systems (e.g. wind, solar, biogas, etc.) in accordance with provincial and federal requirements.

- Prohibit large-scale commercial renewable energy facilities in Prime Agricultural Areas and within natural hazards and key natural heritage features and areas and associated vegetation protection zones.
- Support innovative ways to develop renewable and alternative energy projects through mechanisms like publicprivate partnerships or demonstration and pilot projects.
- Provide direction to the area municipalities to regulate the design and scale of renewable energy systems through their official plans and zoning bylaws with consideration for land use compatibility, including impacts to the natural environment.
- 10. Encourage the development of district energy systems, especially those based on leveraging Regional infrastructure (e.g. sewer heat recovery) low carbon and renewable energy and provide direction to the area municipalities to promote and facilitate district energy through their official plans and zoning by-laws.
- Encourage new development and municipally owned facilities to connect to existing and planned district energy networks, whenever feasible.
- Complete a District Energy Feasibility Study, in consultation with the area municipalities that identifies locations with potential for district energy systems.



The current Urban System is comprised of lands within the Urban Area Boundary (Urban Areas) which are designated to accommodate the vast majority of the region's forecasted population and employment growth. The Urban System is intended to comprise distinct Urban Areas, functioning as healthy and complete communities, and guided by policies that aim to separate incompatible uses, provide for focal points, concentrations of urban activities, and essential connections.

The components that currently make up the Urban System are identified on Figure 5, including:

- Living Areas: areas used predominantly for housing purposes and population related employment. Living Areas include a diverse range of housing sizes, types and tenure, and also permit additional nonresidential uses where such uses are compatible with their surroundings.
- Employment Areas: lands set aside for businesses and industries that require separation from sensitive uses, such as residential uses. Employment Areas are characterized by their need to have access to highway, rail, and/or shipping facilities.
- Urban Growth Centres: focal points for intensive urban development and the main concentrations of institutional, public services, major office, commercial, recreational, residential, entertainment, and cultural land uses, and also serve as major employment centres (specifically

downtown Pickering and downtown Oshawa).

- Regional Centres: the main concentrations of urban activity, but at a smaller scale than Urban Growth Centres, providing a fully integrated array of institutional, commercial, major retail, residential, recreational, cultural, entertainment, and major office uses.
- Regional Corridors: lands along arterial roads that connect centres and form key connections and provide for the movement of people and goods between Centres. Regional Corridors support public transit through mixed use development at higher densities.
- Waterfront Places: focal points along the Lake Ontario waterfront that integrate a range of residential, commercial, and recreational uses with the surrounding Greenlands System.

These Urban System components appear in the schedules of the ROP using symbols and designations. To implement the policies of the updated Growth Plan, the designations of the Urban System will be refined and, in some cases, have their detailed boundaries delineated in the ROP.

This chapter provides an update on the Growth Management Study, as well as provides initial proposed policy directions related to a vibrant Urban System structure and policy framework, particularly on topics and responses to discussion questions from in the Urban System Discussion Paper. Further policy directions will be released as the various phases of the Growth Management Study are completed.

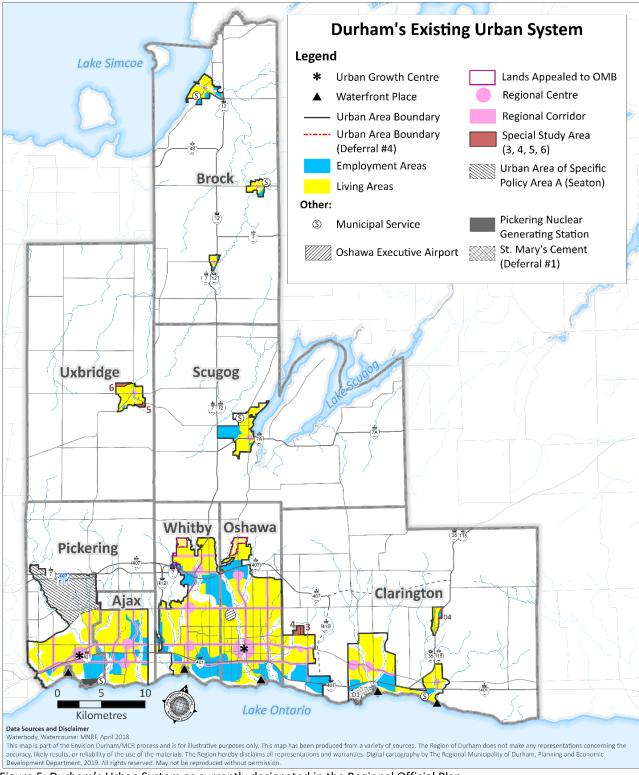


Figure 5: Durham's Urban System as currently designated in the Regional Official Plan.

Regional Growth Management Study

The Region is undertaking a Growth Management Study (GMS) as part of Envision Durham. The purpose of the GMS is to assess where and how future population and employment growth should be accommodated within the region and across Durham's eight area municipalities. To assist with the GMS, the Region retained the consulting services of Urban Strategies Inc. supported by Watson & Associates Economists Ltd.

The GMS is being undertaken in two phases. Phase One consists of the completion of a Land Needs Assessment (LNA) and related technical studies, which will evaluate the ability of the existing Urban System to accommodate forecasted growth. Phase Two will assess the most appropriate location for any necessary Settlement Area Boundary Expansions. Key outcomes of the GMS will include:

- allocating the Regional growth forecast across Durham's area municipalities to the year 2051;
- determining if the Region can achieve the various density and intensification targets contained in the Growth Plan;
- determining how much urban land is required for Community Areas and/or Employment Areas, and whether (and how much) Settlement Area Boundary Expansion is required to accommodate forecasted growth;
- determining whether certain
 Employment Areas should be redesignated for non-employment use;
- if additional urban land is required, determining the most appropriate location(s) for Settlement Area Boundary Expansion; and
- necessary updates to the Urban System and the related policy framework to plan for complete communities that accommodate growth in an efficient, managed, and sustainable fashion that also achieves conformity with provincial policy.

Phase 1: Growth Forecasting, Land Needs Assessment, Employment Area Conversions

Phase 2: Settlement Area Boundary Expansions Draft ROP:

Updated Urban System and Policy Framework

Figure 6: Growth Management Study components.

All components of Phase One of the GMS are currently underway, with a tentative completion date targeted for mid-2021. Further details can be found in the accompanying Durham Growth Management Study consultant's Growth Opportunities and Challenges Report, which serves as a starting point for undertaking the LNA and related technical studies by providing essential context, discussing impacts from broader demographic and economic trends, local growth and development trends, and other factors that affect growth. The Growth **Opportunities and Challenges Report includes** a number of recommendations based on factors that will affect growth which will carry forward into subsequent studies of the LNA and shape the overall outcome of the GMS.

34. Proposed Direction: Regional Growth Management Study

 Refer to the accompanying Durham Growth Management Study (GMS) consultant's Growth Opportunities and Challenges Report for further details on the GMS, including essential context and initial recommendations for undertaking the Land Needs Assessment and related technical studies.

Regional Population and Employment Forecasts

The Growth Plan requires upper-tier and single-tier municipalities to plan for and accommodate the population and

employment forecasts that the Province assigns them. At the onset of Envision Durham, the Growth Plan allocated to Durham a 2041 forecast of 1,190,000 people and 430,000 jobs. Recent amendments to the Growth Plan⁶ have extended the planning horizon to 2051 and increased total forecast for Durham to 1,300,000 people and 460,000 jobs. Included with the amendments is a new provision that allows upper-tier and singletier municipalities through their MCR process to establish higher forecasts than those provided in the Growth Plan if justified through appropriate technical analysis and studies.

Through the Durham Growth Management Study – Growth Opportunities and Challenges Report, the GMS consultant team assessed the 2051 Growth Plan forecast for Durham and determined that a significant increase in growth rates will be required to achieve the forecast (roughly double historic growth rates). The current 2051 Growth Plan forecast is therefore viewed as aspirational and a higher alternative local forecast is not necessary.

Along with the long-term forecast, the Growth Plan includes direction on where and how growth should occur. This includes policies that require the vast majority of growth to be directed to Settlement Areas that have a delineated built boundary, have existing or planned municipal water and wastewater systems, and that can support the achievement of complete communities. The Growth Plan also limits growth in rural

⁶Amendment 1 to A Place to Grow came into effect on August 28, 2020.

settlements, areas that do not have existing or planned municipal water and wastewater systems, and locations that are in the Greenbelt Plan area. More specifically, policy 2.2.8.3 (k) limits Settlement Area Boundary Expansion into the Greenbelt Plan Area to a five per cent increase in the geographic size of the current settlement area boundary, up to a maximum of 10 hectares, of which only 50 per cent of the lands can be used for residential development.

35. Proposed Direction: Regional Population and Employment Forecasts

- Implement the 2051 population and employment forecast contained in the Growth Plan, 2019 as the basis for the Growth Management Study and Land Needs Assessment. Based on work being undertaken through the Land Needs Assessment, higher long-term population and employment forecasts are not being recommended.
- Provide, through the Land Needs Assessment, a limited amount of growth to Rural Settlements, limited expansion of Settlement Areas located in the Greenbelt Plan Area, and limited growth in areas without municipal water and wastewater systems as required by the Growth Plan. Associated policies will be included in the new ROP.
- Extend the planning horizon for the ROP, including associated population and employment forecasts, area municipal allocations, and other related targets, to the year 2051. The regional and area municipal population and employment forecasts, households, and rural/urban split, will be provided in five year

increments as an appendix to the new ROP.

Goals for a Vibrant Urban System

The current ROP contains 19 goals for the Urban System and its components, covering a vast array of priorities and desired outcomes, such as balancing population and employment growth, evolving into healthy and complete sustainable communities, and directing growth to appropriate locations.

To evaluate the effectiveness and relevance of the existing Urban System goals, and to inform future updates, the Urban System Discussion Paper posed two questions (#1 and #2): "Is the Urban System achieving the Regional Official Plan vision of creating distinct Urban Areas, balancing population and employment growth, and achieving complete communities" and "Are there any additional goals for the Urban System that should be included in the Regional Official Plan?".

Responses indicated that the Urban System goals varied in their ability to create distinct Urban Areas, balance population and employment growth, and achieve complete communities. Responses also suggested the need to further elaborate and emphasize these concepts, including more detailed implementing policies.

With respect to additional goals that should be incorporated into the Urban System section of the ROP, one response indicated there should be fewer, yet broader Urban System goals, while others identified the following subject areas as important additions: addressing climate change,

providing a full range of housing mix, focusing development/intensification within Strategic Growth Areas, strengthening public realm/urban design policies, focusing on transit and transportation connections, and protecting and integrating the environment with the Urban System.

36. Proposed Direction: Goals for a Vibrant Urban System

That the existing goals for the Urban System and its various components be replaced with the following:

- Establish a vibrant Urban System that supports the development of compact, efficient, and complete communities characterized by a mix of uses, a full range of housing options, transit and active transportation linkages, and pedestrian-oriented built form that is accessible to those of all abilities and ages.
- Balance employment and population growth by ensuring an adequate supply of Employment Areas, by supporting emerging industries and trends in how and where people choose to work, and by encouraging the intensification of employment generating uses in all designations of the Urban System.
- 3. Value the diversity of areas and places that comprise the Urban System by protecting and integrating natural and cultural heritage resources, encouraging distinctive place-making through architecture and high-quality urban design, supporting historic downtowns and recognizing the distinct character of

Urban Areas in Durham's northern municipalities.

- 4. Advance the development of Strategic Growth Areas as focal points for intensification, economic activity, significant employment intensification and employment generating uses, culture, and entertainment, characterized by people-oriented urban built form and transit-oriented development.
- 5. Manage growth within the Urban System by promoting intensification and development that optimizes infrastructure and public service facilities, implementing practices that support sustainability, climate change mitigation and adaptation, while protecting the components of the Greenlands System.

Delineated Built-Up Areas and Designated Greenfield Areas

The Province established the Delineated Built Boundary in 2006. Lands included inside the Delineated Built Boundary were considered to be in some stage of urbanization and are referred to as Delineated Built-Up Areas. Lands outside the Delineated Built Boundary but inside the designated Urban Area boundary were identified as Designated Greenfield Areas.

Intensification is measured by the rate of residential unit construction occurring within Delineated Built-Up Areas. Any development taking place outside of the Delineated Built Boundary is considered Greenfield development.

The Growth Plan promotes growth through intensification throughout the entire Delineated Built-Up Area, as well as through focused intensification within Strategic Growth Areas. The Growth Plan sets out a region-wide intensification target requiring not less than 50 per cent of all new annual residential growth to occur within Delineated Built Up Areas, guided by the development of an intensification strategy.

Any additional Settlement Area Boundary Expansion would result in new Designated Greenfield Areas. The Growth Plan provides policy directions for development in Designated Greenfield Areas, which are required to:

- support the achievement of complete communities;
- support active transportation; and
- encourage the integration and sustained viability of transit services by achieving densities and urban forms that are transit supportive.

The Growth Plan sets a Designated Greenfield Areas density target of at least 50 people and jobs combined per hectare for Durham. For both the Designated Greenfield Areas density target and the intensification target referenced above, Regional Council may request an alternative target where it is demonstrated that the Growth Plan target(s) cannot be achieved.

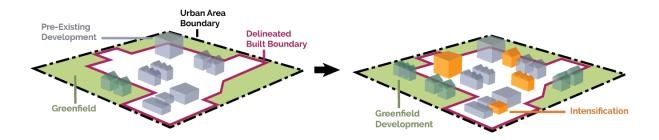


Figure 7: Illustration of Delineated Built Boundary and Designated Greenfield Areas.

Through the Urban System Discussion Paper, several submissions were received providing opinion on appropriate intensification and Designated Greenfield Areas density targets. In some cases, the submission asked the Region to request an alternative (lower) intensification target. In other submissions, comments indicated that the Region should support higher levels of intensification beyond the Growth Plan minimum, and also apply higher density targets for Designated Greenfield Areas.

As part of the GMS, technical studies are being undertaken to assess the intensification potential of the Region as well as evaluate trends and densities being achieved during development within Designated Greenfield Areas. These studies will inform appropriate targets for the ROP. Until such studies and the broader LNA is completed, it is premature to recommend or request an alternative target.

37. Proposed Direction: Delineated Built-Up Areas and Designated Greenfield Areas

- That the generalized Urban Area Boundary currently shown on the various schedules of the ROP be refined and more precisely delineated, based on approved area municipal official plans.
- Add a schedule to the ROP to more clearly illustrate all of the lands within the boundaries of Delineated Built-up Areas and Designated Greenfield Areas.
- Promote active transportation and transit supportive development within Designated Greenfield Areas.

- Encourage community uses and institutional uses to locate within proximity to existing and planned transit.
- 5. Set the minimum intensification target and the minimum density target for Designated Greenfield Areas contained in the Growth Plan through the pending completion of the Growth Management Study and related technical studies.
- Encourage developments to consider climate resilience and low impact design (also see Climate Resilient Development section).

Identifying and Planning for Strategic Growth Areas

The Growth Plan promotes an "intensification first" approach to land use planning and city building by placing an emphasis on optimizing the use of land and infrastructure. While the Growth Plan broadly supports intensification and the creation of compact and complete communities, it prioritizes Strategic Growth Areas (SGAs) as focused areas for mixed-use development at high densities. SGAs are considered key to achieving municipal intensification targets.

SGAs are generally described in the Growth Plan as nodes, corridors, and other areas to be the focus for accommodating intensification and higher-density mixed-uses in a compact built form. Areas designated as SGAs signify that they are appropriate locations for focused and dense urban development, supported by municipal infrastructure and transit service. To

effectively monitor growth and performance, the Growth Plan requires SGAs to be assigned a minimum density target and their detailed boundaries to be delineated in the ROP. SGAs may be identified by both the Province and the Region.

The current Urban System includes areas that meet the definition of an SGA and will therefore require delineation in the ROP. Further, additional policy directions to promote and support the appropriate form of development in these places are required. A review is currently underway of the Region's existing Urban System components to identify appropriate areas for designation as SGAs. Preliminary observations, outcomes, and proposed directions are discussed in the following sections related to Centres, MTSAs, Corridors, Waterfront Places and proposed directions for supporting SGAs.

Centres:

Durham's existing Urban System includes a hierarchy of Centres. Urban Growth Centres are the highest order Centre within the region. There are two Urban Growth Centres located within Durham, currently designated through use of a symbol in the ROP. The Growth Plan designates Durham's Urban Growth Centres as SGAs and prescribes a minimum density target of 200 people and jobs per hectare, which must be planned to be achieved by 2031.

Regional Centres are the next highest order Centre within the ROP, intended to be

planned and developed as the main concentrations of urban activities, but generally at a smaller scale than Urban Growth Centres. There are 16 Regional Centres⁷, including five northern Regional Centres, currently designated in the ROP using a symbol. Regional Centres are important areas within the Urban System framework, often strategically located along key transit and transportation routes. Some Regional Centres consist of larger parcels of land, include traditional shopping centres, and have the ability to accommodate significant redevelopment without the need for land assembly. Other Regional Centres include many of the region's historic downtowns, where redevelopment may typically consist of more modest intensification or infill projects on smaller parcels of land.

The ROP assigns a long term, minimum density target of 75 residential units per gross hectare with a floor space index of 2.5 for the southern Regional Centres, and a long-term minimum density target of 15 residential units per gross hectare for the Beaverton, Cannington, Sunderland, Uxbridge and Port Perry Regional Centres located in north Durham.

An assessment of the current state of Regional Centres, as reported in the Urban System Discussion Paper, indicates that most have experienced development which to date is far below their planned long-term density target. In addition, preliminary results from an analysis of intensification potential

⁷ This figure excludes the Pickering Urban Growth Centre, since the boundaries of the Urban Growth

Centre coincides with the boundaries of the Regional Centre.

from a supply side perspective when identifying the availability of underdeveloped lands, suggests certain Regional Centres may not have the ability to meet their long-term density target. Intensification in such Regional Centres may be constrained due to the presence of natural heritage features, the local context and character including historic downtowns and the presence of heritage properties, and the inclusion of extensive stable neighbourhoods which are not anticipated to experience a high rate of redevelopment.

The final category in the ROP hierarchy of Centres are Local Centres. ROP policy recognizes three different types of Local Centres of varying scale and function, including Urban Centres, Community Centres, and Neighbourhood Centres. Local Centres are not specifically designated in the ROP and are instead designated in area municipal official plans.

As part of the last round of Official Plan conformity review, area municipalities delineated the boundaries of Urban Growth Centres and Regional Centres in their Official Plans. These existing boundaries have been used by the Region for analysis purposes and will form the basis of delineated boundaries in the next ROP. As part of their response to this Directions Report, area municipalities may request minor modifications to the current Urban Growth Centre or Regional Centre boundaries by submitting mapping of the revised boundaries with a supporting rationale. Additionally, Regional staff may identify and recommend minor adjustments and in such cases with consult with area municipal staff.

38. Proposed Direction: Centres

- Designate and delineate Urban Growth Centres as Strategic Growth Areas and assign an associated minimum density target of 200 people and jobs per hectare to be planned to be achieved by 2031.
- 2. Review and refine existing Regional Centres against the density targets and planned function as described in ROP policy. Certain Regional Centres shown to be unlikely to achieve their long-term density target or planned function, due to their size and/or composition, will be subject to refinement in consultation with area municipal staff. Refinement may include removal of the Regional Centre designation or the refinement of their detailed boundaries to more appropriately reflect areas intended to achieve the policies and density target for Regional Centres.
- 3. Designate and delineate Regional Centres, once refined in consultation with area municipalities, in the ROP as Strategic Growth Areas and assign an associated minimum density target.
- 4. Designate and delineate Regional Centres in Beaverton, Cannington, Sunderland, Uxbridge and Port Perry as "Rural Regional Centres" in recognition of their unique and historic function as clusters for local businesses; shopping and tourist destinations; as concentrations of services and amenities within and serving a primarily rural setting; and, as key locations for accommodating growth in

north Durham at a scale that is appropriate for their context. To allow for ongoing monitoring and service delivery, it is proposed that the detailed boundaries of Rural Regional Centres be delineated in the ROP, however, are not proposed to be designated as Strategic Growth Areas as their growth potential is more limited.

5. That the delineated boundaries for Urban Growth Centres, Regional Centres and Rural Regional Centres be based on the current defined boundaries as contained in area municipal official plans. As part of their response to this Directions Report, area municipalities may request modified boundaries by submitting mapping of revised boundaries along with a detailed supporting rationale. Additionally, Regional staff may identify and recommend minor adjustments and, in such cases, will further consult with area municipal staff.

Major Transit Station Areas:

The concept of Major Transit Station Areas (MTSAs) has existed since the initial Growth Plan (2006) and is reflected in the current ROP in policies for Transportation Hubs and Commuter Stations. The updated Growth Plan elevated the significance of MTSAs by designating them as Strategic Growth Areas and specifying a minimum density target of 150 people and jobs per hectare for MTSAs located along Priority Transit Corridors.⁸ The Urban System Discussion Paper outlined a proposed approach for identifying and planning for the MTSAs located around the four existing and four future GO train stations in Pickering, Ajax, Whitby, Oshawa, and Clarington. Two discussion questions were included in the paper to provide an opportunity for the public and stakeholders to offer input on the proposed approach. The first related discussion question (#11) asked "Is the proposed approach for delineating and assigning density targets to existing and future Major Transit Station Areas appropriate?". Responses confirmed that the proposed approach to delineating and assigning density targets to MTSAs was sound and supported by the affected municipalities.

To solicit input on proposed boundaries for the eight MTSAs, the second related discussion question (#12) asked "Do you have any feedback or input on the proposed draft Major Station Area delineations?". Responses generally indicated agreement with the proposed delineations. In some cases, there were individual private requests to extend the boundary to include certain properties. There were also a few instances where further clarification was requested on how Employment Areas within MTSA boundaries would be treated, and how environmental features and systems would be considered during the planning of MTSAs.

In November 2019, recognizing the opportunity of achieving Transit Oriented Development within Major Transit Station Areas, Regional Council directed staff to

⁸ Within Durham Region, the only Priority Transit Corridor is the Lakeshore East GO Transit rail line, up

to its current termination point at the existing Oshawa GO Train Station.

accelerate the MTSA component of Envision Durham. A separate Proposed Policy Directions report, specific to the next steps for MTSAs, has been prepared and was released for review and response in December 2020.

39. Proposed Direction: Major Transit Station Areas

1. Refer to the <u>Major Transit Station</u> <u>Areas Proposed Policy Directions</u>, dated December 1, 2020, which includes a recommendation that the Major Transit Station Areas be designated in the ROP as Strategic Growth Areas, have their detailed boundaries delineated, and be assigned an associated minimum density target.

Corridors:

Regional Corridors were originally intended to form key connections between Centres and are considered the main arteries of the Region's urban structure. Regional Corridors are designated as an overlay in the ROP, with the underlying designation and policies remaining applicable. They are intended to be developed as higher density mixed-use areas that support higher order transit services and pedestrian-oriented development. The ROP also includes enabling policies for area municipal official plans to designate Local Corridors and includes high level policy directions and a minimum density target.

There are 13 Regional Corridors currently identified in the ROP. Where appropriate and implemented in area municipal official plans,

the long-term density target for Regional Corridors is at least 60 residential units per gross hectare with a floor space index of 2.5. Initial observations indicate that Regional Corridors are not equal, with varying degrees of connectivity, existing/planned transit service, and the ability and suitability to accommodate growth and intensification.

As part of the Urban System Discussion Paper, two discussion questions were posed seeking input on how to refine and evolve the Regional Corridor designation. The first related discussion question (#8) asked "should the Region delineate only those corridors with significant intensification potential that are also within the Higher Order Transit Network?". The second related discussion question (#9) asked "Should Regional Corridors that are intended to be priority areas for the highest level of transit service (Highway 2 and Simcoe Street) be delineated in the ROP and assigned an increased minimum density target?".

A wide range of responses to the discussion questions were received. Some comments indicated that the Region should continue to identify all existing Regional Corridors, because transit can always be added and improved. Other comments suggested that the Region should identify and focus on priority corridors that have higher order rapid transit and have the area municipalities designate the other corridors in the area municipal official plans. Further, other respondents indicated a preference for more conceptual and enabling regional policies and boundary delineations, perhaps even a textbased description of the Corridor, which provides flexibility for area municipalities to implement in more detail.

Specifically regarding the Highway 2 and Simcoe Street Corridor segments, there was more general agreement that these Regional Corridors should have some primacy in the ROP given their long term planned function as Bus Rapid Transit/Light Rail Transit routes, but there was a variety of comments on how the ROP should delineate and assign densities to these areas.

Although Regional staff and the GMS consultant team are still in the process of assessing Regional Corridors, based on their planned function, local character, and growth potential, the following preliminary directions are proposed for review and feedback.

40. Proposed Direction: Corridors

- 1. Designate the Highway 2 Regional Corridor from the Toronto/Durham border easterly to Highway 418 in Clarington, and the Simcoe Street **Regional Corridor from Gibb Street in** downtown Oshawa to Highway 407 as a "Rapid Transit Spine Intensification Corridor" signaling its status as a Strategic Growth Area with a long term planned function to develop at higher densities and with built form and a mix of uses that will support Light Rail Transit. Designating the Rapid Transit Spine Intensification Corridor includes consideration of an appropriate density target and delineation approach.
- That all other Regional Corridors be reviewed and subject to refinement. Through the review, the Regional Corridor overlay would be evaluated against the density target and policies

contained in the ROP. The intended outcome of the review would be to remove the Regional Corridor overlay from areas that do not have the ability to achieve the intended function as described in ROP policy and summarized by the following evaluation criteria:

- a) the connectivity provided by the Regional Corridor to Urban Growth Centres, Regional Centres, Major Transit Station Areas and significant Employment Areas;
- b) the alignment with existing or planned Higher Order Transit Services; and
- c) the potential to accommodate long term growth and intensification.
- As a subsequent step to the 3. refinement of Regional Corridors, that the Regional Corridor policies be revised to provide greater clarity on the geographic application of density targets adjacent to arterial roads and Rapid Transit Spines contained in the ROP. Such revisions would include designating the generalized boundaries of intensification areas along segments of Regional Corridors on an appropriate Schedule and specifying in policy the applicable density target for such intensification areas. This approach is intended to provide greater certainty and direction during the implementation, monitoring and review of development proposals within **Regional Corridors.**
- Require area municipalities to delineate the precise boundaries of designated intensification areas along Regional Corridors in their respective Official Plans.

Waterfront Places:

Waterfront Places are intended to be developed as unique focal points along the Lake Ontario Waterfront, with a mix of uses integrated with the current Greenlands System. There are five Waterfront Places currently designated in the ROP using a symbol. Current ROP policies recognize that each Waterfront Place has a unique context and provides flexibility for implementation by area municipalities. Currently, the ROP provides enabling policies including an overall, long-term density target of at least 60 residential units per gross hectare and a floor space index of 2.0 where determined appropriate in area municipal official plans.

Through the Urban System Discussion Paper, input was sought on the future treatment of Waterfront Places in the ROP, including the potential to designate these areas as SGAs. Discussion question #10 asked "should Waterfront Places be specifically designated in the Regional Official Plan?". Responses indicated a strong preference to retain local flexibility in the implementation and planning of Waterfront Places by area municipalities. Accordingly, most responses recommended that Waterfront Places continue to be designated in the ROP, with a slight majority preferring the continued use of a symbol with high-level enabling policies, as opposed to being specifically delineated as SGAs with prescriptive policy requirements. Some responses noted that the continued designation of Waterfront Places was necessary to identify where development and outdoor recreation opportunities should occur within an otherwise continuous system of shoreline and associated natural features.

41. Proposed Direction: Waterfront Places

- Continue to recognize Waterfront Places using a symbol with associated enabling policies, allowing for flexibility in implementation by area municipalities.
- 2. Waterfront Places are not proposed to be designated as Strategic Growth Areas.

Supporting Strategic Growth Areas:

The existing densities of Urban Growth Centres and Regional Centres as reported in the Urban System Discussion Paper indicated that further development and intensification, often at significant levels, is required to achieve Growth Plan and ROP targets. To inform potential ROP policies that would support development within these and other SGAs, a related discussion question was asked (#15): "Are additional strategies or solutions required to support development in Strategic Growth Areas?".

A theme observed in the responses to discussion question #15 was the need to plan for and provide adequate growth-related municipal services, such as roads, water and sewage infrastructure to support intensification, including pre-servicing. Other comments included continuing to offer financial incentives that support development in SGAs, establishing a Regional Community Improvement Plan, providing flexibility to area municipalities to make minor adjustments to the delineation of Strategic Growth Areas without the requirement for a Regional Official Plan Amendment, and stronger policies that require mixed-use development within SGAs. A comment was also received requesting an update on staff's response to the following direction from the May 9, 2019 Regional Committee of the Whole: "That as part of the Municipal Comprehensive Review with respect to Intensification, a detailed analysis be provided with respect to water and sewer servicing constraints in Downtowns, major transit station hubs and other key sites for intensification, and that this analysis be provided and reported in the first phase of the review".

The Region's GMS consultants are undertaking an intensification analysis as part of Phase One of the GMS. The analysis provides an inventory of intensification potential within Urban Growth Centres, Regional Centres, Regional Corridors, Major Transit Station Areas, and Waterfront Places. Area municipal staff have been asked to comment on various drafts of the intensification analysis so that knowledge and expertise of local conditions could be integrated into the analysis. The intensification analysis will be reviewed by the Region's Works and Finance Departments and Durham Region Transit to inform potential service upgrades to support the projected development in these areas. Further detailed analysis may be required at the time of the next Regional Development Charge Background Study.

42. Proposed Direction: Supporting Strategic Growth Areas

That new ROP policies specific to the planning and development of Strategic Growth Areas include the following:

- 1. Identify designated Strategic Growth Areas and their delineated boundaries within the ROP.
- 2. Prioritize the provision of municipal services and infrastructure, including water and wastewater services, to Strategic Growth Areas.
- 3. Identify Strategic Growth Areas as priority locations within the Region for the highest order of intensification, dense urban development and significant employment generating uses such as Major Office.
- Not allow low density residential uses or low-density land intensive employment uses, including but not limited to car washes, self-storage facilities and land extensive warehousing uses within Strategic Growth Areas.
- Minimize the use of surface parking and instead encourage underground and/or structured parking in order to maximize development potential and achieve applicable density target and Floor Space Index target.
- Clarifying that where the boundaries of a Centre, Corridor, Waterfront Place and/or MTSA coincide or overlap, the applicable higher density target requirement would apply.
- Requiring area municipalities to amend their official plans and zoning by-laws to delineate Strategic Growth Areas and update policies to ensure the minimum density targets contained in the ROP will be achieved.
- 8. Require area municipal official plans to include policies that identify permitted

uses and densities, and provide policy guidance for building heights, siting and design related elements.

- Require area municipalities to include appropriate policies to enable a transition in heights and densities between new development in Strategic Growth Areas and surrounding areas.
- 10. Allow area municipalities, in consultation with the Region, to make minor refinements to the delineated boundaries of any Strategic Growth Area without the need for a Regional Official Plan Amendment, except where such boundaries coincide with arterial roads, rail corridors, or clearly defined environmental features. Minor refinements may include the addition of additional parcels adjacent to a Strategic Growth Area Boundaries, or to account for a refinement to environmental features as a result of detailed study.
- 11. Add a definition for "Strategic Growth Areas" consistent with the Growth Plan, as noted in the Glossary (see Appendix A).
- 12. Requiring area municipalities to incorporate Official Plan policies/designations for Centres, Corridors, MTSAs and Waterfront Places such that community facilities and amenities, including but not limited to community uses and facilities, schools and parkland, are provided to the satisfaction of the school boards and applicable agencies to support the creation of complete communities.

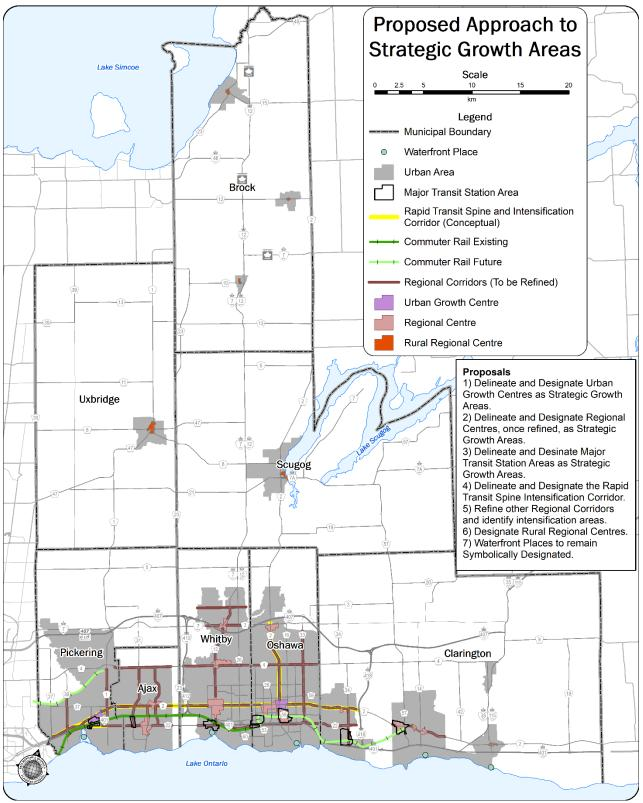


Figure 8: Proposed refinements to the Urban System to designate Strategic Growth Areas.

Living Areas

The current ROP designates Living Areas as communities predominately for housing purposes, including a diverse range of housing types, sizes, and tenures. ROP policies permit additional uses within Living Areas, such as offices, certain home occupations, convenience stores, limited retailing of goods and services, and certain public and recreational uses. Area municipal official plans are directed to include more detailed policies for communities within Living Areas and may permit additional uses such as major retail uses, Employment Area uses (which are not obnoxious in nature), and others.

Within the context of provincial policy and related guidance materials, the Living Areas designation aligns with "Community Areas". In the Provincial Land Needs Assessment Methodology, Community Areas are described as areas for housing purposes and for population-related jobs (i.e. schools, retail, and service related), most office jobs, and some employment related jobs.

43. Proposed Direction: Living Areas

- Rename the Living Areas designation to "Community Areas" in the ROP to align with the terminology and intent of these areas as described in provincial guidance documents.
- 2. Identify Community Areas and Strategic Growth Areas as appropriate locations for the majority of population-related jobs.

Central Pickering Development Plan Area

The Central Pickering Development Plan (CPDP) is a provincial land use plan for the Seaton Community and Duffins Rouge Agricultural Preserve located in northwest Pickering. The Seaton Community has been planned to accommodate a population of 61,000 residents and 30,500 jobs by 2031, with the long-term intensification goal of 70,000 residents and 35,000 jobs.

A requirement of the CPDP is for the Region of Durham and the City of Pickering to amend their Official Plans to conform and implement the policies and schedules of the CPDP. Currently, the ROP identifies lands subject to the CPDP as Specific Policy Area A with associated high-level policies on how development in the Seaton Urban Area will occur, but does not designate an urban structure comprised of Regional land use designations such as Living Areas, Employment Areas, and Major Open Space Areas or Prime Agricultural Areas (for lands within the Duffins Rouge Agricultural Preserve).

In recent years, there has been significant progress in the development of Seaton. To assess updates to the ROP as part of Envision Durham that would better integrate the CPDP planning area within the Regional structure, the Urban Systems Discussion Paper asked the following discussion question #16: "Should a Regional structure, consisting of appropriate Regional land use designations, be applied to lands located within the Central Pickering Development Plan Area?". Responses generally indicated that it was appropriate to apply Regional land use designations, as well as associated policies, to the ROP for the CPDP planning area.

44. Proposed Direction: Central Pickering Development Plan Area

- Identify a Regional structure for the Central Pickering Development Plan area. Policies would continue to indicate that the area is subject to the provisions of the Central Pickering Development Plan.
- 2. Add policies specific to the Central Pickering Development Plan Area, including appropriate references to the Central Pickering Development Plan and the City of Pickering Official Plan, where additional detailed policies can be found.

Updated Targets and Measuring Density

As part of the GMS exercise the current density targets contained in the ROP will need to be evaluated and potentially updated to conform with provincial policy or to reflect planned function and growth potential of the Urban System. Also under consideration are the metrics used in the ROP to express and measure density targets. Currently, the ROP includes density targets expressed as the total number of people and jobs per hectare, the ratio of total floor area to land area (referred to in the ROP as Floor Space Index), and the number of dwelling units per hectare.

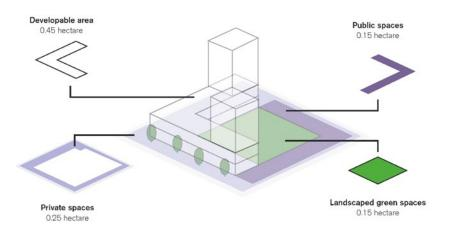


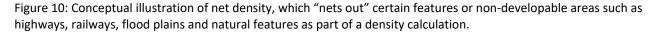
Figure 9: Methods of measuring density. The Regional Official Plan currently measures density by the total number of residents and jobs per hectare (left image); the ratio of floor area to land area, referred to in the ROP as the Floor Space Index (centre image); and the total number of dwelling units per hectare (right image).

There are further variations of how to measure density, including the option to apply either a net density or a gross density. Gross density generally refers to a measurement taken over any given land area, whereas net density refers to a measurement taken only after nondevelopable areas and/or features have been excluded from the land area calculation.

During meetings with area municipal staff, discussions have identified challenges when implementing current ROP targets. Challenges include uncertainty on how to align and apply the gross density targets currently found in the ROP to situations where the area municipal official plans uses net density targets. Area municipal staff have also commented that the Floor Space Index (FSI) targets in the ROP are in some cases unrealistic and challenging to implement, and have provided examples of development proposals where the gross units per hectare density target has been met but FSI target has not, suggesting these two metrics are not aligned. Finally, it has been noted and questioned why some Urban System components are measured by people and jobs per hectare while others are measured using units per gross hectare, and that a more consistent approach is preferred.

Through the Urban System Discussion Paper, discussion question #7 asked "How should density (gross or net) be measured in the Regional Official Plan?". Responses echoed the concerns and challenges raised during meetings with area municipal staff, including a number of submissions requesting that the FSI target be removed. The majority or responses indicated a preference for net densities to be applied in the ROP, although some responses also suggested that a gross density factor continue to be applied, and then allow municipalities to determine how to apply it on a net density basis.





Through the Urban System Discussion Paper, discussion question #7 asked "How should density (gross or net) be measured in the Regional Official Plan?". Responses echoed the concerns and challenges raised during meetings with area municipal staff, including a number of submissions requesting that the FSI target be removed. The majority or responses indicated a preference for net densities to be applied in the ROP, although some responses also suggested that a gross density factor continue to be applied, and then allow municipalities to determine how to apply it on a net density basis.

The minimum density targets for Local Centres and Local Corridors have not been examined in detail and are not currently monitored by the Region on an ongoing basis. To provide additional flexibility and discretion to area municipalities in achieving area municipal intensification targets, it is proposed that the existing minimum density targets for Local Centres and Local Corridors be removed and replaced with policy language which enables the establishment of appropriate targets in area municipal official plans, provided such density targets do not compete or supplant the function of Regional Centres or Regional Corridors.

Regional staff and the GMS consultant team are still in the process of assessing the current ROP density targets as well as appropriate density metrics for inclusion in the ROP. Since no clear preference has yet been identified through the consultation that has taken place to date, preliminary directions on how to measure density in the ROP are proposed for review and feedback.

45. Proposed Direction: Updated Targets and Measuring Density

- As required by the Growth Plan, the density target for Designated Greenfield Areas will be expressed as a "people and jobs per hectare" target. The following may be netted out during the density calculation of Designated Greenfield Areas:
- a) natural heritage features and areas, natural heritage systems and floodplains, provided development is prohibited in these areas;
- b) rights-of-ways for electricity transmission lines, energy transmission lines, freeways as defined by and mapped as part of the Ontario Road Network, and railways.
- c) designated Employment Areas; and
- d) cemeteries.
- As required by the Growth Plan, provide density targets for Urban Growth Centres and MTSAs as a "people and jobs per hectare" target that is measured as gross density (measured across all lands within the relevant boundaries). For consistency, this approach will also be applied to Regional Centres, Regional Corridors and Waterfront Places.
- Revise the Floor Space Index (FSI) requirements of the ROP, which are currently structured as minimum longterm targets across the broader geography of Centres, Corridors and Waterfront Places. The revised FSI targets will be adjusted to represent a minimum standard of appropriate built form on individual sites within Urban Growth

Centres, Regional Centres, Regional Corridors and MTSAs. The objective of this approach is to provide clearer policies with specific and measurable requirements that can be applied during the review of development applications.

 Provide policies that allow for the inclusion of appropriate density targets for Local Centres and Local Corridors to be part of area municipal official plans.

Planning for Employment

Employment (job) distribution in Durham is spread across the Urban System in a variety of locations, forms, and functions. Employment may be "population related", such as commercial, retail, personal service, and institutional (e.g. schools), and may be part of or in proximity to residential areas. Employment uses that are characterized by manufacturing, warehousing, storage, assembly and processing and other uses with unique land needs and/or require separation from residential areas, are directed to designated Employment Areas.

Outside of the Urban System, employment is primarily rural in nature, and includes agriculture (farms) and related businesses and services, aggregate extraction operations, uses within Rural Employment Areas, tourism, recreation, as well as others. Across the region, employment may also take place as work from home, or as employment with no-fixed place of work.

Employment Areas:

Lands designated as Employment Areas are reserved for uses that require access to

transportation infrastructure (including goods movement infrastructure), require separation from sensitive lands uses (i.e. residential uses), and/or benefit from locating within proximity to similar employment uses. Employment Areas offer of a range of land parcel sizes, including large sized parcels, which are necessary for land intensive employment uses.

Policy directions that speak to the importance protecting and maintaining an adequate supply of Employment Areas are found in the PPS, the Growth Plan, the Durham Region Strategic Plan, as well as the current ROP. The PPS, for example, requires the Region to plan, protect, and preserve Employment Areas for current and future uses. The Growth Plan provides additional and more specific direction, requiring the Region to designate Employment Areas in the ROP and protect them for appropriate employment uses over the long term.

To achieve conformity with provincial employment policy updates, the new ROP will:

- implement Growth Plan direction for the efficient use and intensification of existing Employment Areas;
- establish minimum employment densities and aligning high density employment uses with transit;
- refine the current Employment Areas designation to better reflect the actual boundaries of Employment Areas, as opposed to the generalized depictions currently contained in the ROP; and
- identify Provincially Significant Employment Zones, which have been

identified by the Province as areas for long-term job creation and economic development.

To inform other updates to Employment Areas policy, the Urban System Discussion Paper posed a related discussion question (#6): "What Regional policies and approaches could assist in achieving the Regional Official Plan target that 50 per cent of all jobs be in designated Employment Areas?". One response questioned the appropriateness of maintaining the target that 50 per cent of jobs be provided in Employment Areas, given the shift away from manufacturing in Ontario. Broader themes in the responses included providing financial incentives, reducing development charges, ensuring adequate services and infrastructure (including broadband) are available, intensifying employment areas, establishing minimum employment densities, and limiting Employment Area conversion.

46. Proposed Direction: Employment Areas

- Continue to require an adequate supply of vacant land with Regional water and sanitary services available within designated Employment Areas to enable the achievement of the Region's employment forecast.
- Refine the current generalized Employment Areas designation to reflect more accurate and up to date boundaries based on area municipal official plans and information contained in the Region's Employment Land Inventory.
- 3. Apply the Employment Areas designation to the employment lands located within

the Seaton/Central Pickering Development Plan area.

- Extend the Urban Area Boundary to include the Darlington Nuclear Generating Station, in recognition of the scale of development, existing jobs, and the existing provision of full municipal services.
- Identify a Regional interest in the planning and regulatory process for new nuclear development at the Darlington Nuclear Generating Station as well as the decommissioning and long-term plan for future use of the Pickering Nuclear Generating Station lands.
- Identify and acknowledge the boundaries of Provincially Significant Employment Zones in the ROP.
- Include a definition for "Provincially Significant Employment Zones" and a policy that indicates the Province may issue additional supplementary direction for these areas.
- 8. Delineate the boundaries of Rural Employment Areas.
- 9. Assess the appropriateness of the current ROP target that 50 per cent of the employment forecast be planned to be accommodated in Employment Areas.
- Consider including additional policy language for Regional Corridors in Employment Areas that would:
- a) Continue to encourage office buildings and business parks to be located along Regional Corridors;
- b) Further to Policy Direction 48. (1.) below, continue to encourage sensitive

land uses to locate outside of Employment Areas. Any sensitive land uses within an Employment Area, including hotels, places of worship, and other uses should locate along a Regional Corridor or at the edge of an Employment Area to preserve the broad function of the Employment Area;

- c) Encourage transit-supportive employment intensive uses to be located along Regional Corridors, while discouraging lower-intensity employment uses; and
- Permit a broader range of intensive commercial uses along Regional Corridors in Employment Areas above what is allowed in the current ROP related to personal service and retail uses within Employment Areas.
- 11. As part of the GMS, develop a Regional density target for Employment Areas.
- 12. Enhance ROP policies to promote/encourage the intensification of existing Employment Areas.

13. Monitor the servicing status, supply, and development of Employment Areas.

14. Continue to advance the Region's preservicing of Employment Lands project outside of the Municipal Comprehensive Review. Add policies that enable the Region to undertake studies, strategies, and infrastructure projects to extend Regional services to Employment Areas, should it be determined through regular monitoring that there is not an adequate supply of vacant and serviced lands within Employment Areas.

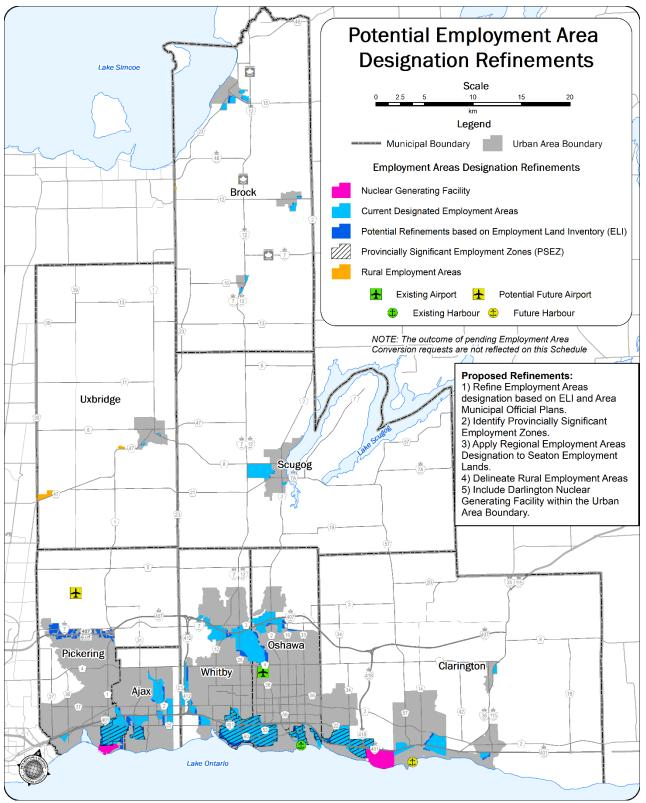


Figure 11: Potential refinements to the Employment Areas designation.

Employment Related Policies:

Updates to the Growth Plan also include broader employment related policies that apply beyond only designated Employment Areas. These updates include policy that directs major office and appropriate major institutional development to Urban Growth Centres, Major Transit Station Areas, and/or other Strategic Growth Areas with existing or planned frequent transit service. Further, the Growth Plan includes policy to promote compact built form and intensification of retail and service uses.

As part of the Urban System Discussion Paper, two discussion questions were posed seeking input on broader employment related policy. Discussion guestion #4 asked: "Are there specific policies or other measures that are needed to enable the achievement of employment forecasts and/or the Regional Council target of one job for every two persons?". There were many different responses to the question. In one case, the respondent questioned why and on what basis the ROP continues to identify a target of one job for every two persons. Broader themes in the responses included preservicing of employment lands, maintaining an adequate supply of employment areas in strategic locations, supporting innovation hubs, limiting the conversion of Employment Areas, limiting the introduction of sensitive land uses within Employment Areas, the importance of other supportive infrastructure (such as broadband), and providing financial incentives and/or a Regional Community Improvement Plan.

The second broader employment related discussion question (#5) asked: "How can Regional Official Plan policies recognize and support the changing pattern of where and how people work?". Responses included high level policies to support working from home and employment with no fixed place of work, encouraging live-work options, encouraging office/co-working locations in Strategic Growth Areas, supporting necessary technologies to support the change in work (i.e. broadband), stronger policy directions for significant employment in Regional Centres and Corridors, and ensuring transit/transportation connections between residential and employment areas.

47. Proposed Direction: Employment Related Policies

- Support the development of major office and major institutional development in Strategic Growth Areas, in particular Urban Growth Centres and Major Transit Station Areas, and Regional Corridors with existing or planned frequent transit service.
- Recognize the importance of knowledgebased industries and emerging leadingedge technologies, including policies that support the expansion of related infrastructure (also see Broadband Infrastructure section).
- 3. Support existing and emerging business parks by promoting intensification, supporting improved connectivity with transit and active transportation, promoting appropriate amenities, and ensuring the introduction of nonemployment uses would be limited and

not negatively impact the primary function of the area.

- Promote compact built form and intensification of jobs provided by retail and service uses throughout the Urban System where appropriate and permitted by the underlying land use designation.
- Acknowledge and support long term trends for working from home and livework employment options and the changing nature of employment.
- Direct retail and office uses to locations with existing or planned active transportation infrastructure so that they are accessible by existing or planned public transit service.

Certain Sensitive Land Uses in Employment Areas:

As noted earlier, current ROP policy prohibits most sensitive land uses, such as nursing and retirement homes, elementary and secondary schools, and places of worship, from locating within designated Employment Areas. However, more recent provincial plans (i.e. the updated Growth Plan) do not explicitly prohibit places of worship in Employment Areas. At the time of this review, Durham Region is the only upper-tier municipality within the GTHA that explicitly prohibits places of worship within Employment Areas.

Over time, a continually diversifying faith base and property market realities have shifted places of worship from traditionally stand-alone institutional buildings to alternative locations including modest units within commercial plazas to units within

employment related condominium building spaces to stand-alone buildings within Employment Areas. As a result of this changing landscape and in response to an area municipal request to examine this issue, the Urban System Discussion Paper asked a specific discussion question (#19): "Should places of worship be permitted in Employment Areas?". Responses varied, with a slight majority of responses preferring the continued prohibition on places of worship within Employment Areas. Responses seeking the flexibility to permit Places of Worship within Employment Areas were often premised on the basis of limiting such permissions to appropriate areas.

48. Proposed Direction: Certain Sensitive Land Uses in Employment Areas

- Continue to encourage sensitive land uses to locate outside of Employment Areas and explicitly prohibit residential, nursing and retirement homes, and elementary and secondary schools within this designation, while continuing to permit them elsewhere, such as in Community Areas and Strategic Growth Areas.
- Remove the specific policy prohibition on Places of Worship within Employment Areas and allow area municipal official plans and/or zoning by-laws to regulate the location of these uses, subject to meeting criteria including land use compatibility.

Land Use Compatibility:

Land use compatibility is premised on the recognition that some land uses and/or facilities are expected or known to cause

environmental problems for other uses, and therefore need to be protected and separated from one another. A common application of this principle is to separate and buffer sensitive land uses, such as residential and institutional uses, from uses and facilities that emit noise, odour and/or other emissions, such as industrial, manufacturing, and processing uses.

Policies related to land use compatibility are found in the PPS and the Growth Plan. Provincial policy provides direction to ensure major facilities, including energy generation facilities, be separated from sensitive land uses. Provincial Policy also prohibits residential uses and limits other sensitive uses within Employment Areas. There is also a requirement to plan for an appropriate interface between Employment Areas and adjacent non-employment uses in order to maintain land use compatibility. As discussed in the section above, the current ROP includes policies that prohibit most sensitive land uses from locating within Employment Areas.

In recent years, land use compatibility concerns have become more prevalent during land use planning exercises and through development applications where sensitive land uses have been introduced near major facilities, industrial uses or commercial areas. Through the Urban Systems Discussion Paper, the Region received submissions related to the separation of incompatible uses, as well as the need to protect and buffer of Employment Areas from other sensitive uses.

The current ROP generally implements provincial policy requirements related to land

use compatibility by prohibiting most sensitive land uses within Employment Areas. However, additional policy updates to reflect recent changes to provincial policy and to provide direction on study requirements and buffering techniques are required, and to provide guidance where designations abut and conflicts could occur.

49. Proposed Direction: Land Use Compatibility

- Buffer and separate sensitive uses from incompatible uses and provide policies to identify when and what type of studies are required to demonstrate land use compatibility as part of development applications.
- 2. Identify on an appropriate Schedule to the ROP the Automatic Action Zone associated with the Pickering Nuclear Generating Station and the Darlington Nuclear Generating Stations.
- 3. Require area municipal official plans to include policies that restrict sensitive lands uses within the Automatic Action Zone for Nuclear Generating Stations and/or outline how the impacts of these facilities will be considered through the review of development applications within the Automatic Action Zone, including addressing how adequate egress will be maintained in the case of an emergency.

"Mixed Use Employment Areas":

At its June 24, 2020 meeting, Regional Council passed a motion "that staff be directed to research and report back to Council on a specific mixed-use land

designation". Discussion by Council members indicated a desire to better understand the interface between residential and employment uses, and if residential uses could be added to certain Employment Areas while still maintaining an employment function and minimum number of jobs in a "mixed-use" format. It was suggested that such an approach would not be considered as a true conversion from Employment Areas to Living Areas but would instead represent a new designation consisting of both residential and employment uses as part of a development, and could serve as a lens for examining conversion requests.

Through Envision Durham, the Region has received submissions that seek to introduce residential uses within Employment Areas. These submissions often propose the combination of residential, commercial/retail, and employment generators such as office and other compatible employment uses and are often characterized by their proponents as appropriate mixed-use development. The following is provided within the context of provincial and regional policy.

Employment Areas are defined in provincial policy as "Areas designated in an official plan for clusters of business and economic activities including, but not limited to, manufacturing, warehousing, offices, and associated retail and ancillary facilities". The Growth Plan requires the Region to designate Employment Areas in the ROP and protect them for appropriate employment uses over the long term. Both the PPS and Growth Plan require the prohibition of residential uses within designated Employment Areas, while other sensitive uses that are not ancillary to the primary employment use must also be prohibited or limited. Therefore, any introduction of residential uses into an Employment Area, regardless of the number of residential units proposed or the proposed employment yield constitutes an Employment Area conversion. Under both provincial and regional policy, the addition of residential uses is not permitted within designated Employment Areas.

Regional and area municipal official plans policies can impose policy requirements through land use designations that influence the form and function of development, such as requirements for a certain number of jobs or employment floor space to be created as part of a mixed-use area. However, there are no provincial policy safeguards that would mandate that a mix of uses be provided once the conversion has been granted. Although policies may be included within Regional or area municipal official plans, they would remain open to challenge and subsequent removal through future applications and/or appeals. Accordingly, there would be no provincial policy safeguard to prevent the removal any such locally imposed policy requirements.

It should be noted that there are current designations within the ROP that provide for higher density mixed use development, including Urban Growth Centres, Regional Centres, Regional Corridors (within an underlying Living Areas designation), Waterfront Places, as well as enabling provisions for local Centres and local Corridors.

Employment Area conversion requests will be evaluated consistent with the criteria that

were endorsed by Regional Council and will form part of the Land Needs Assessment exercise.

Employment Area Conversion:

Employment Area conversion generally refers to the re-designation of Employment Area lands to a 'non-employment' use, or to permit additional uses which would otherwise not be permitted. In many cases, conversion requests often seek to introduce residential or other prohibited sensitive land uses into designated Employment Areas.

Provincial policy allows the consideration of Employment Area conversion as part of a Municipal Comprehensive Review. It also outlines the conditions and criteria that must be met in order to consider a conversion, which includes the following:

- there is a need for the conversion;
- the lands are not required over the horizon of the Growth Plan for the employment purposes for which they are designated;
- the municipality will maintain sufficient employment lands to accommodate forecasted employment growth to the horizon of the Growth Plan;
- the proposed uses would not adversely affect the overall viability of the employment area or the achievement of the minimum intensification and density targets in the Growth Plan, as well as the other policies of the Growth Plan; and
- there are existing or planned infrastructure and public service facilities to accommodate the proposed uses.

To assist in the development of local criteria when considering Employment Area Conversion requests, the Urban System Discussion Paper posed a related discussion question (#14): "Are there other criteria that should be considered when evaluating Employment Area conversions?". Responses varied, including some comments that the minimum criteria contained in the Growth Plan are sufficient. Most submissions, however, identified additional criteria that should be added as part of the Region's review, such as criteria to weigh the retention of jobs as part of the conversion, that parcel size, location, and proximity to 400 series highways and other goods movement be evaluated, and that land use compatibility be considered.

To provide a transparent process for the consideration of Employment Area conversion requests, the Region formalized its evaluation process, criteria, and submission requirements, as described in <u>Report #2020-P-11</u>. As of February 1, 2021, a total of 47 Employment Area conversion requests representing approximately 780 hectares of land had been submitted to the Region (see Appendix B).

50. Proposed Direction: Employment Area Conversion

 Report back to Council on recommended Employment Area Conversions upon completion of the review and analysis, and receipt of area municipal positions, as a component of the Land Needs Assessment.

Brownfields and Site Contamination

Brownfield sites are undeveloped or previously developed properties that may be contaminated. They are usually, but not exclusively, former industrial or commercial properties that may be underutilized, derelict, or vacant.

Greyfield sites are in most cases previously developed commercial properties that are now underutilized and/or derelict, but that are generally not contaminated. Comments received through the Urban System Discussion Paper requested that the Region examine and update brownfield and greyfield related ROP policies.

The current ROP supports and promotes the rejuvenation and redevelopment of brownfield sites and regeneration areas. However, to ensure that brownfield sites are safe for both humans and the environment, the ROP requires applications for development and redevelopment to be screened for known or suspected contamination. In addition, the ROP requires area municipalities to include policies in their Plans to ensure matters of site contamination are adequately addressed.

The ROP's site contamination policies are implemented through the Region's Site Contamination Protocol, which is under review at this time. The current Protocol requires development proponents to complete and submit a Site Screening Questionnaire (SSQ) which may lead to additional environmental studies and remediation work to ensure the site is suitable for a sensitive use (i.e. residential). The objective of reviewing the Protocol is to streamline efficiencies and manage Regional risk by ensuring the protection of human health and the environment, while also incorporating any new provincial requirements and/or industry best practices.

Policy refinements are required to implement provincial policies that emphasize the re-use of brownfield and greyfield sites, particularly through intensification and redevelopment. The new ROP will reflect the outcome of the review of the Protocol.

51. Proposed Direction: Brownfields and Site Contamination

- Encourage the redevelopment of brownfield sites and greyfield sites and prioritize the redevelopment of brownfield and greyfield sites within Strategic Growth Areas and other intensification areas.
- Incorporate terminology and references to the Region's Site Contamination Protocol (pending the completion of the Region's review).
- Require any necessary documentation to implement the Region's Protocol, including a signed Site Screening Questionnaire (SSQ), as a requirement for a complete application.

Settlement Area Boundary Expansion

As required by provincial policy, the current ROP only allows Settlement Area Boundary Expansions to occur through a comprehensive review process. The Growth Plan also affirms that Settlement Area Boundary Expansions should occur through an MCR, with some policy exceptions that

make it possible for minor adjustments or limited expansions to settlement area boundaries outside of an MCR, subject to certain criteria.

Growth Plan policy 2.2.8 outlines an extensive list of requirements that must be met when considering Settlement Area Boundary Expansion. These requirements involve both justifying the need for the expansion by conducting a land budgeting exercise and by also demonstrating that the expansion is technically feasible. The Growth Plan outlines the various elements when assessing the feasibility of a Settlement Area Boundary Expansion, including financing implications for the required servicing and infrastructure, impacts on natural heritage system and features, impacts on the water resource system and features, impacts on prime agricultural areas, limited expansion potential for areas within the Greenbelt Plan Area, as well as others (see Appendix C).

Policy 7.3.11 of the current ROP outlines the list of criteria when considering Settlement Area Boundary Expansion. Many of these criteria should be maintained in the ROP, however, changes to the PPS and Growth Plan require that certain criteria be updated to conform with provincial policy. These updates includes increasing the minimum land supply from 10 to 15 years and extending the maximum time horizon from 20 years to 2051. Criteria for Settlement Area Boundary Expansion should also make reference to the Agricultural System and agrifood network, agricultural impact assessment, limited potential within the Greenbelt Plan Area, public service facilities, stormwater management, key hydrologic areas, and Natural Heritage System mapping.

To inform the Region's evaluation of Settlement Boundary Expansion Requests, the Urban System Discussion Paper posed a related discussion question (#13): "Are there any other criteria that should be considered when evaluating Settlement Area Boundary Expansions?". Overall, the responses indicated that the requirements contained in Growth Plan were sufficient and, in many cases, confirmed the importance of certain provincial requirements such as protecting agricultural land, the availability of existing or planned services, and environmental protection. Comments were also received suggesting the Region consider the contiguity/proximity of proposed expansions to existing Urban Boundaries, prioritizing proposals that minimize the cost to provide infrastructure and public service facilities, and climate change adaptation/mitigation.

Appendix C summarizes the extensive list of Settlement Area Boundary Expansion evaluation criteria that are contained in the Growth Plan, Regional Official Plan, as well as additional enhancements/considerations that are recommended and reflected in the proposed policy directions.

The Region has received requests for Settlement Area Boundary Expansion on an on-going basis since the initiation of Envision Durham. As of February 1, 2021, a total of 38 Settlement Area Boundary Expansion requests, representing approximately 2,670 hectares of land had been submitted to the Region (see Appendix D).

Settlement Area Boundary Expansion submissions received to date includes requests to extend the Urban Area Boundary, as well as requests to expand or "round out"

rural settlement boundaries (hamlets) located in the Rural System. In several instances, the request to expand a hamlet boundary relates to previous deferrals to area municipal official plan exercises which considered the "rounding out" of hamlet boundaries. It is noted that the Greenbelt Plan (2017) no longer permits the minor rounding out of hamlet boundaries. Further, the Region has received an interpretation from Ministry of Municipal Affairs and Housing staff, the planning approval authority for the Regional Official Plan, that the transition rules of the Greenbelt Act, 2005 have not changed in this regard, and as such, further decisions on minor rounding out, regardless of whether the matter is deferred or appealed, would be subject to the Greenbelt Plan (2017), which no longer permits the minor rounding out of hamlets.

The completion of the LNA will determine if and how much new urban land is required to accommodate the Region's 2051 growth forecast. Should a determination be made that additional land is required, the GMS will proceed to Phase Two to determine the most appropriate location for Settlement Area Boundary Expansion.

52. Proposed Direction: Settlement Area Boundary Expansion

 Consider Settlement Area Boundary Expansions in Phase Two of the Growth Management Study, after the completion of the Land Needs Assessment and if it has been determined additional urban land is required to accommodate the 2051 growth forecast.

- Recommend the most appropriate location(s) for Settlement Area Boundary Expansion based on the criteria within Appendix C, which includes section 2.2.8 of the Growth Plan and policy 7.3.11 of the ROP, and the following additional criteria:
- a) that the proposed Settlement Area Boundary Expansion represent a contiguous, orderly, and logical expansion to the existing Settlement Area Boundary;
- b) that the proposed Settlement Area Boundary Expansion be in proximity to existing or planned transit and active transportation infrastructure;
- c) that the proposed Settlement Area Boundary Expansion minimize the need to expand or extend public infrastructure; and
- that the proposed Settlement Area Boundary Expansion contribute to context-appropriate population and employment growth that considers balance and distribution across the Region.
- 3. Establish a 90-day submission window that closes on May 31, 2021 to allow proponents to submit any new requests for Settlement Area Boundary Expansion, or for those with existing requests, allow the opportunity update their requests to respond/address these criteria.
- Ensure that future urban area boundary expansion criteria within the new ROP be consistent with requirements Growth Plan policy 2.2.8.3.

- Factor climate change mitigation and adaptation into Settlement Boundary Expansion recommendations, including:
- a) That any Settlement Area Boundary Expansion be contingent upon the existence/completion of Watershed Plan(s) that incorporates climate change mitigation and adaptation policies, and that Settlement Area Boundary Expansion be required to implement the recommendations of any such Watershed Plan policies.
- b) That any Settlement Area Boundary Expansion provide protection and improvement of the water resource system and natural heritage system and related features, including features that sequester carbon, and that policies be included requiring more detailed policies and implementation approaches as part of area municipal official plans and Secondary Plans.
- c) Require Settlement Area Boundary Expansion to achieve a mix of uses at densities and configurations that are supportive of renewable and alternative (low or zero carbon) energy systems and that incorporate measures and policies to support active transportation and transit supportive development. A policy will be included which requires more detailed policies be provided in area municipal official plans and Secondary Plans.
- In accordance with provincial policy, Settlement Area Boundary Expansion requests and outstanding deferrals that propose the minor rounding out/expansion to hamlet boundaries

located within the Greenbelt Plan Area cannot be considered.

Secondary Plan Considerations

Greenfield development often involves larger tracts of land and proceeds through planning processes that include Secondary Plans and background studies, such as Master Environmental Servicing Plans, watershed plans and/or sub-watershed plans, and other associated studies and plans.

PPS policy 1.1.3.7 also allows municipalities to implement phasing policies to ensure that targets are achieved, and infrastructure and public services are provided in a timely manner to meet current and projected needs. Growth Plan policy 2.2.8.c) allows for Settlement Area Boundary Expansions only if the timing and phasing of development within the Designated Greenfield Area will not adversely impact the achievement of minimum intensification and density targets.

The current ROP specifies that the Region may only consider amendments to an area municipal official plans to designate a supply of land for development, including expansion to urban area boundaries, provided that the amendment satisfy various criteria including a phasing strategy for the urban area through Secondary Plans in Greenfield Areas and an intensification strategy in Built-Up Areas. Furthermore, development of Greenfield Areas that are greater than approximately 20 hectares shall only proceed within an approved Secondary Plan, and policy 7.3.14.c) requires that Secondary Plans consider sequential and orderly development. The current ROP is in conformity with provincial policy regarding

phasing strategies and does not need to be updated substantially in this regard.

Other considerations for the preparation of Secondary Plans required by the current ROP include an assessment of how new growth will affect the natural environment including key natural heritage features and/or hydrologic features. Secondary Plans should also assess the need for area municipal services and facilities required to support development.

The Growth Plan now requires that Secondary Plans for large-scale development be supported by a stormwater management plan and a subwatershed plan or equivalents. Secondary Plans should also implement the Growth Plan minimum density targets, establish permitted uses, identify densities, heights, and other elements of site design. Policies are required in the new ROP to include a requirement for a stormwater management plan and a subwatershed plan or equivalents to support Secondary Plans.

53. Proposed Direction: Secondary Plan Considerations

- Require consideration of a stormwater management plan and a subwatershed plan or equivalent to inform and support area municipal Secondary Plan exercises.
- Require policies that consider low carbon energy systems and other measures as part of Secondary Plans for new communities to demonstrate how they may achieve net-zero/net-zero ready energy performance.



Thriving Rural System

The current **Rural System** comprises 84 per cent of the region's land base and houses approximately eight per cent of Durham's population (54,000 residents). With almost 300,000 acres of Durham in production, agriculture is one of the largest primary goods producing sectors within the Region. Most of the rural area is planned for agricultural and open space uses, interspersed with rural settlements.

The land use designations that make up the current Rural System are:

- Prime Agricultural Areas: consists of areas where prime agricultural lands predominate. They also include areas of lesser agricultural significance and additional areas where there is a local concentration of farms which exhibit characteristics of ongoing agriculture. Agricultural areas are used primarily for agriculture and related uses.
- Rural Settlements: consists of existing Hamlets, Country Residential Subdivisions, Shoreline Residential Areas, Rural Employment Areas, as well as residential clusters and four hectare lots.
- Regional Nodes: are currently identified as Kirby Ski Area (now Mount Brimacombe) and Mosport Park (now Canadian Tire Motorsports Park). The development of these Nodes is intended to complement the goals of the Plan and where applicable, conform provincial policy. New Regional Nodes are not permitted.

 Aggregate Resource Extraction Areas: are identified in the current ROP with policies to ensure the orderly and efficient extraction of aggregate resources that minimizes social and environmental impacts.

To implement provincial direction, including the addition of a new Provincial Agricultural System, the designations and symbology used to identify the above noted Rural System components (see Figure 12) will be refined and, in some cases, removed. This chapter outlines initial proposed policy directions for a thriving Rural System structure and policy framework.

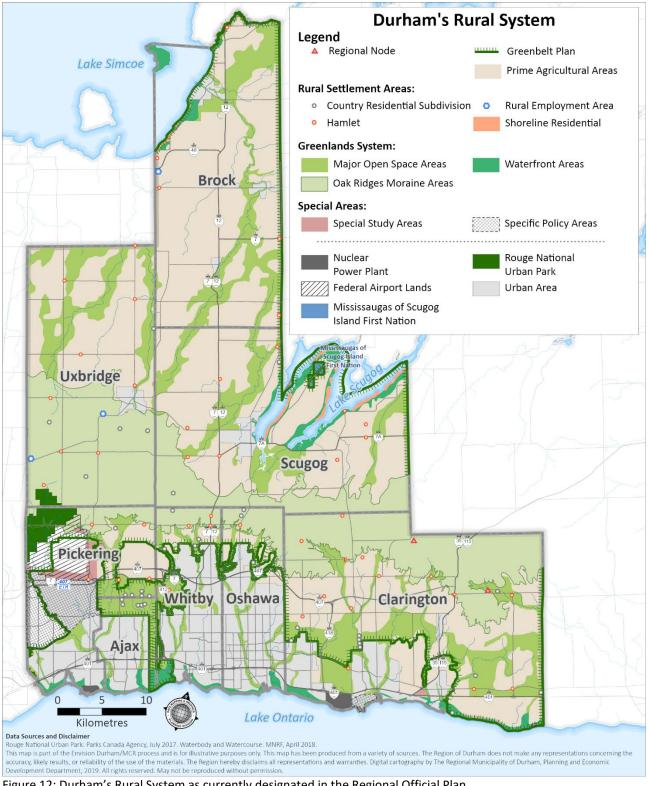


Figure 12: Durham's Rural System as currently designated in the Regional Official Plan.

Goals for a Thriving Rural System

The current ROP contains several goals for the Rural System and its various components, which cover a vast array of priorities and desired outcomes, such as protecting and maintaining agricultural land, support for the role of rural settlements, specialized tourism locations and aggregate extraction opportunities.

To evaluate the effectiveness and relevance of the existing Rural System goals, and to inform future updates, the Agriculture and Rural System Discussion Paper asked discussion question #1: "Are the current goals and directions for the Agricultural/Rural System still relevant/appropriate?".

Responses indicated the Rural System goals should support the diversification of agriculture uses, the Agricultural System and climate change. Responses also suggested the need to add consideration for environmental stewardship and restoration of land.

54. Proposed Direction: Goals for a Thriving Rural System

That the existing goals for the Rural System and its various components be replaced with the following:

- Establish a thriving Rural System that supports rural businesses including agriculture, aggregate extraction and tourism.
- 2. Support the health and vitality of existing Rural Settlements which serve the needs of rural residents and area businesses.

- 3. Support a sustainable, diversified, and productive Agricultural System.
- 4. Champion the wise-use and management of resources.
- 5. Encourage land stewardship to enhance natural heritage, protect drinking water and support climate resiliency.

Provincial Agricultural System

The Region is in the process of incorporating the Provincial Agricultural System. The Agricultural System was mapped and issued by the Province in 2018. It is comprised of a group of inter-connected elements that collectively create a viable, thriving agricultural sector. The System has two primary components:

- an agricultural land base comprised of prime agricultural areas, including specialty crop areas, and rural lands that together create a continuous, productive land base for agriculture; and
- an agri-food network, which includes infrastructure, services and assets important to the viability of the agri-food sector.

The Provincial Agricultural System mapping is being reviewed and refined by the Region through Envision Durham. As part of this work, the Agriculture and Rural Discussion Paper asked question #7: "Are there any additional considerations the Region should have regard for in the refinement of the Agricultural System Mapping?". Comments received through the Discussion Paper indicated:

- support for the refinement process outlined in the Discussion Paper;
- the importance of protecting environmental features;
- divided feedback on the incorporation of a new Rural Lands designation;
- consideration for supporting urban agriculture;
- desire for early consultation and involvement in the refinement process;
- concern over the expansion of prime lands and resulting reduction of Major Open Space Areas (MOSA) (reduced flexibility of permitted uses); and
- site specific refinements.

These comments will be taken into consideration as systems-based ROP mapping is developed and refined through 2021 for inclusion in the draft ROP.

Rural System

A review of the changes to provincial policy and the Prime Agricultural Areas designation in the ROP reveal a variety of changes are warranted to broaden goals and policies that would:

- permit a range of types, sizes and intensities of agricultural uses;
- recognize normal farm practices;
- recognize the agri-food network;
- reference provincial guidance where appropriate;
- discourage non-agricultural uses in prime agricultural areas;

- further address compatibility by requiring Agricultural Impact Assessments (AIAs) where appropriate and necessary; and
- updates to reflect flexibility for farmers, including to eliminate the requirement for agricultural products to be sourced from the farm unit upon which a farm stand is situated.

Comments received through the Agriculture and Rural System Discussion Paper indicated that area municipalities find it challenging to manage the scale (i.e. size) of some on-farm diversified uses, as well as ensuring these uses remain secondary to the primary agricultural function of the property. Additional challenges arise when related uses generate increased traffic, noise, and other impacts to adjacent agricultural operations and rural residences. Other submissions requested more clarity about the types of uses permitted in the rural area.

As a result, proposed policy directions are intended to provide support and direction for how these uses should align with provincial guidelines that provide recommendations for approaches to minimize the impacts of these uses to nearby properties and community infrastructure (e.g. roads and servicing).

The new ROP will provide more clarity regarding permitted uses in the Rural System by developing a Rural Lands designation. This designation will be comprised of lands removed from the MOSA designation, consisting of lower quality soils and areas without environmentally significant features. This designation will be consistent with the rural classification used by provincial plans. Permitted uses will include non-agricultural

(e.g. cemeteries) and major recreation (e.g. golf courses).

55. Proposed Direction: Rural System

- 1. Promote and protect a full range of agricultural, agriculture-related and onfarm diversified uses as permitted, based on provincial Guidelines on Permitted Uses in Ontario's Prime Agricultural Areas. Incorporating the guidelines will provide clarity, increase consistency of its application and confirm support for the wide range of permitted uses in the rural area. Subject to criteria (e.g. servicing), the Region supports the diversity and economic prosperity of the agricultural sector in Durham. This increased policy support will confirm the range of permitted agriculture-related uses, including farm equipment repair shops, produce processing and grain dryer farm operations (if the produce/grain is from the area). This clarification will also be extended to on-farm diversified uses such as agri-tourism (e.g. corn maze), café and value-added uses (e.g. winery, bakery).
- Ensure agriculture-related uses and onfarm diversified uses are compatible with and will not hinder surrounding agricultural operations.
- Require the use is appropriate based on available rural services (e.g., do not require the level of road access, water and wastewater servicing, utilities, fire protection and other public services typically found in settlement areas).
- 4. Ensure that on-farm diversified uses are clearly secondary to the principal agricultural use of the property.

- As outlined in the Guidelines on Permitted Uses in Ontario's Prime Agricultural Areas, manage the scale of on-farm diversified uses by ensuring they don't occupy more than two per cent of the property on which the uses are located, to a maximum of one hectare.
- 6. Monitor the cumulative impact of onfarm diversified uses throughout the Region.
- Require that area municipal official plans include detailed policies to limit the scale of on-farm diversified uses and address their compatibility with surrounding uses.
- Area municipalities are encouraged to support the establishment of agriculturerelated and on-farm diversified proposals. To assist with limiting scale, managing land use compatibility and ensuring appropriate servicing availability, these applications shall be considered by amendment to the applicable zoning bylaw.
- Add the following definitions, based on the PPS, for "agricultural uses", "agriculture-related uses", "agri-tourism uses", "on-farm diversified uses" and "agri-food network" as noted in the Glossary (see Appendix A).

Cemeteries

Cemeteries are recognized as necessary community facilities. The establishment of new cemeteries or expansion of existing ones are subject to local official plan amendment. Within the current ROP, cemeteries are not permitted in Prime Agricultural Areas and may be considered in Major Open Space Areas subject to the development criteria of

ROP policies 10A.2.4 and 10A.2.5. Furthermore, small-scale institutional uses are permitted in Countryside lands on the Oak Ridges Moraine.

The Region is best served to guide these uses to Major Open Space Areas and then assessing them on a case-by-case basis. However, there is limited available Major Open Space (rural lands) that can accommodate the desired 40 hectares of land desired by cemetery operators. Likewise, it is cost-prohibitive to acquire similar tracts of land within the Urban System. As such, Prime Agricultural Areas are increasingly being considered as being more affordable and providing the size requirements that are sought after by the cemetery operators.

While provincial policy does not explicitly prohibit cemeteries within Prime Agricultural Areas, they are relegated to lower priority areas within Prime Agriculture Areas and are subject to applicants demonstrating that alternative locations (outside of Prime Agriculture) are not feasible. The existing prohibition of cemetery uses within Prime Agricultural Areas, and the need for an amendment to the ROP to permit expansions to existing cemeteries in Prime Agricultural Areas are being further investigated through the Agricultural System mapping exercise currently underway.

Land constraints across the GTHA and abroad have resulted in solutions to the challenge of interring the dead by using a variety of alternatives, including natural burials, mausolea, columbaria, multiple-use cemeteries, and the reuse of existing burial sites. Comments received through the Agriculture and Rural System Discussion Paper and information gathered through a literature review suggest that cemetery planning requires an approximate 30-year timeframe, and that broader coordination for cemetery planning is required.

56. Proposed Direction: Cemeteries

- Through the review of applications for new cemeteries or expansions to existing cemeteries, promote the efficient use of cemetery lands which may include columbaria or mausolea and encourage approaches that support site stewardship.
- Additional proposed policy directions be considered through the exercise to enable the new "Rural Lands" designation (also see Provincial Agricultural System section).

Minimum Distance Separation

Minimum Distance Separation (MDS) Formulae was developed by the Province to reduce incompatibility concerns stemming from odour impacts from livestock facilities through distance separation.

The current ROP requires compliance with MDS for:

- municipal facilities in Prime Agricultural Areas;
- new land uses and lot creation, and new or expanding livestock facilities in Prime Agricultural Areas;
- delineation of Hamlet boundaries;

- development of a country residential subdivision;
- infill development within Rural Clusters;
- the development of non-agricultural uses in Major Open Space Areas;
- zoning to permit the continuation, expansion or enlargement of legally existing uses; and
- for any proposal for development or site alteration outside of urban areas and/or within 500 metres of a livestock facility.

The Agriculture and Rural System Discussion Paper asked discussion question #2: "Are there aspects of Minimum Distance Separation or other considerations that you would like to see addressed in greater detail in the ROP?". The responses were supportive of the Region maintaining a high-level approach, allowing for flexibility of implementation at the local level.

57. Proposed Direction: Minimum Distance Separation

- 1. Maintain current high-level approach regarding MDS compliance.
- 2. Add the following clause any time MDS is referenced: "as amended by the Province from time to time."

Rural Settlements

Rural Settlements include Hamlets, Country Residential Subdivisions, Shoreline Residential Areas and Rural Employment Areas that are currently designated on Schedule A of the ROP (see Figure 12). Rural Settlements also include residential clusters and four hectare (10 acre) lots. Comments related to Rural Settlements were received through the Agriculture and Rural System Discussion Paper; however, the ongoing Growth Management Study will inform the Region's approach to future policy directions related to Rural Settlements. Comments indicated: concern for impacts to agriculture areas if boundaries are expanded; settlement areas should be the most permissive for lot creation; and, some sitespecific matters requiring further study and consultation. As noted in the Regional **Population and Employment Forecasts** section, through the Land Needs Assessment, only a limited amount of growth will be directed to Rural Settlements, the Greenbelt Plan Area, and areas without municipal water and wastewater systems as required by the Growth Plan. Associated policies will be included in the new ROP.

The new ROP will include delineated Rural Settlement boundaries as shown in area municipal OPs and through the MCR process, staff intend to resolve Hamlet boundary deferrals in these areas.

Edge Planning

The interface between urban and rural uses, as well as the existing fragmentation of agricultural land continue to be a concern. Smaller parcels are more likely to be owned by non-farm residents, resulting in more urban people living in the rural area. This encroachment causes land use compatibility concerns such as: trespass (e.g. snowmobiles on cropland); complaints about noise, odour or dust; traffic safety (e.g. tractors sharing the road with cars and bicycles); and, violation of biosecurity protocols (e.g. people coming onto the farm property).

The Agriculture and Rural System Discussion Paper asked discussion question #3: "In what ways do you believe the Region should address land use conflicts arising between urban and rural land uses?". In a similar manner to the Rural Settlement policy directions, the ongoing Growth Management Study will inform the Region's approach to future policy directions related to edge planning. This approach will ensure any boundary expansions are done with consideration for the impacts to rural land uses.

Specific Policy Areas

There are currently three Specific Policy Areas that apply to the following unique areas of the region:

- Specific Policy Area A Duffins/Rouge Agricultural Preserve and Seaton (Pickering);
- Specific Policy Area B St. Marys Cement (Clarington); and
- Specific Policy Area C Port Granby (Clarington).

The Agriculture and Rural System Discussion Paper asked discussion question #5: "Are there additional areas we should consider identifying as Specific Policy Areas?". Comments indicated support for keeping these Specific Policy Areas and identified minor changes to reflect updates since the last ROP review that resulted in Regional Official Plan Amendment 114. The current ROP also contains policies instructing area municipalities to incorporate policies for these specific areas into their official plans.

Comments were submitted in support of recognizing the Rouge National Urban Park (RNUP) as a Specific Policy Area. The Rouge National Urban Park is administered by Parks Canada under the Rouge National Urban Park Act, 2015. The vision for the park includes linking Lake Ontario with the Oak Ridges Moraine, providing for education and preservation opportunities, supporting agriculture within the park lands and conducting research on ecosystem based subjects. The management plan that governs these federal lands has been implemented since the last ROP review, and the park is in proximity to existing Specific Policy Area A. Given the unique land use and federal jurisdiction of the RNUP, it is appropriate to recognize the Park as a Specific Policy Area.

Comments related to the Duffins/Rouge Agricultural Preserve and Seaton (SPA-A) included adding support for the goals of the Duffins/Rouge Agriculture Preserve as articulated in section 5.5 of the Central Pickering Development Plan. In addition, as changes to the Pickering OP have been made since the last update of the ROP, updates to SPA-A will be necessary to reflect these updates.

With respect to Port Granby (SPA-C), comments requested the ROP support changes made to the ongoing clean up initiative and the intent to establish a nature reserve on the surplus lands. The Port Granby lands in Clarington are part of the Government of Canada's Port Hope Initiative Area. The goal of this project is to clean up historic, low level radiation on 95 hectares of the 270 hectare site. A proposed direction has been added to reflect the Ganaraska Region Conservation Authority (GRCA)

stewardship plan and the proposed vision for the site.

58. Proposed Direction: Specific Policy Areas

- 1. Ensure Specific Policy Area A reflects updates to the City of Pickering OP.
- 2. Add support for the goals of the Duffins/Rouge Agricultural Preserve.
- 3. Encourage the Canadian Nuclear Safety Commission to support the establishment of a nature reserve within Specific Policy Area C.
- Add the Rouge National Urban Park (RNUP) as a new Specific Policy Area and encourage land uses to be consistent with the Greenbelt Plan, the RNUP Management Plan and for adjacent land uses (outside the park) to have consideration for the RNUP.

Cannabis Cultivation and Processing

The Cannabis Act came into force in October 2018 and Health Canada is responsible for administering licenses. Under the Cannabis Act, provinces and territories may authorize the distribution and sale of cannabis. On June 14, 2019, additional regulations under the Cannabis Act came into force regarding cannabis edibles, extracts and topicals.

Under Health Canada, there are two types of growers permitted:

 Licensed: Federal license to cultivate, process and sell cannabis for medical or non-medical purposes (commercial/pharmaceutical); and Designated: A grower who has been "designated" to produce cannabis for an individual(s) with a medical cannabis prescription.

Licensed growers are subject to strict protocols, including security and odour abatement measures. Designated growers are not subject to the same criteria, making them harder to monitor.

Area municipalities have noted an increased in the number of cannabis operations as a result of recent legalization in Canada. Although they are regulated federally, there is no specific guidance for cannabis/marijuana in provincial land use policies. In consultation with the Ministry of Agriculture, Food and Rural Affairs (OMAFRA), cannabis is typically considered a form of agriculture in a similar manner to greenhouse horticulture, mushroom farms, etc.

Although cannabis was legalized federally, where and how cannabis should be permitted becomes the responsibility of single or lower tier levels of government. In the absence of federal legislation or provincial policy, municipalities are grappling with how to manage land use conflicts and other complexities associated with this use.

These proposed policy directions are considering cannabis strictly from a land use perspective, as cannabis sales are not within the Region's jurisdiction. Such land uses may be considered as agricultural or agriculturalrelated uses and permitted as of right within prime agricultural areas, however, they also pose unique challenges related to size and

scale of the processing operations, water usage and proximity to residential uses.

The Agriculture and Rural Discussion Paper asked question #6: "Is there criteria that should be considered when siting "new" types of agricultural-related and on-farm diversified uses?". Submissions were mostly related to cannabis and included concerns about:

- protecting the rural character from seeing a surplus of industrial style buildings on prime agricultural land;
- land use compatibility (e.g. light, odour, traffic and the perception of crime);
- capping building size given the extensive scale these operations may require;
- servicing needs/water availably (e.g. indoor growing facilities can be very high water users); and
- processing what is agricultural-related and what is large scale industrial/commercial. (The Guidelines on Permitted Uses in Ontario's Prime Agricultural Areas provide direction for how to differentiate between these two categories.)

To further understand this issue from a policy perspective, Regional staff consulted with OMAFRA who confirmed that cannabis cultivation is considered a form of agriculture (growing a crop). OMAFRA does not provide formal recommendations for mitigation but has observed that setback requirements (through implementing zoning by-laws) have been implemented at the single/lower tier municipal level in other areas of the province. Cannabis cultivation and on-site processing should be considered in accordance with provincial plans (e.g. Greenbelt Plan) and the Guidelines on Permitted Uses in Ontario's Prime Agricultural Areas. These documents guide the appropriate location for this use depending on the unique characteristics of each proposal.

It is also appropriate that large-scale cannabis processing facilities, which occupy large buildings and have functional characteristics similar to industrial operations with high water needs, should be located in Employment Areas.

In order to regulate the characteristics of these uses within agricultural areas, there are tools available to area municipalities (including zoning by-laws to regulate building heights and setbacks, site plan approval to regulate the character of buildings and the layout of the site, and nuisance by-laws that can regulate lighting, odour and related impacts).

Based on staff's review, there are no proposed policy directions related to cannabis cultivation and processing. However, the Region offers the following guidance:

- in the rural area, cannabis is subject to the same criteria as any other agriculture, agriculture-related, or on-farm diversified use;
- depending on scale, servicing requirements and land-use compatibility, the appropriate location for the use may be in a rural (Major Open Space Areas) or Employment Areas;

- high water uses/effluent generators should be on full municipal services; and
- OMAFRA Guidelines on Permitted Uses in Ontario's Prime Agricultural Areas should be consulted when determining the appropriate location for a proposal.

Rural Lot Creation

Durham's rural area supports a complex and dynamic network of agriculture, on-farm diversified, agriculture-related, and nonagricultural uses. Lot creation has a history of being a complex matter in Durham. In order to support the economic viability of the rural area, the Region strives to balance the needs of today's rural business and property owners, with the long-term goals for the land base.

From an agricultural industry perspective, lot creation allows landowners to:

- avoid tenant/landlord issues;
- expand the farm operation by using the revenue from the sale of a surplus dwelling to purchase land and/or equipment;
- allows for business, estate or retirement planning;
- provides non-farm housing options in the rural area; and
- for non-abutting surplus farm dwellings specifically, the restrictive zoning on the retained lands helps to moderate the cost of agricultural parcels.

From a land use planning perspective, the following represents some of the issues with the creation of new lots in the rural area:

- creation of vacant (potentially undersized) agricultural parcels, zoned to prohibit the construction of a dwelling in perpetuity;
- viability of the retained agricultural lands (especially if undersized) if farming trends change over time;
- lack of flexibility for future generations of farmers;
- fragmentation of the agricultural land base;
- Minimum Distance Separation (MDS) setback requirements may prohibit the expansion or construction of a livestock barn on the retained lands;
- potential for land use conflicts through the introduction of non-farm residents into the rural area; and
- for non-abutting surplus farm dwellings specifically, uncertainty around the longterm effectiveness of zoning retained parcels to restrict the construction of new residential dwellings.

Evidence suggests there is a need for the Region to continue to limit severances in rural areas:

- an assessment of existing lot sizes has shown significant fragmentation has already occurred across the Region; and
- data has shown a correlation between parcel size and how it is used. As parcel size increases, so does the percentage of parcels still being used for farming. On the other hand, as parcel size decreases, the number of properties being used for farming decreasing. This correlation demonstrates that smaller parcel sizes

are likely to be owned by or sold to non-farmers.

The Agriculture and Rural System Discussion Paper asked the following question (#8): "Should the ROP be more or less restrictive in terms of lot creation in the Rural Area? What criteria should be considered?". This topic received a range of responses, from those supporting more restrictive policies, to those who would like to see less restrictive lot creation policies. However, the majority appreciated the complex implications of permitting severances in the rural area and were therefore supportive of more restrictive lot creation policies. Some comments recommended the removal of the Regional Official Plan Amendment requirement for non-abutting scenarios; however, staff have determined this mechanism allows the Region to assess the appropriateness of these applications on a case-by-case basis.

Secondary Dwellings for Farm Help:

Secondary dwellings in the context of the Rural System refers to housing accommodation for farm help. The PPS definition for an agricultural use includes accommodation for full-time farm labour when the size and nature of the operation requires additional employment.

While the PPS permits accommodation for farm help, the OMAFRA's Guidelines on Permitted Uses outline a best practice of farmers to consider alternatives to building new, separate, permanent dwellings. Alternatives include a second unit within an existing building on the farm; a temporary structure, such as a trailer or other portable dwelling unit, or an existing dwelling on another parcel owned by the operator, whether on a farm, in a nearby settlement area, or on a rural lot.

59. Proposed Direction: Secondary Dwellings for Farm Help

- Clarify that the severance of secondary dwellings (originally constructed to accommodate farm help), regardless of the date they were established, shall be prohibited.
- 2. Clarify that secondary dwellings (for farm help) are no longer required to be temporary on the Oak Ridges Moraine.

On-Farm Diversified Uses:

Based on the PPS definition for an on-farm diversified use, a wide variety of uses may qualify, as long they meet the criteria described in OMAFRA's Guidelines on Permitted Uses in Ontario's Prime Agricultural Areas. Such uses include home occupations, home industries, agri-tourism uses, and uses that produce value-added agricultural products.

On-farm diversified uses are required to be secondary to the principal agricultural use of the property and limited in area. The Guidelines offer a recommended area calculation, including direction for these uses to be limited to no more than two per cent of the property, to a maximum of one hectare.

Severing agriculture-related uses has the potential to further fragment the agricultural land base. Background research, including an assessment of existing farm parcels, has shown a wide range of farm parcel sizes

already exists. There is insufficient justification to warrant the creation of more.

- 60. Proposed Direction: On-Farm Diversified Uses
- 1. Prohibit severances for agriculturerelated uses or on-farm diversified uses.

Parcels for Agricultural Uses:

An agricultural use includes the growing of crops; raising of livestock; raising of other animals; aquaculture; apiaries; agro-forestry; maple syrup production; and associated onfarm buildings and structures, including livestock facilities, manure storages, valueretaining facilities, and accommodation for full-time farm labour.

Due to the level of existing fragmentation in the rural area, large tracts of land should be protected. Research has shown a correlation between the size of the property and the likelihood it will remain owned and operated by a farmer. Smaller parcels are more likely to be purchased by non-farm residents.

61. Proposed Direction: Parcels for Agricultural Uses

- Continue to prohibit the creation of parcels of land for agricultural uses of less than 40 hectares.
- 2. Clarify that parcels on the Oak Ridges Moraine are subject to the same 40 hectare minimum severance requirements.

Abutting Surplus Farm Dwellings:

As noted above, lot creation in prime agricultural areas is discouraged and may only be permitted in limited circumstances. Subject to criteria, the severance of a residence surplus to a farming operation, as a result of farm consolidation, may be considered.

In Durham, when the parcels abut (i.e. touch/neighbour) one another, they are referred to as "abutting surplus farm dwelling severances" and considered by the Land Division Committee as an application for a lot line adjustment. The process does not result in the creation of a vacant lot or increase the number of lots. These applications also require an area municipal zoning by-law amendment to prohibit any further severances and/or the establishment of a new/additional residential dwelling. A Regional Official Plan Amendment is not required for these applications.

Figure 13 illustrates a common abutting surplus farm dwelling severance application. The applicant owns farm parcel 'B', which contains a farm dwelling and is acquiring farm parcel 'A', which also contains a farm dwelling. The farmer does not need both dwellings, rendering the second one "surplus" to their needs.

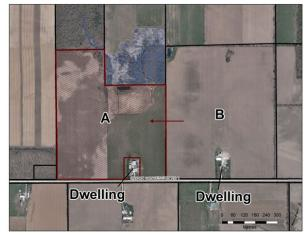


Figure 13: Abutting surplus farm dwelling severance.

62. Proposed Direction: Abutting Surplus Farm Dwellings

 Clarify that in circumstances where a farm operation owns two or more abutting farm parcels and are seeking a severance, they shall be required to merge (no net increase in the number of lots).

Non-Abutting Surplus Farm Dwellings:

In Durham, when the parcels do not abut (i.e. not touching or neighbouring one another), they are referred to as "non-abutting surplus farm dwelling severances" and considered by an amendment to the ROP. This application results in an increase in the number of total lots in the rural area, and also produces a vacant farm parcel which cannot have a dwelling on it in perpetuity.

Some area municipalities require a local official plan amendment for these proposals. A zoning bylaw amendment is also required to prohibit any further severances and the establishment of any new/additional residential dwelling. Figure 14 illustrates a common non-abutting surplus farm dwelling severance application. The applicant owns the "non-abutting" parcels outlined in yellow, many of which already contain dwellings. They are now acquiring the subject parcel (solid yellow), which also contains a dwelling. The farmer does not need this dwelling, rendering it "surplus" to their needs. The resulting parcel no longer contains a dwelling and will be zoned to prohibit one from being constructed in perpetuity.



Figure 14: Non-abutting surplus farm dwelling severance.

63. Proposed Direction: Non-Abutting Surplus Farm Dwellings

- Include the following additional conditions for approval of a non-abutting farm severance:
- a) the applicant is a bona-fide farmer;

- b) farm consolidation shall have been completed prior to the time of application;
- c) the maximum size of the surplus dwelling lot shall be the size required for private servicing, minimizing to the extent possible, the amount of land taken out of agricultural production;
- d) the shape and dimensions of the surplus farm dwelling lot shall:
- i.) not impede agricultural operations on the retained land; and
- ii.) generally not exceed a certain depth (i.e. 122 metres (400 feet)).
- e) to discourage fragmentation, a cumulative total of one severance is permitted for each lot. All consents granted on or after the approval of the first ROP (1978) are to be included in the calculation of the cumulative total.
- Investigate the delegation of planning approvals for non-abutting surplus farm dwelling severances to the Commissioner of Planning and Economic Development.
- 3. Add a definition for "bona-fide farmer" as noted in the Glossary (see Appendix A).

Regional Nodes

This policy is a historic carryover from Regional Official Plan Amendment (ROPA) 114. Prior to ROPA 114, the ROP contained urban and rural nodes, but through this ROPA 114 process urban nodes were removed, and the "Cullen Gardens" node was removed due to its closure. As a result, only two Regional Nodes remain, both of which are in the rural area. The current ROP continues to identify Regional Nodes at the Kirby Ski Area (now known as Brimacombe) and Mosport Park (now known as Canadian Tire Motorsport Park).

The Agriculture and Rural System Discussion Paper asked question #9: "Is there value in continuing to identify Regional nodes in the ROP? If so, what Regional Nodes, (or areas exhibiting these characteristics), should be considered?". Responses were focused on retaining the policy as written, with minor updates. Through ROPA 114, it was determined that no new nodes would be considered, that certain nodes would be removed (as noted above) and that the two remaining nodes were to be grandfathered. It was determined that urban nodes were not needed, as such uses were permitted in urban areas. Rural nodes were determined to cause concerns due to potential land use compatibility issues, as such it was determined that no new nodes be considered. Current proposed direction is consistent with that approach.

64. Proposed Direction: Regional Nodes

- 1. Update the names of the existing Regional Nodes.
- Clarify that existing Nodes will continue to be recognized, but that no new Regional Nodes will be introduced to the ROP.

Aggregate Resource Extraction Areas

Aggregate resources, such as sand, gravel, bedrock, and clay, are used for road building and construction. Durham contains significant aggregate resources with most aggregate resources concentrated in Uxbridge, Scugog, Brock, and north Clarington, coincident with the Oak Ridges Moraine.

Changes to this policy section are being proposed to conform with provincial plans. In addition, there were comments received through the Agriculture and Rural System and Environment and Greenlands System Discussion Papers, primarily related to the levy breakdown and rehabilitation plans. The Aggregate levy is a fee of 20.6 cents per tonne of material extracted which is paid by the aggregate operator to the Ontario Aggregate Resources Corporation, who then distribute the levy accordingly. Of this fee, 15 per cent is allocated to Durham Region as the upper-tier municipality. The fee is governed by Regulation 244/07 of the Aggregate Resources Act. Levies are dictated by the Aggregate Resources Act and fall outside the scope of Envision Durham.

The following changes to the PPS were examined as part of this review. Relevant changes related to PPS conformity were incorporated into proposed policy directions:

- identifying mineral aggregates, minerals and petroleum through official plan mapping;
- conserving mineral aggregate resources;
- rehabilitating aggregate extraction sites in agricultural areas;
- regulating of the depth of extraction;
- promoting accessory aggregate recycling facilities at extraction sites;
- encouraging comprehensive rehabilitation planning where there is a

concentration of mineral aggregate operations; and

 requiring rehabilitation to mitigate negative impacts to the extent possible.

In addition to changes to the PPS, the following changes were made to the Growth Plan as it relates to aggregate resources. Relevant changes related to Growth Plan conformity were incorporated into proposed policy directions:

- promotion of aggregate recycling and conservation;
- aggregate siting policies related to the new Growth Plan Natural Heritage System;
- requirement for an Agricultural Impact Assessment; and
- new rehabilitation standards.

Lastly, the following changes were made to the Greenbelt Plan as it relates to aggregate resources. Relevant changes related to Greenbelt Plan conformity were also incorporated into the following proposed policy directions:

- addition of an Agricultural Impact Assessment as a requirement for new applications; and
- increased rehabilitation standards, with a focus on agricultural rehabilitation.

Additionally, the Ontario Ministry of Natural Resources and Forestry has launched a website <u>Pits and Quarries Online</u>, which is a searchable database of aggregate licenses in the province. The database provides basic site information and a map with the licensed boundaries. Schedule E1 of the current ROP

presents the same information for licensed aggregate sites in the region.

- 65. Proposed Direction: Aggregate Resource Extraction Areas
- Identify mineral aggregates, minerals and petroleum resources through ROP mapping.
- 2. Require the conservation and recycling of mineral aggregate resources where feasible.
- 3. Enhance aggregate resource rehabilitation requirements, including that Agricultural Impact Assessments, to require rehabilitation back to an agricultural condition for sites in Prime Agricultural Areas and incorporating relevant Greenbelt Plan rehabilitation policies.
- Reference the new Pits and Quarries online resource in addition to identifying licensed aggregate sites within ROP mapping.



The ROP establishes a Greenlands System which makes up approximately 40 per cent of the region's land base, and weaves through both the Urban and Rural Systems. It contains areas with the highest concentrations of sensitive and/or significant natural features and functions, agricultural and rural lands. Policies of the Greenlands System aim to support environmental protection and conservation, major recreational uses, protection of waterfronts, and rural and agricultural uses.

The land use designations that make up the Greenlands System in the current ROP are:

- Major Open Space Areas: a continuous system of open space lands in the urban and rural areas that contain key natural heritage and hydrologic features, prime agricultural lands as well as lands of lesser agricultural significance.
- Oak Ridges Moraine Areas: an area of significant ecological and hydrological significance that provides for clean and abundant water resources, diverse plant and animal habitat, an attractive landscape and prime agricultural areas and aggregate resources. Development on the Oak Ridges Moraine is governed by the Oak Ridges Moraine Conservation Plan.
- Waterfront Areas: includes the waterfronts of Lake Ontario, Lake Simcoe and Lake Scugog which are intended to be used for outdoor recreation and

function to protect significant natural areas.

- Tourist Activity/Recreation Nodes: specific nodes along the above noted "Waterfront Areas" that are identified as important to recreation and tourism and are permitted to develop in this regard.
- Open Space Linkages: areas that provide for the migration of flora and fauna, as well as pedestrians between components of the Greenlands System.
- Waterfront Linkages: are routes adjacent to large facilities that connect the public to the waterfront.

To implement provincial direction to establish a regional natural heritage system and agricultural system mapping into the ROP, the Greenlands System designations noted above are being examined and updated. This chapter provides initial proposed policy directions for a protected Greenlands System structure and policy framework.

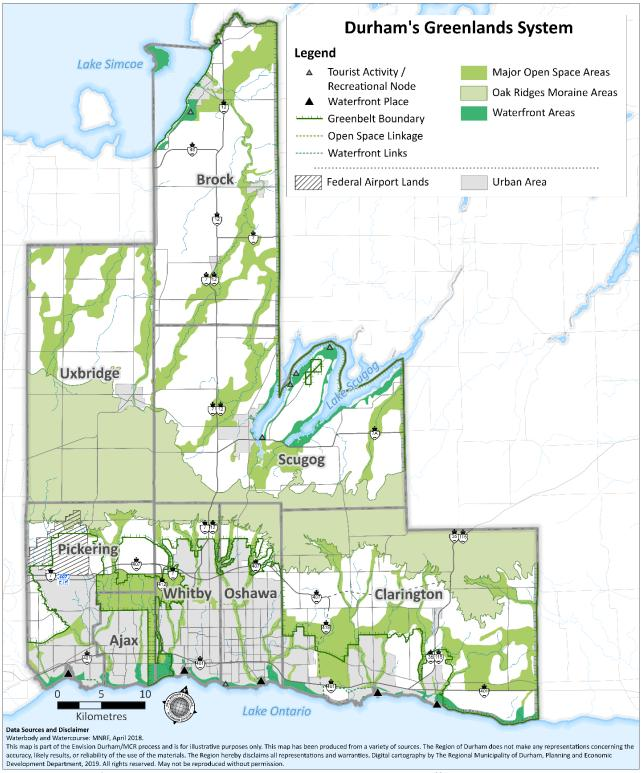


Figure 15: Durham's existing Greenlands System as designated in the Regional Official Plan.

Goals for a Protected Greenlands System

The current ROP includes two policy sections that apply to the natural environment:

- Section 2: Environment outlines basic directions for the natural, built, and cultural environments in the region; and
- Section 10: Greenlands System identifies the structural components and associated policies of the Greenlands System, including specific policies for key natural heritage features and areas.

Existing Environment goals focus on preservation, conservation and enhancement of the natural environment, minimizing pollution of air, water and land resources and community planning that preserves cultural heritage resources and enhances public health and safety. Greenlands System goals speak to establishing a Greenlands System, protecting significant habitats, providing for recreational opportunities and protecting the Oak Ridges Moraine and the region's waterfronts. Merging key components of these two sections into one chapter in the new ROP, reinforces the strategic direction of a "Protected Greenlands System". This approach is intended to improve navigation of the ROP and highlight the natural environment as a critical component of the regional structure.

Question #1 from the Environment and Greenlands Discussion Paper asked, "Are the current goals for the Environment and Greenlands System still relevant/appropriate?". Responses indicate that the existing goals are still appropriate with suggestions to add themes of restoration, climate change, ecological goods and services, and no net loss. Under the new ROP framework, many of the existing goals will be retained as objectives, and the additional themes identified through feedback will be integrated into subsections of the Protected Greenlands System chapter.

The following overarching goals are intended to support a Protected Greenlands System for the region.

66. Proposed Direction: Goals for a Protected Greenlands System

That the existing Environment and Greenlands System goals be replaced with the following:

- Establish a protected Greenlands System that conserves, protects and enhances water and land resources for present and future generations.
- 2. Protect, restore and enhance an interconnected Natural Heritage System and Water Resources System across the region.

Traditional Ecological Knowledge

In recent years, Traditional Ecological Knowledge (TEK) has served as a key source of information for understanding the impacts of a changing climate. Research suggests that the recognition of Indigenous, local, and traditional knowledge systems has improved management of ecosystems, natural

resources, and biodiversity.⁹ The notion of incorporating TEK into the land use decisions serves to add an extra social dimension to planning from a socio-ecological perspective, and its recognition by municipalities within policy development processes is growing in prominence.¹⁰ TEK is defined as knowledge and values which have been acquired through experience, observation, from the land or from spiritual teachings, and handed down from one generation to another.¹¹

Question #6 of the Environment and Greenlands Discussion Paper asked, "How can the ROP support the consideration of Traditional Ecological Knowledge in land use decisions?". Responses showed strong support for TEK policies in the ROP related to consultation with Indigenous communities and incorporating Indigenous history and knowledge into the decision-making process for natural heritage planning.

Provincial direction does not require the incorporation of policies on TEK but does require coordination with Indigenous communities to ensure meaningful opportunities for engagement in the planning process. The current ROP does not currently address TEK or Indigenous engagement, however proposed policy directions include Indigenous consultation as a key objective (see Public Consultation and Engagement section). In addition to general engagement policies, there is an opportunity to introduce policy language to acknowledge TEK in developing our understanding on the importance of achieving a protected Greenlands System that includes indigenous knowledge.

Other jurisdictions have incorporated policy language that ties Indigenous engagement with archaeological resources. Regional staff are developing updated cultural heritage and archaeological resources direction that will be included in the new ROP.

67. Proposed Direction: Traditional Ecological Knowledge

- Encourage consideration of Indigenous history and presence in the design of communities in the review of development applications.
- Recognize Traditional Ecological Knowledge as a key input in understanding sites and ecological features and in assessing cumulative impacts through the review of secondary plans and development applications.
- Add a definition for "Traditional Ecological Knowledge" as noted in the Glossary (see Appendix A).

Natural Heritage System

The PPS requires the establishment of a natural heritage system (NHS) that includes

⁹ Markkula, I., Turunen, M. T., and Kantola, S. (2019). Traditional and local knowledge in land use planning: insights into the use of the Akwé: Kon Guidelines in Eanodat, Finnish Sápmi. Ecology and Society, Mar 2019, Vol. 24, No. 1. Resilience Alliance. <https://www.jstor.org/stable/26796911>

¹⁰ Ibid.

¹¹ Deh Cho Land Use Planning Committee, Northwest Territories (2003). Traditional Knowledge Policy. <http://reviewboard.ca/upload/ref_library/Dehcho_tk _policy.pdf>

key natural heritage features and areas and the connections between them. In addition to satisfying provincial conformity requirements, a systems-based approach reflects best practices in natural heritage planning because it recognizes the critical role that linkages between features play in establishing and maintaining ecological integrity.

The current ROP employs a features-based approach to protecting the natural environment. Current ROP policies recognize that connections between features are important, and policy protections are provided at the features level. A Regional NHS is in the process of being studied, that once completed is intended to be included in the new ROP.

Most area municipalities in the region have established their own NHS. In some cases, they have adopted conservation authority systems datasets, while others have refined their own system - based on both the conservation authority systems and/or utilizing their own, additional data sources. Recognizing the two-tier municipal system in Durham, discussion guestion #14 of the **Environment and Greenlands Discussion** Paper asked, "How should the Region best protect the natural heritage system, features and areas in the ROP (overlay, designation, level of detail)?". Responses to this question were clear in their support for a systemsbased approach, but less definitive about whether this system should be administered as an overlay to another land use designation, or land use designation in itself.

The Region is proposing a that the Natural Heritage Systems be included as an "overlay"

to the underlying land use designation comprised of the Greenbelt NHS and Natural Core and Natural Linkage Areas of the ORMCP and would apply outside of the urban area boundary. Within the urban area boundary, a combination of conservation authority, area municipal and updated features mapping would be used. This approach meets the requirements of provincial planning direction and continues to maintain strong protections for key natural heritage features and areas across the region while allowing for further refinement at the area municipal level or as detailed studies are conducted for individual sites.

Natural heritage features and areas play a significant role in the region's ability to mitigate, adapt and build resiliency to the impacts of climate change. For example, they act as carbon sinks, improve air quality and reduce the urban heat island effect. Therefore, it is critical to utilize best practices for their protection, enhancement and restoration, including establishing a connected NHS. Protection, enhancement and restoration of the regional NHS will be a fundamental element of the new ROP.

The Region's NHS will not exist in isolation. Rather, it will be a component of a wider provincial system of greenspaces and features. As such, the ROP should consider external connections such as those between the regional NHS and the NHS of adjacent municipalities and the regional NHS at the boundaries of urban and rural areas to ensure that those connections make sense and support the objectives of the ROP. These proposed connections to the NHS will be supported by an edge mapping review.

Systems-based ROP mapping will be developed and refined through 2021 that will include the proposed NHS, Agricultural System and Water Resource System, for inclusion in the draft ROP.

68. Proposed Direction: Natural Heritage System

- Establish a regional NHS overlay as a component of the protected Greenlands System mapping.
- Add language that permits the NHS to be updated to reflect minor changes, as a result of the newest and best available data, at the date of consolidation without an update to the ROP.
- 3. That an NHS policy section be added to the ROP that includes:
- a) objectives to promote a systems-based approach to protecting the natural environment, achieve no net loss and to protect, enhance and restore features and areas and their ecological functions;
- a policy to bring existing identified linkages, including "Open Space Linkages" and "Waterfront Links" and future linkages and enhancement areas identified through watershed plans and/or area municipal assessments into the regional NHS;
- a policy to consider cross-jurisdictional relationships and impacts on the regional NHS and recognize the importance and intent of external connections, such as Urban River Valleys within the Greenbelt Plan; and

- a policy to support the completion of climate vulnerability assessments to identify areas of the regional NHS with the greatest vulnerability to the impacts of climate change and outline suggested enhancements and/or restoration needed to mitigate these impacts.
- Require area municipalities to develop an NHS and/or refine their existing NHS policies and mapping, including the identification of enhancement areas and linkages as necessary.

Open Space Linkages and Waterfront Links

The current Schedule A of the ROP identifies two Open Space Linkages:

- Pickering north of Finch Avenue, generally between Pickering Town Townline and Whites Road; and
- Whitby/Oshawa north of Taunton Road, generally between Thickson Road and Oshawa Creek.

Schedule A also identifies three Waterfront Links:

- Pickering abutting the north perimeter of the Pickering Nuclear Generating Station;
- Oshawa connecting the Oshawa Creek with Harmony Creek, north of the Port of Oshawa; and
- Clarington abutting the north perimeter of both the Darlington Nuclear Generating Station and St. Mary's Cement.

Open Space Linkage policies are intended to provide connections within the Greenlands System and direct area municipalities to detail linkage locations, features and policies in their official plans. Waterfront Links do not have associated policies in the ROP and have not been adopted by the area municipalities. Instead, area municipalities focus on mapping and policy direction for Waterfront Areas.

Discussion question #10 of the Environment and Greenlands Discussion Paper asked, "Should Open Space Linkages and Waterfront Links continue to be identified in the ROP? If so, what additional areas should be identified and how could the policies associated with these areas be enhanced?". Responses generally showed support for retaining linkages to contribute to wildlife habitat and movement and to connect the NHS. Establishing linkages more broadly as a component of the NHS, noted above, and including supportive policies will strengthen the identification and protections for these connections across the region.

Key Natural Heritage and Key Hydrologic Features

The current ROP includes policies to protect key natural heritage and hydrologic features by restricting development and site alteration within and adjacent to these features, unless there are no negative impacts to the feature and its ecological function. General updates to these policies are required to reflect conformity with provincial plans including:

- exceptions for habitat of endangered and threatened species;
- exceptions for agricultural uses, agricultural-related uses and on-farm diversified uses;
- prohibition of stormwater management systems;
- Growth Plan exceptions for building/structure expansions and largescale development; and
- changes to terminology and definitions, including Habitat of Endangered and Threatened Species.

Regional staff use key natural heritage and key hydrologic features mapping as a screening tool for development applications. An Environment Impact Study (EIS) is required when development or site alteration is proposed within or in proximity to these features. Data gaps and inconsistencies have been identified in the region's existing features mapping. Updates are currently underway, in consultation with the conservation authorities.

The current ROP contains a specific woodlands policy section that identifies a 30 per cent woodland cover¹² target and suggest a woodlands inventory, tree planting and stewardship programs as ways to protect and enhance woodlands in the region. The

¹² Woodland cover is comprised of treed areas, woodlots and forested areas. This is different from tree canopy cover, which is comprised of tree

branches, stems and leaves/needles when looking at the ground from above.

region currently has approximately 25.8 per cent woodland coverage.

In order to enhance the resilience of ecological features, improve resiliency, mitigate the urban heat island effect and help reduce the region's climate footprint, it is appropriate that the target be further strengthened by proposing a higher cover target, integrating findings from the Significant Woodlands Study (currently underway) and recognizing regional and local woodlands by-laws.

The Significant Woodlands Study will establish criteria for identifying which woodlands in the region are "significant" and therefore subject to specific policy protections and will also update the region's existing woodlands mapping. This exercise will ensure the region's woodlands are accurately identified and protected as part of development review.

In addition to woodlands, examples from other jurisdictions identify wetlands with separate, specific policies due to their important natural heritage and hydrologic functions and social and economic benefits. Wetlands also act as significant carbon sinks, contributing to climate change mitigation. To acknowledge their critical role as part of the regional NHS, the ROP could include more specific policies related to wetlands. Some municipalities have included a goal of no net loss of wetlands, which the Region should also consider. No net loss is achieved by both protecting wetlands from development and degradation and restoring them through local initiatives and ecosystem compensation.

Two questions related to natural heritage features were asked as part of the Environment and Greenlands Discussion Paper: question #11 asked "How can the Region best support the protection and enhancement of significant woodlands in Durham?" and question #12 asked "Should there be targets included in the ROP for other natural heritage and hydrologic features in addition to woodlands?". Responses to these questions confirmed the significance of woodlands and wetlands to the ecological health of the natural system and highlighted a general desire to see targets established for other features, especially wetlands.

69. Proposed Direction: Key Natural Heritage and Key Hydrologic Features

- Update the key natural heritage features and key hydrologic features mapping to reflect the most recent data from a variety of sources including, but not limited to the province (i.e. Ministry of Natural Resources and Forestry), conservation authorities and area municipalities. These revisions should be accompanied by policy language to permit ongoing updates to this mapping without a Regional Official Plan Amendment.
- That criteria for identifying significant woodlands and woodlands mapping be included in the ROP. Criteria and mapping are being developed through a Significant Woodlands Study, currently underway.
- 3. That the existing woodlands cover target be examined based on the findings of the Significant Woodlands Study.

- Encourage area municipalities to develop tree/woodland conservation by-laws for woodlands not covered by the regional by-law (woodlands less than one hectare in size).
- Continue to encourage area municipalities to develop Urban Tree Strategies and investigate the opportunity to complete a regional Forest Management Plan (also see Healthy Communities - Tree Canopy section).
- 6. Encourage the use of native species for tree planting initiatives.
- 7. Recognize the role of protecting and enhancing features as a means to increasing carbon sequestration.
- That wetland mapping be established in the ROP and that policy language be added that sets a target of no net loss of wetland function and area and that promotes wetland restoration through regional, area municipal, conservation authority and other agency initiatives and ecosystem compensation.

Vegetation Protection Zones

The land adjacent to natural heritage features supports the ecological functions of that feature and of the NHS. The PPS requires that development and site alteration not be permitted in lands adjacent to natural heritage features and areas unless there are no negative impacts on the feature or its ecological functions. To achieve no negative impact, it is important that the ROP not only protect features, but also identify and protect buffers around them. While the PPS refers to these as "adjacent areas," the ORMCP, Greenbelt Plan and Lake Simcoe Protection Plan refer to them as vegetation protection zones. Existing policies in the ROP implement provincial direction by generally prohibiting development or site alteration in vegetation protection zones.

Minimum vegetation protection zones are established for key natural heritage features within areas governed by the provincial plans (Greenbelt, Oak Ridges Moraine, Lake Simcoe watershed). Outside of these provincial plan areas, many area municipalities have undertaken the analysis to establish minimum vegetation protection zones into their NHS. At the regional level, current practice is to determine the required vegetation protection zone of an ecological feature through the completion and review of an Environmental Impact Study as part of a development application.

Discussion question #13 of the Environment and Greenlands Discussion Paper asked, "Should the Region include more detailed policies prescribing minimum vegetation protection zones (where they are not otherwise prescribed by provincial policy)?". Responses were mixed, with some suggesting the region determine minimums to ensure consistency, while others prefer that area municipalities continue to establish minimums.

One suggestion highlighted the potential to require a 30-metre buffer for features along the boundary of the regional NHS, based on the findings of the Carruthers Creek Watershed Plan. 30-metres is suggested because it is consistent with standard vegetation protection zone policies in the Growth Plan, Greenbelt Plan, ORMCP and Lake Simcoe Protection Plan and is also

reflected in many area municipal official plans. Determinations will be made through the NHS mapping exercise.

70. Proposed Direction: Vegetation Protection Zones

 Require that minimum vegetation protection zones be established within area municipal official plans and that such vegetation protection zones be established through appropriate studies such as secondary plans, watershed plans or Environmental Impact Studies.

Water Resources

Existing policies in the ROP provide a sound policy framework for the region's key hydrologic features by supporting water conservation measures, discouraging alterations to watercourses and requiring stormwater management, erosion and sediment control plans. These policies and others work together to protect the quality and quantity of water in the region. Key updates to the provincial plans related to water resources include identification of a water resources system (WRS)¹³ and associated policies for hydrologic areas; new policies to more comprehensively address watershed planning and water conservation; and integrating climate change considerations. In addition to implementing these provincial plan requirements, the ROP will also implement relevant policies from the Lake Simcoe Protection Plan and applicable source protection plans.

While the Environment and Greenlands discussion paper did not ask a specific question related to water resources, general comments received suggest that the ROP should recognize that the NHS and water resources system are interconnected.

Identifying a Water Resources System:

Key hydrologic features in the region are mapped together with key natural heritage features. This mapping is reflective of the features-based approach that the ROP currently employs. Updates to the PPS require that municipalities identify the components of the water resources system in policy and mapping. The new ROP will adopt this systems-based approach.

Updates to underlying hydrological features mapping will include:

- updates to mapping for wetlands, permanent and intermittent springs, lakes and littoral zones and other key hydrologic features;
- delineation of significant groundwater recharge areas, highly vulnerable aquifers and significant surface water contribution areas; and
- implementation of the Lake Simcoe Protection Plan, and source protection mapping requirements.

including shoreline areas, which are necessary for the ecological and hydrological integrity of the watershed.

¹³ The water resources system is comprised of ground water features, hydrologic functions, natural heritage features and areas, and surface water features

The water resources system, including key hydrologic features and areas at the regional scale, will be developed and refined as a component of the systems-based ROP mapping through 2021 for inclusion in the draft ROP.

71. Proposed Direction: Identifying a Water Resources System

- That a water resources system be established in the ROP that includes ground and surface water features and areas, the Lake Simcoe watershed boundary and former Lake Iroquois Shoreline. Key hydrologic areas include significant groundwater recharge areas, highly vulnerable aquifers and significant surface water contribution areas.
- Add policy language that provides for the protection, improvement and restoration of hydrologic functions of key hydrologic areas.
- Recognize the former Lake Iroquois Shoreline as an area of hydrological significance and include policy language that encourages area municipalities to include policies that seek to protect, enhance and/or restore the shoreline's key natural heritage and hydrologic features and areas as part of area municipal official plans.

Watershed Planning:

The goal of watershed planning is to provide a framework that includes goals, objectives, targets and management recommendations to protect, enhance and restore watersheds so that they are healthy and resilient. The current ROP recognizes watershed plans as an effective planning tool in protecting natural resources and supports the preparation, update and implementation of watershed plans. The majority of the region is covered by watershed plans, many of which are in the process of being updated.

New direction within the provincial land use plans includes enhanced requirements for municipalities to complete watershed plans, or equivalent studies. These requirements include, for example, ensuring watershed planning is undertaken to support comprehensive, integrated and long-term planning and new requirements to consider climate change impacts at the watershed scale.

In 2018, the province released draft watershed planning guidance to support the implementation of this strengthened policy approach. As this guidance has yet to be finalized, the region will continue to monitor its progress and will implement policies as required.

72. Proposed Direction: Watershed Planning

- Include a map that illustrates watershed plan boundaries and conservation authority boundaries as an Appendix to the new ROP and allow updates to this map without a Regional Official Plan Amendment.
- Ensure conservation authorities, area municipalities and other stakeholders consider the following, in priority order, while preparing and updating watershed plans:
- a) climate change and the effects of severe weather events;

- b) targets and goals of the Great Lakes Protection Act and Strategy; and
- c) cross jurisdictional and cross-watershed impacts.
- Require that watershed plans and updates include information and management recommendations that:
- a) inform water resources identification;
- support the long-term protection, enhancement and/or restoration of water quality and quantity;
- enable informed decisions on locations for future growth;
- provide recommendations that support planning for water, wastewater and stormwater infrastructure; and
- e) protect the region's key natural heritage and key hydrologic features, areas and functions.

Lake Simcoe Protection Plan

The Lake Simcoe watershed contains significant natural, urban and agricultural systems, including portions of the Oak Ridges Moraine and the Greenbelt. It also holds provincially-significant wetlands, woodlands and prime agricultural areas.

The Lake Simcoe Protection Plan (LSPP), was released on June 2, 2009, and is a provincial plan that sets policies that are intended to protect the Lake Simcoe watershed. It is a watershed-based plan, established to improve water quality, protect the watershed's natural heritage resources and manage the effects of climate change and invasive species. The Lake Simcoe Protection Act requires municipalities to bring their official plans into conformity with the LSPP.

In 2011, to assist in determining how the ROP should be amended to implement the LSPP, a discussion paper was prepared and endorsed by the Planning and Economic Development Committee (Report #2011-P-76). The findings of the paper confirm that the ROP already contains sound policy to protect the Lake Simcoe watershed. Policies introduced through Amendment 114 to the ROP in 2006, addressing the PPS and Greenbelt Plan, achieved similar policies. However, it also suggests that there are aspects of the LSPP that need to be addressed in the ROP.

The following recommendations from the 2011 LSPP Discussion Paper will be implemented in the ROP, with the understanding that further amendments may be required based on the province's 10-year review of the LSPP (currently underway):

73. Proposed Direction: Lake Simcoe Protection Plan

- 1. Add the Lake Simcoe Watershed Boundary to relevant ROP maps.
- Ensure growth management policies, such as future urban area boundary expansion criteria, address the requirements of the Lake Simcoe Protection Plan (LSPP).
- Restrict the establishment of new municipal sewage treatment plants in the Lake Simcoe watershed to a new plant that is intended to replace an existing plant or a new plant that will provide sewage services to existing development that is on partial services or where

existing private sewage systems are failing.

- Provide policy direction to the area municipalities to include policies within their official plans to reduce stormwater runoff volume and pollutant loadings within Designated Urban Areas in the Lake Simcoe watershed, in accordance with the LSPP.
- 5. Encourage that any new private sewage system be located more than 100 metres from the Lake Simcoe Shoreline, other lakes or any permanent streams within the Lake Simcoe watershed. If such systems must locate within 100 metres of these areas, they will only be permitted in accordance with the LSPP.
- Require that an application to establish or expand a major recreational use within the Lake Simcoe watershed be accompanied by a recreational water use plan in accordance with the LSPP and include a definition of recreational water use plan in the ROP.
- Enhance restrictions to development within vegetation protection zones along the Lake Simcoe shoreline, including:
- adding a 30-metre vegetation protection zone for Shoreline Residential areas along the Lake Simcoe shoreline; and
- adding a 100-metre vegetation protection zone along the Lake Simcoe shoreline for areas outside of Urban Areas and Rural Settlements.
- 8. Require that for lands within 240-metres of the Lake Simcoe shoreline, an Environmental Impact Study ensures that

development or site alteration maintains, enhances or restores functional wildlife movement corridors between key natural heritage features key hydrologic features and the shoreline.

 Add a new policy that allows for the continuation of existing uses in place prior to June 2, 2009 in the Lake Simcoe watershed.

Source Protection

In 2006, the province passed the Clean Water Act, legislation designed to help communities protect the sources of their drinking water. The Clean Water Act was in response to the contamination of a municipal well in Walkerton in 2000. Under the Act, Source Protection Areas and Source Protection Regions were established across Ontario based on the watershed boundaries of the province's 36 Conservation Authorities. Each region has a Source Protection Committee responsible for undertaking a technical assessment of municipal water sources to identify potential vulnerabilities, and for developing a source protection plan. These plans set out specific requirements that regulate activities within identified vulnerable areas to protect the quality and quantity of drinking water. Vulnerable areas are:

- Wellhead Protection Areas (WHPA) (denoted as WHPA-A, B, C, D, and E);
- Intake Protection Zones (IPZ) (denoted as IPZ 1 and 2);
- Significant Groundwater Recharge Areas; and
- Highly Vulnerable Aquifers.

The current ROP sets out policies for the protection of the quality and quantity of water and identifies wellhead protection areas and areas of high aquifer vulnerability, based on direction from the Oak Ridges Moraine Conservation Plan. The ROP does not identify or provide policy direction for vulnerable areas defined in the Clean Water Act that are regulated through source protection plans.

Source protection plans require that municipalities implement source protection policies into their official plans at the time of the next official plan review. As such, these proposed directions represent how the ROP must change to conform to the four source protection plans applicable to the region:

- the Trent Source Protection Plan;
- the Ganaraska Source Protection Plan;
- the South Georgian Bay Lake Simcoe Source Protection Plan (SGBLS); and
- the Credit Valley, Toronto and Region and Central Lake Ontario (CTC) Source Protection Plan.

Some area municipalities have either completed, or are in the process of completing, amendments to their official plans to implement specific source protection policies that apply in their jurisdictions.

74. Proposed Direction: Source Protection

 Establish mapping for the boundaries of source protection plans and vulnerable areas including Intake Protection Zones (IPZs) and Wellhead Protection Areas (WHPAs).

- 2. Rename the current Wellhead Protection Areas section of the ROP to Source Protection, with policy language added to identify the requirements of the Clean Water Act, 2006 and the four source protection plans that apply to Durham.
- Require planning decisions to conform to the policies of the relevant source protection plan for Planning Act Applications submitted on or after the effective date of the applicable source protection plan.
- Add the following Restricted Land Uses to the current classification of land uses that may be prohibited or restricted in the ROP:
- a) the application and storage of agricultural source material;
- b) the application, handing or storage of non-agricultural source material, commercial fertilizer or pesticides;
- c) the handling or storage of road salt;
- d) the storage of snow;
- e) the handling or storage of fuel, dense non-aqueous phase liquid, or an organic solvent;
- f) the use of land as livestock grazing or pasturing land an outdoor confinement yard or farmyard;
- g) the establishment, operation or maintenance of a waste disposal site that does not require approval under the Environmental Protection Act or the Ontario Water Resources Act;
- h) the management of runoff that contains chemicals used in the de-icing of aircraft; and

- i) an activity that reduces the recharge of an aquifer.
- Require a Section 59 notice¹⁴ from the Risk Management Official (RMO) for proposals that include restricted land uses.
- Prohibit high risk land uses, as defined in the current ROP Schedule E – Table E5, within the Beaverton IPZ-1.
- Protect WHPAs with the highest vulnerability (i.e. a vulnerability score of 10) by ensuring that:
- a) existing and future uses connect to municipal sanitary sewers, where feasible;
- new development and lot creation, where dependent on private onsite sewage systems, meets the requirements of the Ontario Building Code, provincial and regional standards;
- c) large septic systems be prohibited unless compliant with the applicable source protection plan; and
- consideration be given to the impact of road salt for development that includes impervious surfaces. Considerations may also include the promotion of innovative techniques and technologies and training in the effects of oversalting for service providers.

- 8. Add policies specific to the Credit Valley, Toronto and Region and Central Lake Ontario (CTC) source protection area to:
- a) require new development to proceed by way of site plan control to ensure that the location of on-site sewage systems and replacement beds for vacant lots within WHPA-A and WHPA-B with a vulnerability score of 10 do not become a significant drinking water threat;
- b) address parking lot prohibitions within WHPA-A; and
- address salt management plans for new roads and parking lots within WHPA-B with a vulnerability score of 10.
- Generally prohibit stormwater management facilities within WHPAs with a vulnerability score of 10 and the Beaverton IPZ-1 and require sanitary sewers and related pipes to locate outside of these areas.
- Prohibit the establishment of sewage storage and treatment facilities, including associated discharge (lagoons) within WHPAs with a vulnerability score of eight to 10 and those activities plus industrial effluent discharges from Beaverton IPZ-1, unless compliant with the applicable source protection plan.
- Add policies to address water quantity threats within wellhead protection area (quantity 1/quantity 2) that include requirements for settlement area boundary expansions, water balance

¹⁴ A Section 59 Notice is a written notice from the RMO that is required prior to approval of any Building Permit, Planning Act or Condominium Act application.

studies, Permits to Take Water and best management practices for low impact development.

12. Add definitions for "significant groundwater recharge areas", "highly vulnerable aquifers", "intake protection zones", "wellhead protection areas", "risk management official", "prescribed drinking water threats", "designated vulnerable area", "vulnerability score" and "agricultural source material" as noted in the Glossary (see Appendix A).

Natural Hazards

Flooding, erosion, slope failures and dynamic beaches have the potential to cause significant harm to public health and safety when people and property locate in areas where these natural processes occur. Provincial policy requires that development generally be directed away from these areas and current ROP policies conform with this direction.

Climate change has the capacity to increase the rate and severity of natural hazards, so provincial policies require municipalities to consider these impacts when managing natural hazards. ROP natural hazards policies should be strengthened to fill this gap.

In addition, general feedback on the Environment and Greenlands Discussion Paper was received that highlights the need for focused policies on shoreline management and flooding and erosion hazards, land securement initiatives for hazard lands and enhancing environmental protections in these areas to mitigate the impacts of climate change.

75. Proposed Direction: Natural Hazards

- 1. Include a new Natural and Human-made Hazards policy section in the ROP.
- 2. Confirm that the Region will work with area municipalities and conservation authorities to develop and implement strategies to address the impacts of climate change on natural hazards.
- Recognize the importance of protecting, restoring and enhancing the natural environment in the management of natural hazards.
- Include policies that direct development outside shoreline areas impacted by flooding, erosion and dynamic beach hazards.
- 5. Encourage the transfer of hazard lands to public agencies.
- Add definitions for "dynamic beach hazard" and "erosion hazard" as noted in the Glossary (see Appendix A).

Shoreline Hazards:

76. Proposed Direction: Shoreline Hazards

 Include policies to reinforce best practices in shoreline management such as those identified in established shoreline management plans.

Wildland Fire

Hazardous forest types for wildland fire have been brought into provincial policy as a potential risk to public health and safety. Development must be directed outside of these areas unless the risk is mitigated in accordance with wildland fire assessment and mitigation standards. The Ministry of Natural Resources and Forestry has provided broad-level mapping to identify hazardous forest types for wildland fire across the province. They have also developed a Wildland Fire Risk Assessment and Mitigation Reference Manual that outlines assessment and mitigation standards and provides policy guidance for site assessments and potential mapping refinements.

Discussion question #15 of the Environment and Greenlands Discussion Paper posed the question, "How should the ROP address the issue of wildland fire?". Responses included a desire for the ROP to recognize wildland fire as a risk to public health and safety, protect the NHS from development to mitigate this risk and implement local mitigation measures.

77. Proposed Direction: Wildland Fire

- Include policies to direct development outside of hazardous sites and areas considered unsafe due to hazardous forest types for wildland fire.
- Require consideration of hazardous forest types for wildland fire in an Environmental Impact Study when development is proposed in or adjacent to areas at risk for wildland fire, as determined by mapping from the Ministry of Natural Resources and Forestry. Direct area municipalities to refine generalized provincial mapping based on local data, where available, and

other criteria suggested by provincial guidance materials.

- Direct area municipalities to include policies to require wildfire risk assessments and mitigation, where applicable within their official plans and zoning by-laws.
- Add definitions for "hazardous forest types for wildland fire" and "wildland assessment and mitigation standards" as noted in the Glossary (see Appendix A).

Open Space Areas and Greenbelt Urban River Valleys

The ROP currently includes a Major Open Space Areas (MOSA) designation that is integrated with both the Urban and Rural Systems. The MOSA designation, outside of the urban area boundary, permits agricultural, agricultural-related and on-farm diversified uses and reflects lands containing natural heritage and hydrologic features and rural lands.¹⁵ MOSA within urban areas generally consists of areas that make up urban river valleys, connecting the Greenbelt with Lake Ontario and other areas with significant natural features.

Much of the MOSA designation outside of urban areas has been identified as prime agricultural or candidate agricultural land in the Provincial Agricultural System mapping (also see Provincial Agricultural System section). As a result, it is anticipated that the amount of land designated as Prime

¹⁵ Lands that are outside of settlement areas and outside of prime agricultural areas.

Agricultural Area with be increased in the ROP.

Discussion question #8 in the Environment and Greenlands Discussion Paper asked, "Are there additional factors the Region should take into account when re-considering the Major Open Space Areas designations?". Responses highlighted that land for parks and recreation should be protected and indicated a desire for existing permitted uses to be allowed to continue and a clear policy framework for the Agricultural System and Greenlands System.

The 2005 Greenbelt Plan identified external river valley connections. Many of these areas are now designated as Urban River Valleys and subject to policies of the Greenbelt Plan, 2017. This designation applies only to publicly owned lands within the main corridors of river valleys connecting the Greenbelt to Lake Ontario and inland lakes. Permitted uses within these areas continue to be governed by the applicable policies of regional and area municipal official plans, only if those policies are in keeping with the policies of the Greenbelt Plan. The intent of Urban River Valleys policies in the Greenbelt Plan are to promote stewardship, remediation, parks and trails and maintenance and enhancement of ecological features and functions.

Existing MOSA policies in the ROP provide direction in much the same way as Urban River Valleys policies in the Greenbelt Plan. In the urban area, the Greenbelt Urban River Valleys designation generally overlaps with the current ROP MOSA designation in the urban area (except for a few areas that will require refinement). Refinement of the Open Space Areas designation and inclusion of Urban River Valleys will be addressed through the establishment of a regional NHS and implementation of the provincial agricultural system.

78. Proposed Direction: Open Space Areas and Greenbelt Urban River Valleys

- Establish a Regional Natural Heritage System as an "overlay" to the Open Space Areas and Greenbelt Urban River Valley designations, the detailed boundaries or descriptions of which would be detailed through area municipal official plan updates or through more detailed area specific studies, as applicable.
- Add associated NHS policies into the ROP that will apply to areas with features, particularly along creek valleys (also see Natural Heritage System section).
- Within the urban area boundary, establish Open Space Areas and include mapping for Greenbelt Urban River Valleys that considers the boundaries of adjacent designations.
- Include policies to reflect that the predominant use of land within the proposed Open Space Areas designation will be conservation and environmental protection, with major recreational, kennels and landscape industry uses encouraged to locate within Rural Lands.
- Portions of the proposed Open Space Areas designation that include lands under public ownership will be subject to the Urban River Valleys policies of the Greenbelt Plan.

 Privately owned lands within the Greenbelt Urban River Valleys portion of the proposed Open Space Areas designation will be subject to the policies of the ROP, including NHS policies.

Oak Ridges Moraine Areas

The Oak Ridges Moraine Conservation Plan (ORMCP) was introduced in 2002 to provide land use and resource management direction for the Oak Ridges Moraine. As part of the coordinated provincial plans review, the ORMCP was updated in 2017. Updates included minimal policy and terminology changes to ensure consistency with the other provincial plans. To achieve conformity, the ROP will reflect new policy directions in the ORMCP by:

- recognizing the ORM and ORMCP for their role in climate change adaptation and mitigation;
- adding policies related to best management practices for excess soil;
- adding policies that facilitate the coordination of infrastructure planning with land use planning.
- adding policies to prohibit waste disposal sites and soil conditioning sites within the Natural Core Area, Natural Linkage Area, key natural heritage features, key hydrologic features and their vegetation protection zones; and
- adding policies to support agricultural systems planning by:
- a) implementing the provincial agricultural system and providing for a range of on-farm diversified uses;

- expanding exemptions for agricultural uses;
- c) outlining when Agricultural Impact
 Assessments (AIA) are required; and
- d) protecting agricultural uses from the impacts of non-agricultural uses.

Waterfront Areas

Waterfront Areas in Durham include areas along the shorelines of Lake Ontario, Lake Simcoe and Lake Scugog and are meant to be areas for outdoor recreation that also focus on natural heritage protection.

Provincial policy requires the protection of waterfront areas for their natural heritage and hydrological value and recreational and tourism opportunities (including trails). The Growth Plan also directs municipalities to develop a public open space system along shoreline areas. Although current ROP policy generally satisfy these directions, it is appropriate that the ROP address policies in the Growth Plan and the Great Lakes Strategy that speak to restoration of habitat and ecological features in coastal areas.

Area municipal official plans already have robust policies related to waterfront areas. Most area municipal official plans capture and expand on ROP policies. The wide adoption of policies, significant amount of parks and trails, and development of waterfront master plans in some municipalities illustrates that the Waterfront Areas designation is a priority for both the region and area municipalities and should not be significantly altered.

79. Proposed Direction: Waterfront Areas

 Ensure that policies providing for the protection, restoration and enhancement of ecological features along the waterfront continues through the review of development applications, Environmental Impact Studies, planning documents, management plans and related initiatives for Waterfront Areas.

Tourist Activity/Recreation Nodes

Tourist Activity/Recreational Nodes are identified in the ROP with symbols that denote the locations of these uses. However, there is little supportive policy direction, beyond the intention that these places develop as locations for tourism.

All but one of these Tourist

Activity/Recreational Nodes are within the current Waterfront Areas designation which allows for appropriate development and emphasizes these areas as intended for recreational uses.

Discussion question #9 of the Environment and Greenlands Discussion Paper asked, "Do you feel that a separate Tourist Activity/Recreational Node designation is necessary in the ROP? If so, do you feel the policies should be enhanced or revised?". Responses to this question were mixed. Some were supportive of retaining and even expanding the designation, while others questioned the need to identify Tourist Activity/Recreational Nodes.

As discussed earlier, proposed directions for the Prosperous Economy section of the ROP continue to emphasize the importance of tourism. It is suggested that for simplicity, it is not necessary that a separate Tourist Activity/Recreational Node overlay or designation be included in the ROP as the Waterfront Areas designation would provide the necessary policy permissions for such uses to continue or expand. Such locations could continue to develop as sites for tourism consistent with the intent of the Waterfront Areas as meant for outdoor recreation, supported through Economic Development policies of the new ROP, and more specific policy direction at the area municipal level.

80. Proposed Direction: Tourist Activity/Recreation Nodes

 That Tourist Activity/Recreational Nodes continue to be supported through Regional and area municipal economic development and tourism initiatives, as well as within Waterfront Area policies where applicable, without the need to explicitly identify each location within the new ROP.

Environmental Stewardship

Environmental stewardship refers to the actions taken by individuals and groups to protect, care for and responsibly use the environment to support environmental or social outcomes.¹⁶

Over 80 per cent of the region is located within the Greenbelt, which includes various

¹⁶ Bennett, Whitty, Finkbeiner et al., 2018.

natural and hydrological features and agricultural areas. There is value in acknowledging the ecological goods and services that these areas provide and the role that environmental stewardship plays in protecting, enhancing and restoring these areas.

The current ROP includes encouraging policies on stewardship as a key direction and includes policies on ecological integrity that support the protection and enhancement of the natural environment across various sections. Special attention is paid to the ecological integrity of the Oak Ridges Moraine. There is an opportunity to enhance these policies to ensure conformity with provincial planning direction by demonstrating the connection between environmental stewardship and ecological integrity, aligning with best practices, and acknowledging the economic and cultural benefits of the ecological resources and features within the region.

Discussion question #7 of the Environment and Greenlands System Discussion Paper asked "How can the ROP best support environmental stewardship efforts in Durham? It further asked if there are other examples of best practices?". Responses to this question and general responses to the Climate Change and Sustainability Discussion Paper indicate strong support for ROP policies that encourage and promote environmental stewardship programming. This support can include the incentivization of stewardship activities across various areas including urban forestry and tree planting, habitat protection, invasive species management, farmland restoration and wetland restoration, among others.

The principle of good stewardship, in partnership with area municipalities, conservation authorities and other agencies and residents supports a current key ROP objective to protect, enhance and restore the region's natural environment for the ecological goods and services that it provides. Proposed policy directions strengthen this approach.

81. Proposed Direction: Environmental Stewardship

- 1. Establish Environmental Stewardship objectives that:
- a) seek to protect, enhance and restore the ecological integrity of the Greenlands System and its natural heritage features and functions;
- acknowledge the ecological goods and services provided by the natural environment foster healthy and complete communities, improve quality of life, and support tourism in the region; and
- c) recognize that the agricultural land base contributes to food production, and that the provision, protection and enhancement of agricultural resources contributes to the provision of ecological goods and services.
- Support working with area municipalities and conservation authorities through education, stewardship initiatives and promotion on the value of ecological goods and services that result from natural heritage conservation.
- 3. Encourage partnerships with area municipalities, conservation authorities,

the province and other agencies to promote environmental stewardship.

- Encourage the Region to seek funding sources to support the securement of natural areas in accordance with a set of land securement objectives.
- 5. Encourage area municipal official plans to include environmental stewardship policies.
- 6. Support ecosystem compensation (see Ecosystem Compensation section).
- Manage the establishment and spread of invasive species (also see Invasive Species Management section).
- Support increasing public awareness, stewardship and maintenance on the value of the ecological integrity of water resources, in partnership with area municipalities, conservation authorities and other organizations.
- Encourage the stewardship of natural features as part of trail building and maintenance.
- 10. Add definitions for "ecological integrity" and "ecological goods and services" as noted in the Glossary (see Appendix A).

Ecosystem Compensation

There may be some cases where the removal of natural features is best addressed through ecosystem compensation, where the approach is to replace natural features and ecological functions lost.¹⁷

The current ROP does not directly address the principle of ecosystem compensation outside of aggregate resource extraction areas. Some area municipalities have incorporated comprehensive policies on the preservation, replacement and compensation for natural features. Similarly, some conservation authorities have prepared detailed guidelines to administer the implementation of ecosystem compensation.

Discussion question #5 of the Environment and Greenlands Discussion Paper asked, "Should policies regarding ecosystem compensation and valuation be included in the ROP through Envision Durham? If so, are there examples of best practices?". Responses voiced strong support for the establishment of policies that address ecosystem compensation, with a specific emphasis on preservation as the first step with removal/replacement only if necessary. Financial compensation has been identified as a last resort, and only if other approaches have been exhausted. Feedback also suggested that the EIS should remain the primary vehicle for implementing ecosystem compensation.

82. Proposed Direction: Ecosystem Compensation

 Add a policy that allows ecosystem compensation only as a last resort, when mitigation and avoidance are not possible.

¹⁷ Toronto and Region Conservation Authority (TRCA).Guideline for Determining Ecosystem Compensation.2018.

- Add a policy that confirms that the Environmental Impact Study (EIS) is the vehicle to address the potential to protect, enhance or restore environmental features and functions, and only where such restoration is not feasible as determined by an EIS and as deemed appropriate by the region, the applicable area municipality, conservation authority and other approval agencies, allow for the compensation of such features and functions that includes financial mechanisms.
- Require replacement with non-invasive, native species of vegetation or compensation where unavoidable, for all healthy vegetation to be removed as part of new development.
- Add a definition for "ecosystem compensation" as noted in the Glossary (see Appendix A).

Invasive Species Management

Invasive species pose a significant threat to the ecological health of the natural system in various ways:

- aquatic invasive plants impact recreational activities, displace native vegetation, slow down water flow, and alter oxygen levels;
- invasive fish and invertebrates compete with native species for food, alter food webs, destroy habitat and prey on native fish eggs and larvae;

- forest pests degrade the quality of wood, destroy wildlife habitat and recreational/cultural value; and
- terrestrial plants grow quickly and crowd out native species.¹⁸

Common examples of invasive species in the region include phragmites, dog straggling vine and emerald ash borer. Through collaborative efforts, the province, Region, conservation authorities and area municipalities are working to address the management of these and other invasive species.

Provincial plans acknowledge the importance of protecting land, biodiversity, natural features and resources for the long-term quality of life, economic prosperity, environmental health and ecological integrity of the province. A component of this is the inclusion of natural self-sustaining vegetation within vegetation protection zones, Natural Core and Natural Linkage Areas of the Oak Ridges Moraine and conservation areas.

The Invasive Species Act and the Ontario Invasive Species Strategic Plan identify invasive species and highlight the need for a coordinated approach to mitigate existing invasive species and prevent the introduction and spread of new populations. The Invasive Species Strategic Plan provides specific actions and tactics to help prevent new invasive species from arriving and surviving in the province, detect and respond rapidly to the presence of new invaders, and effectively manage the spread of existing invasive species to reduce their harmful impacts on

¹⁸ Ontario's Invading Species Awareness Program.

the environment. It also identifies the inclusion of policies in official plans as a key tactic for prevention and mitigation of invasive species.

Discussion question #2 of the Environment and Greenlands Discussion Paper asked, "How can the ROP be revised to further help address the issue of invasive species?". Responses to this question unanimously suggest that goals and policies should be included in the ROP to support invasive species management and the use of native species.

83. Proposed Direction: Invasive Species Management

- Establish an Invasive Species Management subsection as a component of the Protected Greenlands System chapter with objectives that:
- a) highlight that invasive species management is a key consideration in the protection of our natural environment;
- b) indicate that the management of invasive species represents an important consideration in climate change mitigation and adaptation strategies; and
- acknowledge that collaborative effort is required amongst the region, area municipalities, conservation authorities, provincial agencies and other organizations in carrying out invasive species management.
- 2. Require invasive species management plans and the provision of appropriate vegetation protection zones, revegetated

with natural, self-sustaining vegetation for all proposed developments adjacent to key natural heritage features.

- Require new development and redevelopment to incorporate native and drought tolerant vegetation.
- 4. Require that native plantings be provided on Regionally owned land and rights-ofway, as opportunities arise.
- Support the establishment of a regionwide Invasive Species Management Plan, in partnership with area municipalities and conservation authorities.
- Require area municipalities to include policies to manage non-native invasive species and discourage the planting of these species in new developments within area municipal official plans.
- Encourage ongoing monitoring and reporting of initiatives for managing invasive species being undertaken by area municipalities and conservation authorities.
- 8. Add definitions for "invasive species" and "natural self-sustaining vegetation" as noted in the Glossary (see Appendix A).

Excess Soil Management

As part of long-term planning for growth and development within the GGH, the Province introduced policy directions that require municipalities to support on-site and local reuse of excess soil, while also protecting human health and the environment. Ontario Regulation 406/19: On-Site and Excess Soil Management established rules for when excess soil is not a waste and outlines soil quality standards for beneficial reuse. This

regulation has a staggered implementation date, beginning January 2021. To support the regulation, the Province has also developed associated best management practices for excess soil management through an Excess Soil Management Policy Framework guidance document.

Excess soil is a multi-faceted issue with implications for the Urban System, Agricultural System, Transportation System and Greenlands System. It is most often referenced in relation to the potential environmental impacts of fill processing and placement. For this reason, it is being considered within the Protected Greenlands System chapter of the ROP.

Beyond conformity with provincial planning direction, responses to question #3 of the Environment and Greenlands Discussion Paper, "How can the Region best effectively support local implementation of excess soil policies?" indicate a desire for the region to provide more direction for area municipalities on excess soil management, develop consistent standards or guidelines with locational criteria, and consider regional operations as generators of fill.

84. Proposed Direction: Excess Soil Management

- 1. That an Excess Soil Management section be established in the ROP that would:
- a) Encourage on-site and local reuse of excess soil and encourage soil conservation through the use of low impact development and planting new and protecting existing trees and vegetation.

- Encourage soil processing facilities to locate close to soil reuse sites, areas where proposed development is concentrated and along higher order roads subject to the approval of the applicable municipality.
- c) Require that excess soil placement at receiving sites be required to demonstrate that the activity will not have a negative impact on existing land uses, the natural environment, surrounding land uses and cultural heritage resources through measures such as screening, appropriate buffers and setbacks, and containment management.
- Require the submission of a Soil Management Plan as a complete application requirement for new development.
- Promoting consideration of best management practices for excess soil in Regional operations.
- f) Support the establishment of excess soil management guidelines that would outline requirements of a soil management plan and identify locational criteria for receiving sites.
- g) Provide direction to the area municipalities to:
- include policies within their official plans that reflect best management practices for excess soil management provided by the province;
- ii.) determine appropriate locations for excess soil storage and processing

sites through their official plans and zoning by-laws; and

- iii.) require site plan approval for all new or expanding soil storage or processing sites.
- 2. Encourage area municipalities to update their fill and site alteration by-laws so that they apply to conservation authority regulated areas in accordance with the Municipal Act.
- 3. Add a definition for "excess soil" as noted in the Glossary (see Appendix A).

Septage

When septic tanks are pumped out, the raw, untreated waste material ("septage") is taken away by truck for disposal. Disposal sometimes occurs by way of mechanical spreading on rural sites. The spreading of septage is a use that is permitted by provincial policy, subject to provincial approval. The Province regulates these operations through the Environmental Compliance Approval (ECA) application review process. Since the Region is not the approval authority for ECAs, it may provide comment on the application, but does not have the authority to either "approve" or "refuse" such applications. Under the Environmental Protection Act, septage is considered a waste. As noted earlier, the definition of "landfill" in the ROP does not specifically address the spreading of septage. Raw, untreated septage spreading poses the potential for impacts on groundwater, surface water runoff as well as odour impacts.

However, bio-solids¹⁹, which may also be applied in agricultural operations, differs from septage, as biosolids have been processed in municipal wastewater treatment plants.

Discussion question #4 of the Environment and Greenlands Discussion Paper asked, "Should the Region include policies in the ROP restricting or limiting the land application of septage?". Comments received ranged from a desire to prohibit these sites entirely to suggested restrictions related to key hydrological areas. Additional responses noted that prohibitions may conflict with provincial policy.

Proposed directions related to "waste management" suggest aligning the waste management definition in the Environmental Protection Act with the current "landfill" definition in the ROP. Given that septage spreading meets the definition of a waste disposal site it would not be subject to a

¹⁹ Sewage biosolids are created when municipal wastewater treatment facilities separate municipal wastewater (water from sewage systems, road drains, etc.) into liquid (clean water that can be discharged to a nearby stream or river) and the leftover solids. Solids go through an additional treatment process to reduce the presence of potentially harmful micro-organisms and potential causes of odour. The final treated

materials are sewage biosolids. Sewage biosolids that do not exceed the regulatory limits for contaminants, pathogens and odour can be applied to farmland as a non-agricultural source material (OMAFRA. Sewage Biosolids – Managing Urban Nutrients Responsibly for Crop Production.

<http://www.omafra.gov.on.ca/english/nm/nasm/info /brochure.htm>).

ROPA, but rather regulated by the Province via an ECA.

Environmental Noise

Environmental noise is known as an accumulation of noise pollution that occurs outdoors and is frequently described as "unwanted sound". Common sources of noise pollution include transportation noise generated by freeways, arterial roads, airplane traffic and railways; heating, ventilation, and air conditioning (HVAC) equipment on top of commercial, industrial and institutional buildings; and loading bays.

To protect people and the environment from adverse noise pollution, the Ministry of the Environment, Conservation and Parks (MECP) created the Environmental Noise for Stationary and Transportation Sources – Approval and Planning document (Publication NPC-300). Municipalities use these guidelines to evaluate new development proposals to ensure that the use will not create adverse noise pollution to the surrounding uses, and that the proposed use will not be impacted by the existing noise sources in the area.

The current ROP contains environmental noise policies that require development to consider noise impacts and prepare vehicular noise studies if within 300 metres of an arterial road. These policies also encourage non-traditional noise attenuation measures such as innovative designs, berms and orientation of higher density developments. Other municipalities outline additional criteria for when a noise study or acoustical audit is required. While feedback on environmental noise policies was not specifically solicited as part of the Environment and Greenlands Discussion Paper, general comments received suggest that the Region consider green infrastructure as an alternative noise attenuation measure and expand the criteria used to determine if a noise study is required.

As Durham continues to grow, there are many ways that noise can affect development proposals. As a result, the approach the Region uses to request a noise study should also continue to evolve.

85. Proposed Direction: Environmental Noise

- Encourage green infrastructure and passive noise attenuation measures in place of acoustical fencing and other traditional noise attenuation measures, where feasible and appropriate.
- Expand the criteria for when a noise study is required as part of a complete application including when noise sensitive development is proposed near a:
- a) Rapid Transit Spine;
- b) railway line, including existing or planned commuter rail;
- c) freeway; and
- d) mineral aggregate operation.

Environmental Assessments

An Environmental Assessment (EA) is a decision-making process used by both the government and private sector to analyze the

potential effects of certain activities on the human and natural environment.

In Ontario, this process is legislated by the Environmental Assessment Act and its regulations. The purpose of this Act is to provide for the protection, conservation and wise management of Ontario's environment. It is intended to minimize or avoid adverse environmental effects before they occur and incorporate environmental factors into decision-making.

The Environmental Assessment Act applies to enterprises, activities, proposals, plans and programs by provincial ministries, municipalities and public bodies covered by the Act, such as conservation authorities, and Metrolinx, as well as private sector projects, where applicable.

The current ROP contains comprehensive policies to ensure EAs are completed for energy, transportation and other infrastructure projects. To achieve conformity with updates to the provincial plans, the new ROP will:

- add policy language to clarify that development and site alteration are prohibited within key natural heritage features and key hydrologic features and adjacent lands, unless an EIS shows no negative impacts or if authorized through an EA;
- encourage a coordinated response between the region and area municipalities to renewable energy proposals under the Environmental Assessment Act; and

- add policy language to clarify when EAs are required including:
 - Within the Greenlands System, for infrastructure required to service the community; and
 - For all transportation infrastructure and utilities permitted in the Oak Ridges Moraine and Greenbelt.

Connected Transportation System

In the current ROP, the Transportation System is structured around several designations applicable to roads, transit and goods movement in Schedule C (Transportation System maps) and Schedule E – Table E7 (Arterial Road Criteria). These designations are supported by various policies in the Transportation System chapter that describe Road Network and Design; Transportation Demand Management, Transit Priority Network, Regional Cycling Plan, Goods Movement, Mitigating Community and Environmental Impacts and considerations for area municipal official plans.

The current ROP designates four types of roads, namely:

- Existing and future Freeways;
- Type A Arterials;
- Type B Arterials; and
- Type C Arterials.

This functional hierarchy is focused on the movement of higher vehicular traffic volumes at the top end over longer distances (Freeways), while the arterials also carry through movements of vehicles, but become increasingly focused on land access and increasing levels of community trips along with having lower volumes. It also recognizes the role of collectors and local roads designated in area municipal official plans, as part of the overall road network. The Arterial Road Criteria, which comprise almost all Regional roads as well as major roads under area municipal jurisdiction, contain design and functional specifications for each arterial class. The classification system for arterial roads is clear, concise and consistent with accepted Transportation Association of Canada and Institute of Transportation Engineers best practices, based on a road classification review that was completed as part of the Region's Arterial Corridor Guidelines (2007).

In December 2017, the Durham Transportation Master Plan (TMP), was completed. The Durham TMP is a strategic planning study that defines the policies, programs and infrastructure modifications needed to manage anticipated transportation demand to the year 2031 and beyond. The Durham TMP supports the growth forecasted in the ROP through a multi-modal approach, including walking, cycling, public transit, autos and goods movement. There are recommended actions in the Durham TMP for the Region to implement, and some of these pertain to the ROP.

A few actions recommended by the Durham TMP pertained to recommended additions, changes and deletions to the road, transit and goods movement networks designated in the ROP in Schedule C – Transportation System, and associated policy updates. In July 2018, Amendment #171 to the ROP came into effect, which implemented a number of these key network recommendations from the Durham TMP. Other actions from the Durham TMP that had implications on ROP policies, such as those related to land use designations and development review requirements, are now being addressed through Envision Durham.

This chapter provides initial proposed policy directions for a connected Transportation System structure and policy framework.

Goals for a Connected Transportation System

The current ROP contains four broad goals for the Transportation System. These goals are intended to work together to ensure the Region's system:

- provides an integrated, safe, efficient and reliable experience for all users and modes;
- offers a variety of mobility choices;
- supports retention of existing businesses and attracting new investment and economic activity; and
- supports sustainable transportation initiatives.

Provincial plans contain a policy framework that seeks to better integrate transportation planning with land use planning. To achieve this, investment in transit infrastructure is identified as a priority to create opportunities for intensification of existing urban areas in key nodes that benefit from higher levels of existing and planned transit service. Provincial plans also speak to creating a multi-modal transportation system that increases the share of trips made by transit and active transportation across the GGH. Optimizing the use of existing infrastructure and maximizes the benefits of investments in future infrastructure where necessary is also supported in these plans.

The Transportation System Discussion Paper asked several questions that echoed several

recommended Actions from the Durham TMP, and were consistent with provincial plan policies, towards updating the goals for the Region's Transportation System. Key questions that helped inform updated Regional goals for transportation included topics such as:

- planning considerations for transitsupportive development;
- planning for all road users, as part of a complete streets approach;
- protection of arterial road right-of-way needs from a multi-modal perspective;
- expanding the importance of tripreduction and non-auto modes through Transportation Demand Management (TDM) measures;
- addressing freight and goods movement; and
- supporting emerging technologies that are changing the way residents are making daily trips.

Responses to the questions indicated that there was general support for emphasizing the role of transit in land use planning, creating higher priority for transit and active transportation modes, support for new transit and active transportation infrastructure, and clearer policies to implement transit-supportive development including focusing their application in key areas where Transit Oriented Development (TOD) should occur.

86. Proposed Direction: Goals for a Connected Transportation System

That the existing goals for the Transportation System be replaced with the following:

- Provide a connected Transportation System that is integrated, safe, efficient, reliable and fiscally sustainable to meet existing and future needs of the region's residents and businesses.
- 2. Strategically invest in the Transportation System by providing a variety of low carbon mobility choices for residents of all ages and abilities.
- Design and construct transportation infrastructure to reduce greenhouse gas (GHG) emissions from the Transportation System and avoid, minimize or mitigate negative impacts on the natural environment.
- Facilitate the movement of people and goods through a complete streets approach to accommodate all modes of transportation and strengthen the interdependency between transportation and land use.

There are other questions and themes in the Transportation System Discussion Paper, as well as other discussion papers, that touched on planning considerations towards a Connected Transportation System. These include the need for protecting the natural environment, including policies related to EA processes for transportation infrastructure, addressing and mitigating climate change impacts, being age-friendly, long-term protection of corridors for roads, transit and active transportation facilities, supporting economic development and growth opportunities, including intensification, and updating planning policies related to ports and airports. These serve to frame the overall goals for the Transportation System, creating a potential framework for developing objectives to help articulate the goals and direct specific policies that will be developed in the new ROP.

Transit Oriented Development

The development of Transit Oriented Development (TOD) policies in Major Transit Station Areas (MTSAs) surrounding the existing and planned GO Stations on the GO Lakeshore East rail line and extension to Bowmanville has been presented under separate cover. The MTSA Proposed Policy Directions were presented to the Planning and Economic Development Committee in December 2020 and presented policy proposals for review and comment.

The policy for TOD in MTSAs will address provincial conformity (PPS and Growth Plan) requirements. In addition, the 2041 Metrolinx Regional Transportation Plan (RTP) identifies the importance of "first mile/last mile" solutions to enhance and prioritize pedestrian access to and from MTSAs. It also recommends strengthening policies to support transit connections to frequent rapid transit networks, and highlighting specific areas for intensification and development to promote TOD through increased density and mixed uses.

To effectively respond to Metrolinx investments in Durham on the GO Lakeshore East rail line and future extension to Bowmanville, and the Metrolinx Transit

Oriented Communities strategy,²⁰ Regional Council established a Rapid Transit and TOD Office (Report #2019-COW-26). The Office is promoting and helping to implement future developments including high density, compact communities in proximity to the existing and planned GO stations on the GO Lakeshore East line and includes an integrated mix of uses such as office, residential, retail and community uses that support transit ridership. The Office also serves to promote transit infrastructure on the Highway 2 and Simcoe Street Rapid Transit Spines, such as the Durham-Scarborough Bus Rapid Transit (BRT) and the Simcoe Street Transit Priority Pilot Study.

Outside of MTSAs TOD policies are applicable to the other SGAs, located along routes where planned Higher Order Transit services are designated in the ROP.²¹ The SGAs consist of Urban Growth Centres, Regional Centres and Regional Corridors (see Figure 16). These existing designations in the ROP, including density requirements and where delineated boundaries should be applied, are being reviewed as part of the Growth Management Study, as described in the Vibrant Urban System chapter.

In order to ensure the Region achieves its objectives and is consistent with provincial direction of TOD policy, policies at the provincial, regional and local levels have been reviewed related to transit-supportive development. Transit-supportive and TOD are similar concepts, but there is a distinction in terms of how the terminology is typically applied, including for the purposes of this policy review. Areas where a broader suite of transit-supportive design and planning measures for compact, mixed use development are applied and tailored to the level of existing or planned Higher Order Transit service is considered TOD. General transit-supportive policies to improve "first mile/last mile" access to transit can be applied throughout the urban area.

Proposed policy directions for transitsupportive development have been informed by key recommendations in the Durham TMP, which directed staff to develop a TOD guidelines document and checklist, and a corresponding strategy with enabling policies in the ROP (Actions #3, #4 and #5). They seek to put the actions in the TMP into practice at a regional planning level.

²⁰ Metrolinx's Transit Oriented Communities strategy uses the opportunity to leverage the Province's investment in transit infrastructure for new and existing transit stations, and work with third parties to reduce the costs to taxpayers. It seeks to increase transit ridership and reduce traffic congestion, increase housing supply and jobs with access to transit, catalyze complete communities based on good planning principles, and create positive value capture for the Province to maximize transit investment while reducing taxpayer burden.

²¹ Higher Order Transit corridors in the Regional Official Plan, for the purposes of this review, are the combination of Rapid Transit Spine, High Frequency Transit Network and, of course, Commuter Rail designations. In the case of Commuter Rail, MTSAs are identified at the existing and future GO Stations along the GO Lakeshore East line. It is designated as a Priority Transit Corridor for the existing portion, and the extension is designated as a Committed GO Transit Rail Extension.

The current ROP does identify support for TOD for some areas. Specifically, current policy 11.3.18 indicates that higher density and mixed use should be applied to areas adjacent to Transportation Hubs, Commuter Stations and Transit Spines. The current ROP also promotes the provision of facilities and amenities which support non-auto modes of transportation. These include bus shelters, active transportation facilities. It also promotes good urban design considerations such as the siting and orientation of buildings that are street facing to reduce walking distances to transit services, while supporting limitations on surface parking and encouraging the redevelopment of existing surface parking areas. While the MTSA

Proposed Policy Directions will update TODrelated measures around the existing and planned stations along the GO Lakeshore East rail line and its extension, it is appropriate that this approach apply to other SGAs as well.

The inclusion of TOD policies in the new ROP will enable the Region to strengthen the relationship between transportation and land use by achieving its density targets for SGAs while supporting use of Higher Order Transit. TOD policies help ensure that the design principles outlined below are applied consistently within the Regional Centres and Regional Corridor SGA designations served by the planned Higher Order Transit network.

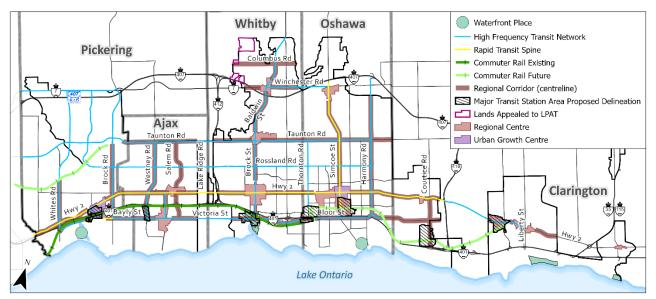


Figure 16: MTSAs and Other SGAs in the Context of the Higher Order Transit Network.

Proposed directions for transit-supportive policies are divided into three general categories: TOD that supports MTSAs, TOD that supports the other SGAs along Higher Order Transit, and transit-supportive policies that are applied to the remaining designated urban area.

Transit Oriented Development in MTSAs:

For TOD that supports MTSAs, the proposed policy direction is as follows:

87. Proposed Direction: Transit Oriented Development in MTSAs

 Refer to the <u>Major Transit Station Areas</u> <u>Proposed Policy Directions</u>, dated December 1, 2020.

Transit Oriented Development in SGAs:

For TOD that supports SGAs that are not MTSAs (i.e. Urban Growth Centres, Regional Centres and Regional Corridors), the proposed policy directions are as follows:

88. Proposed Direction: Transit Oriented Development in SGAs

- Incorporate TOD strategies in the development approvals process by creating and applying a TOD guideline and checklist to be used for reviewing development applications in areas within SGAs connected by Higher Order Transit corridors.
- Ensure that the transportation network is designed and planned to support sustainable and multi-modal transportation options of walking, cycling

and the use of transit and supports mixed-use development.

- Design arterial roads in SGAs, through a complete streets approach, to help control traffic speeds while promoting safe, attractive environments for active transportation.
- 4. Include policies to ensure that in Regional Centres, measures on arterial roads such as reduced geometric design standards, enhanced streetscaping, maintaining and encouraging on-street parking in historic downtowns and on Type C Arterials, more frequent intersections and controlled pedestrian crossings are encouraged, and will be updated through refinements to the Arterial Road Criteria (currently in Schedule E, Table E7).
- Encourage measures to create enhanced streetscaping, separate pedestrian and cycling facilities, and more frequent controlled pedestrian crossings in Regional Corridors corresponding to Rapid Transit Spines (sections of Highway 2 and Simcoe Street).
- Include provisions for alternative development standards to support TOD, including reduced minimum parking requirements and the establishment of maximum parking requirements for both privately initiated development applications and area municipal zoning by-laws, be encouraged in SGAs and tailored to the level of transit service proposed.
- Collaborate with area municipalities to guide the implementation of TOD, recognizing the contribution of area municipal official plans and secondary

plans in developing these types of policies in SGAs.

Transit-Supportive Development:

For the urban area in general, the following are proposed directions to make development more transit-supportive:

89. Proposed Direction: Transit-Supportive Development

- Recognize and update existing transitsupportive policies in the ROP, such as policies 11.3.19 and 11.3.20 that address development adjacent to Higher Order Transit routes outside of MTSAs and SGAs.
- Enhance transit-supportive policies in the ROP applying to the overall Urban System (Section 8) to reflect provincial policy updates (PPS, Growth Plan) and best practices.
- 3. Provide for transit-supportive urban design and an improved active transportation network, wherein 80 per cent of residents and workers in the urban area are within a reasonable walking distance to the nearest transit stop (400 metres, representing a fiveminute walk).

Commuter Stations

The current Commuter Station and Transportation Hub designations, and the addition of a Transit Hub designation, were reviewed for the following reasons:

 Action #13 in the Durham TMP entails identifying transit station and terminal needs, including needs for upgrades to existing facilities and physical footprint and operational parameters for future facilities, as early as possible in the planning process to enable protection of land and permit long-term financial planning; and

 Discussion question #6 in the Transportation System Discussion Paper was intended to solicit feedback on Action #13 in the Durham TMP: "Do you support a new Transit Hub designation and policies as part of the ROP?".

Through the policy review, it was determined that the introduction of a new Transit Hub designation could not be done in isolation and would need to be integrated with a review of the Commuter Station and Transportation Hub designations.

In the current ROP's Transit Priority Network map (currently Schedule C, Map C2), Commuter Stations and Transportation Hubs are designated on the Commuter Rail line corresponding to the existing GO Lakeshore East rail service and its future extension to Bowmanville. In the Growth Plan, the existing GO Lakeshore East line is designated as a Priority Transit Corridor, and the future extension to Bowmanville is designated as a Committed GO Transit Rail Extension. MTSAs are being delineated around existing and future GO Stations on the GO Lakeshore East line to Bowmanville through the Growth Management Study component of Envision Durham.

The original Durham TMP (2005) differentiated Transportation Hubs from Commuter Stations, with the intention that

the Transportation Hubs would have greater importance as travel destinations, transfer points for different transit services (e.g., GO Bus and Durham Region Transit), than Commuter Stations. These recommendations from the TMP were integrated into the ROP through Regional Official Plan Amendment 114 in 2008. In the context of the GO Lakeshore East rail line and planning for MTSAs, all Commuter Stations function in a similar manner.

The Pickering, Central Oshawa and Bowmanville GO stations are designated as Transportation Hubs rather than Commuter Stations in the current ROP. Further, there is a Transportation Hub designated at the future Highway 407/Simcoe Street Transitway station. It is the only Commuter Station or Transportation Hub designation that does not correspond to an existing or future GO Station.

Besides the Highway 407/Simcoe Street location, the other Transportation Hubs do not differ significantly from the other GO Stations designated as Commuter Stations on the GO Lakeshore East line, based on the Transportation Hub description in the ROP (policy 11.3.18 f)). This policy describes Transportation Hubs as being places that are "major travel destinations and facilitate transfers between different modes of travel or between transit services." In essence, this is what any Commuter Station (GO Station) does or is planned to do. Policy 11.3.18 does not include a specific description for Commuter Station, but it is referenced in the Commuter Rail description as "transfer points to other transit services and transportation modes."

There are other important transit terminals or station locations, both existing and planned outside of GO Stations such as the existing Ontario Tech/Durham College North Campus Terminal, Oshawa Centre Terminal or future Baldwin Street Park and Ride, that are not recognized in the current ROP. These locations are identified in area municipal official plans or by Durham Region Transit (DRT) service plans and reflected in the current Durham TMP. The Durham TMP also identifies existing and future commuter lots, some of which correspond to DRT transit terminal or station locations or the planned 407 Transitway stations while others do not. The appropriateness of designating Transit Hubs on the Transit Priority Network map for some or all these facilities was part of this review from a ROP perspective.

The 407 Transitway is a planned rapid transit facility that will parallel the 407 Express Toll Route (ETR) and Highway 407 (south side) from Burlington to Highway 35/115. It also includes Highway 412 between Highway 407 and Dundas Street (west side), and Highway 418 between Highway 407 and Regional Highway 2 (west side). The right-of-way needs for the 407 Transitway facility and commuter station locations, as part of the overall highway right-of-way, were identified by the Ministry of Transportation, Ontario (MTO) through the 407 East Individual EA and Preliminary Design Study to protect for its future implementation. These lands include the future BRT facility on its own right-of-way parallel to the highway, commuter stations and maintenance facilities. MTO has completed EA studies for the 407 Transitway, including the Kennedy Road to Brock Road section along 407 ETR in Pickering (2016).

Recognizing that the 407 Transitway is a longterm plan, the proposed transitway stations as commuter lots and transit terminals are being implemented on an interim basis. Examples include the Brock Road Park and Ride lot in Pickering, the Halls Road Park and Ride lot (north of Dundas Street) and the Baldwin Street Park and Ride lot (under construction) in Whitby. In this regard, the Durham TMP and current ROP (through the Freeway Transit designation on Schedule C, Map C3 and existing ROP policy 11.3.18 (g)) encourage the early implementation of the 407 Transitway commuter lots. These commuter lots support increased transit use and carpooling to facilitate long-distance inter-municipal and inter-regional transit trips, in advance of the 407 Transitway being constructed as a rapid transit facility.

The designation of transit stations and terminals in area municipal official plans is not consistent in terms of terminology or the intended type of facility described. While GO Stations are identified in map schedules and policy through a variety of terms, the approach to other types of stations or terminals (either GO and/or DRT) is quite varied and is often done through policy language rather than through a symbol or land use designation.

Area municipal feedback received through the Transportation System Discussion Paper was somewhat supportive of a new Transit Hub designation but requested clarity on its definition and flexibility in terms of implementation from an area municipal perspective. One municipality felt it was not necessary for the ROP to designate them at all. Public comments spoke to encouraging park and ride lots on Highway 407 in general, which have a Transit Hub function as well as promote carpooling.

While a new Transit Hub designation on the Transit Priority Network schedule has been considered, such a designation is not considered necessary in the new ROP for the following reasons:

- many of the future transit stations and terminals located outside of GO stations, included in the Durham TMP and DRT's service plans, are largely identified at existing or planned 407 Transitway stations;
- the location of commuter lots coinciding with the future 407 Transitway is already recognized in policy 11.3.18 g); and
- identifying other future transit station or terminal sites is subject to change, through updates in DRT service planning, and a specific designation in the Transit Priority Network may hamper flexibility in siting locations. Outside of GO Stations and commuter lots, these facilities tend to be on privately-owned lands.

90. Proposed Direction: Commuter Stations

- Maintain the current Commuter Station designation at the existing and future GO Stations on all designated existing and future Commuter Rail facilities on the Transit Priority Network (currently Schedule C, Map C3).
- 2. Amend the Transportation Hub designations to existing and future Commuter Stations on the Transit Priority Network, except for the Highway

407/Simcoe Street location, which should be deleted.

- 3. Explicitly refer to the Commuter Station designation within the Transit Priority Network components of the new ROP.
- 4. Add a specific policy and/or map symbol to identify that the future Grandview GO Station, located west of Grandview Street and south of Bloor Street in Oshawa, is not part of the GO Lakeshore East Extension to Bowmanville but is designated for land protection purposes only.
- Ensure the location of future transit terminals and stations in the Durham TMP and DRT service plans be integrated or protected for through the development application review process.
- Add policies related to active transportation and the primacy of transit access to existing transit stations in SGAs outside of the arterial road right-of-way (e.g. Ontario Tech/Durham College north Oshawa campus).

Active Transportation

The PPS, Growth Plan, Metrolinx's 2041 RTP and the Durham TMP highlight the importance of active transportation in achieving healthy and complete communities that support quality of life and help municipalities maximize their investments in infrastructure. Policies in the Growth Plan require that transportation systems in the GGH offer a balance of transportation choices to reduce reliance on single-occupant vehicle use and prioritize active transportation, transit, and goods movement over single-occupant vehicles. They also require that active transportation networks be both comprehensive and integrated, and that municipalities implement Transportation Demand Management (TDM) policies to increase the modal share of active transportation and transit. Further, the Growth Plan recognizes that active transportation is a key component in achieving complete streets.

The current ROP addresses active transportation in general, and cycling specifically, in several policies contained in the Urban System and Transportation System sections. However, the active transportation term, instead of "walking and cycling" could be applied more often. Further, policies related to active transportation, walking or cycling should be applied more broadly given the greater importance of complete streets, the Regional Cycling Plan Update including the Regional Trail Network, multi-modal approaches and "first mile/last mile" transit access to stops and stations.

In 2017, the Region approved the Age-Friendly Durham Strategy and Action Plan, which guides how decision-making for areas of Regional responsibility reflects and responds to the needs and lived experiences of older adults (those age 55 and older). One of the objectives of Age Friendly Durham is to improve the safety and connectivity of outdoor spaces to support active transportation and ongoing access by older adults.

In 2019, the Durham Vision Zero Strategic Road Safety Action Plan was launched by the Region. Durham Vision Zero aims to create safer roads for drivers, pedestrians and cyclists by ultimately eliminating fatal and

injury collisions, with a goal of a 10 per cent reduction within five years (2019-2023). The plan coordinates the expertise of a diverse set of stakeholders in engineering, enforcement and education to save lives and reduce injuries caused by motor vehicles. Emphasis areas for improving road safety identified by Durham Vision Zero include cyclists and pedestrians, and a series of actions called countermeasures are recommended to address road safety for these vulnerable road users. By making the road environment safer for active transportation, Durham Vision Zero encourages non-auto travel and the provision of additional infrastructure to support it.

The official plans of some area municipalities address active transportation quite robustly, including policies that articulate how active transportation can help achieve environmental objectives related to climate change; the integration of active transportation with new development and with other transportation networks, including cross-jurisdictional connections; the development of transportation facilities that are barrier-free and that accommodate users of all ages and abilities; safety through design and TDM programs that reduce singleoccupant vehicle travel, including employer programs and programs for schools.

A jurisdictional scan of other upper- or singletier municipalities in Ontario revealed that most of their official plans address active transportation quite comprehensively. Policies in these plans include the agefriendly design of transportation systems, active transportation as it relates to sustainability, detailing urban design measures to support the comfort and safety of cyclists and pedestrians, providing direction and encouragement to area municipalities, and TDM measures that include active transportation. Several of these official plans also include a map schedule designating an active transportation network or cycling network, with further details referenced in a TMP, cycling and/or active transportation plan.

Feedback received on the Transportation System Discussion Paper was in response to the question raised as to "How should the Regional Official Plan recognize or plan for enhanced trail connections as key active transportation linkages within hydro corridors and Waterfront Areas?" (question #8). Responses from the area municipalities, agencies and the public indicated support for an integrated active transportation network that provides strong connectivity to key destinations; better connections between cycling and transit; cycling/active transportation programming and education; TDM measures; and the use of a complete streets approach to arterial road design.

General Policies for Active Transportation:

91. Proposed Direction: General Policies for Active Transportation

- Add a new a map schedule of the Region's Primary Cycling Network and Regional Trail Network to the Transportation System maps (currently Schedule C).
- Enhance current Schedule E Table E7 to provide a more detailed description of cycling facilities, and to reflect new design standards flowing from the

Regional Cycling Plan Update and towards a Complete Streets approach.

 Add a definition, based on the PPS and Growth Plan, for "active transportation" as noted in the Glossary (see Appendix A).

In addition to the general policy directions, proposed directions for policies in the Connected Transportation System chapter are noted below.

Active Transportation within a Connected Transportation System:

92. Proposed Direction: Active Transportation within a Connected Transportation System

- 1. Include the Primary Cycling Network and Regional Trail Network as part of the Regional Transportation System.
- Prioritize investments that advance active transportation, transit, goods movement and overall safety over those that primarily benefit single-occupant vehicle travel.
- Recognize and support the Region's role to ensure the safe, year-round operation of cycling and transit facilities through design, signage, enforcement and maintenance.
- 4. Include policy language to ensure that the Transportation System is inclusive and serves the needs of people of all ages and abilities by ensuring pedestrian access to transit stations, terminals and stops; promoting neighbourhood walkability; and, addressing accessibility requirements during the design stage.

- That in support of the Region's Age-5. Friendly Strategy and Action Plan, and tied to the Vibrant Urban System policy review, an accessible and safe urban environment ensures safe, universally accessible, direct and convenient pedestrian access for various land uses and community amenities; reduces barriers and gaps to active transportation; and focuses improvements in areas of high need such as SGAs and locations where there are high volumes of active transportation, particularly for seniors and elementary and secondary school students.
- Leverage the Vision Zero Strategic Road Safety Action Plan in the design of facilities to support active transportation, including measures to control traffic speeds while promoting safe and attractive environments for pedestrians and cyclists.
- Promote the integration of different modes of transportation through cycling and transit-supportive facilities such as bike racks and storage at transit stations/stops.
- Support commuters by including end of trip active transportation facilities such as showers and change rooms for commercial and industrial developments.
- 9. Encourage area municipalities to enhance pedestrian and cycling environments by providing informational signage and wayfinding systems to support exploration and travel; extending active transportation facilities into new development areas as early as possible; and, ensuring that active transportation

facilities, including bicycle parking, are integrated with each other.

- Ensure the Primary Cycling Network reflects a proactive planning and funding approach being proposed as part of the Regional Cycling Plan Update.
- 11. Include a policy for the Regional Cycling Plan to require that it be regularly updated.
- 12. Support the Region's intent to explore and leverage opportunities from the provincial and the federal governments, as well as from other funding sources, for active transportation and TDM measures and programs.
- Pedestrian and cycling policies are also currently referenced in other sections of the ROP. The following proposed directions pertain to enhancing those policies that will become part of the Urban System, Healthy Communities and Supportive Infrastructure chapters.

Active Transportation within a Vibrant Urban System:

- 93. Proposed Direction: Active Transportation within a Vibrant Urban System
- Include references to the active transportation network in creating people-oriented places.
- Include language that the preparation of area municipal plans also considers active transportation, as the current policy (8.3.10) is silent on this aspect.
- 3. That the planning of new SGAs includes cycling connectivity along with

pedestrian-oriented environments and transit friendly facilities, consistent with policies identified in the Connected Transportation System section.

Active Transportation within Healthy Communities:

94. Proposed Direction: Active Transportation within Healthy Communities

 Include language that the connection between reducing single-occupant vehicle use, through TDM and increasing the use of active transportation, supports climate change mitigation.

Active Transportation within Supportive Infrastructure:

95. Proposed Direction: Active Transportation within Supportive Infrastructure

 Encourage active transportation facilities on utility corridors, Major Open Space Areas and Waterfront Areas to benefit both use of public lands and to complement recreational uses within or adjacent to these areas.

Active Transportation within a Protected Greenlands System:

- 96. Proposed Direction: Active Transportation within a Protected Greenlands System
- 1. Recognize and promote the tourism value of the Regional Trail Network and the Primary Cycling Network.

Transportation Demand Management

Transportation Demand Management (TDM) is the application of strategies and policies that increase the efficiency of the transportation system by influencing travel behaviour. TDM is achieved by encouraging people to utilize sustainable travel options such as active transportation and transit, or by providing flexible work arrangements that allow people to work from home or commute at different times.

Existing TDM policies within the ROP focus on programs that encourage employers to implement single-occupant vehicle trip reduction strategies such as dedicated carpool parking and end-of-trip cycling facilities for cyclists. The Transportation System Discussion Paper noted that there may be more opportunities to provide stronger support for Regional action and advocacy on TDM, along with creating more travel choices for more residents using the transportation system. The Discussion Paper highlighted initiatives mentioned in the Durham TMP, including Smart Commute, Active and Sustainable School Travel, TDM development guidelines and the commuter lot program. Discussion question #11 from the Discussion Paper asked the following: "Are other aspects of Transportation Demand Management beyond employer and school trips, and review of development applications, that should be addressed in greater detail in the Regional Official Plan?".

The Durham TMP recommended that the Region develop TDM development guidelines and a checklist for reviewing new development (Action #1). The recommendation is to encourage active transportation, transit use and auto trip reduction for new development approvals. Encouraging TDM measures through a development review guideline and checklist is noted to help achieve the mode share targets for specific land use categories in the Region, focused in the urban areas but particularly in Urban Growth Centres and along Rapid Transit Corridors (i.e. Regional Centres and Corridors along sections of Highway 2 and Simcoe Street).

The PPS and Growth Plan both support the use of TDM policies in order to maximize the efficiency of existing transportation infrastructure by reducing trip distance and time and by increasing the modal share of active transportation and transit. Metrolinx's Regional Transportation Plan recommends that official plans include a TDM strategy as part of planning applications for any major commercial, employment or institutional development. Other provincial plans such as MTO's #CycleON and Transit-Supportive Guidelines recognize the important role that TDM strategies plan in influencing people's travel choices.

Most area municipal official plans in Durham contain policies that promote TDMsupportive features such as bike storage facilities in new development. Others include policies that support TDM programming such as Smart Commute or active and sustainable school travel programs. TDM supportive measures for development review are also referenced in certain official plans. In particular, the Town of Ajax has a TDM management plan including a development guideline. To support carpooling as a TDM measure, the Region has established a Small Urban and Rural Commuter Lot Program, as part of Smart Commute Durham. Through the program, commuter parking spots have been designated and signed within area municipal facilities (e.g., arenas, community centres) along with existing carpool lots, primarily serving the Region's northern municipalities and parts of Clarington. This program, along with carpooling in general, should continue to be supported and promoted including through ROP policy.

Feedback on the Discussion Paper received from area municipalities and other stakeholders included:

- support for prioritizing active transportation users in the planning process;
- desire for expanding public transit as an active transportation partner by continuing support for "first/last mile" across the Durham Region Transit (DRT) high volume network with secure active transportation parking along routes at key pick up points, which is relevant to TDM in that it supports initiatives such as Smart Commute and TDM guidelines which would increase the provision of end-of-trip facilities for active transportation;
- support for a TDM development guideline and making the inclusion of TDM strategies in some types of development and at major destinations mandatory;
- support for specific types of TDM measures, such as carpool parking lots and secure bike storage facilities;

- support for education, training and wayfinding as other important TDM tools that can help promote the use of active transportation and transit;
- interest in including examples of TDM measures that could be incorporated into new development;
- support for a policy that encourages area municipalities to update their parking and zoning by-laws to support and facilitate TDM measures;
- an interest in potential partnerships between transit providers and the private sector and/or municipalities to offer incentives for taking transit; and
- support for more or enhanced carpooling initiatives and TDM-supportive technologies such as broadband and Intelligent Transportation Systems (ITS).

Given the above review, it is appropriate to go beyond the approach to TDM in Durham's current ROP, which emphasizes TDM programming. Addressing TDM through the built environment and development review process, along with TDM programming, is even more important. Ensuring that new development is designed to encourage and support the use of transit and active transportation, and the promotion of auto trip reduction through remote working, active school travel, broadband and other technologies, should also be added to the current TDM measures as part of a new ROP.

97. Proposed Direction: Transportation Demand Management

1. Add a definition, based on the PPS, for "Transportation Demand Management"

(TDM) as noted in the Glossary (see Appendix A).

- Add policy language supporting TDM to help reduce the impacts of climate change and support broadband and other technologies to reduce the number of work trips. Reducing transportation demand not only improves the efficiency of existing transportation infrastructure, it also reduces energy and resource consumption and emissions.
- Enable the creation of a TDM Development Guideline, which will include a checklist, through policy. This document will be created in parallel with the Envision Durham consultation process and will identify the types of TDM measures that should be implemented as part of the development review process, depending on the nature of the proposed development in terms of location and land use.
- 4. Clarify the TDM programming offered by the Region.
- Formalize the Region's role in planning and promoting commuter lots, including advocacy for the Province to implement new facilities.
- Require certain types of development (such as a large commercial, mixed use, industrial or multi-storey condominium buildings) reviewed by the Region to submit a TDM Plan as part of, or along with, a Transportation Impact Study (TIS), as a requirement for a complete application.
- 7. Encourage the area municipalities to promote urban design that supports the

use of active transportation and transit in the development review process.

- Encourage the area municipalities to implement parking and zoning by-laws to facilitate the implementation of TDM measures.
- Support the application of TDM measures in exchange for reduced parking standards in appropriate locations.
- Investigate, in partnership with area municipalities and Metrolinx, the need for a regional parking strategy to support TDM and TOD in SGAs.

Arterial Right-of-Way Protection

To assist in the preparation and review of development applications under the Planning Act and Municipal Class EA studies, and to establish greater certainty in identifying ultimate right-of-way needs on Regional and area municipal arterial roads, it is appropriate that an arterial right of way protection policy be established.

The PPS identifies that transportation systems should be planned and protect for current and projected needs. Development should not be permitted that could preclude, negatively affect or be incompatible with the long-term purpose of the corridor. Further, the PPS allows the planning for infrastructure and public service facilities beyond a 20-year time horizon.

The Growth Plan echoes the PPS and speaks to the optimization of infrastructure along transit and transportation corridors, to support the achievement of complete communities through a more compact built

form. It also emphasizes a coordinated approach between land use and transportation planning, and between upperand lower-tier municipalities in planning and protecting for transportation needs.

The possibility of a new map schedule and associated policy updates for the ROP were proposed through the following recommendations:

- to implement Action #49 of the Durham Transportation Master Plan (TMP), which recommended a new map schedule to specify ultimate regional road right-ofway widths that can be acquired under the Planning Act through development applications; and
- to address question #9 raised in the Transportation System Discussion Paper, which asked if providing clearer future right-of-way requirements for specific sections of arterial roads would be beneficial for development application review or Class EA studies.

On the Transportation System Discussion Paper, feedback received from the Works Department, area municipalities, agencies and the public were generally positive on providing clearer ROW requirements on arterial roads designated in the ROP. Comments received included the use of more specific right-of-way needs as being beneficial in development review and accommodation of transit, active transportation, and stormwater management facilities within the corridor. Further, clarity of future right-of-way needs by section of arterial road would allow for a more refined application of needs in response to known heritage buildings or districts, built form, environmental or other constraints, and would be more context-sensitive than "blanket" maximums being applied depending on the number of lanes planned.

The current ROP identifies ranges of right-ofway widths to protect for in the review of development applications, depending on the functional designation of the arterial road (i.e. Type A, Type B and Type C) and planned number of lanes. Policy 11.3.4 enables the taking road widenings as part of the development review process along arterial roads.

Interpretation of the ROP along with these studies is not always clear, particularly in the preparation of development applications by developers and their consultants. Further, the area municipalities do not have a consistent approach in identifying exceptions to arterial ROW from what is in the ROP and their respective OPs. Having a right-of-way map schedule would provide a clear source of information to identify where exceptions exist and can be applied in development application review as well as other studies (e.g. Class EAs for road widenings or reconstruction). There are several upper and single-tier municipalities, such as York, Halton, Niagara and Greater Sudbury, that designate right-of-way needs on arterial roads by section. However, Durham would extend this concept to arterial roads under area municipal jurisdiction as well, to reflect their OP policies and capital plans.

The identification of ultimate right-of-way needs for arterial roads will support the implementation of a complete streets approach in the region. Right-of-way

protection benefits all road users, including the accommodation of active transportation and transit facilities. Specifying ultimate right-of-way needs also creates the opportunity for streetscaping and landscaping to support healthy communities. It also can provide the necessary space to mitigate climate change impacts in terms of embankments, stormwater management and accommodating adaptive culverts and bridges.

98. Proposed Direction: Arterial Right-of-Way Protection

- Create a new Schedule showing future right-of-way width requirements for all arterial roads under regional and area municipal jurisdiction. The map would show specific sections by planned ROW width that can be applied in the preparation and review of development applications and as a starting point for future Class EA studies looking at road reconstruction, widening or extensions and transit projects.
- Create an accompanying table as an appendix to the ROP describing the road sections identified in the map schedule, and corresponding right-of-way width requirements.
- 3. Outline the types of facilities that can be protected for when taking road widenings through the development review process.

Multi-Modal Level of Service

Through the preparation of Transportation Impact Studies that are filed in support of new developments or road expansion projects, an evaluation of the Level of Service (LOS) is used to forecast the quality of the road environment, focused on auto drivers. A Multi-modal Level of Service (MMLOS) expands the scope of these studies to include an evaluation of the forecasted road environment for other road users such as transit riders, cyclists and pedestrians.

The PPS notes the importance of providing efficient, cost-effective, reliable multi-modal transportation system that is integrated with adjacent systems and those of other jurisdictions and is appropriate to address projected needs to support the movement of goods and people. A MMLOS approach is a means to achieve a more multi-modal transportation system in the planning for new development and road expansion projects.

The Durham TMP notes the importance of MMLOS and identifies different approaches to quantify it based on practices in other jurisdictions, such as the City of Ottawa or York Region. It identifies additional considerations to lane configurations and signal timing for cars to better support all road users. For example, sidewalk width, adjacent traffic volumes, on-street parking and active transportation facilities are assessed as part of the overall roadway environment. The Durham TMP also notes that is important to outline specific thresholds or expectations for MMLOS depending on the road corridor or land use context. For example, Higher Order Transit corridors may call for a higher ranking for transit than lower density urban or rural corridors.

Action #52 in the TMP recommends developing a formal framework and using Multi-modal Level of Service (MMLOS) approaches to assess road designs and allocate right-of-way and promote the use of this concept for transportation impact studies submitted as part of development applications.

Echoing this action, the Transportation System Discussion Paper asked, in question #7: "How can Regional Official Plan policies support planning for all road users when assessing new developments and reconstructing or building new roads?". Feedback from the area municipalities, other agencies and the public was quite positive on introducing a more balanced, multi-modal approach.

99. Proposed Direction: Multi-Modal Level of Service

- Add a definition for "Multi-modal Level of Service" (MMLOS) as noted in the Glossary (see Appendix A).
- Ensure, whenever feasible, the provision of facilities to encourage multi-modal transportation options will be included when constructing or reconstructing Regional transportation facilities to ensure the comfort and safety of all road users.
- 3. Ensure the transportation and road network is designed and planned to support sustainable and multi-modal transportation options of walking, cycling and use of transit.

 Encourage the area municipalities to integrate multi-modal transportation options into new development, new roads and rehabilitation projects to support the safe, comfortable and efficient movement of all modes of transportation.

Additional Provincial Conformity Considerations

There are several additional policy directions for the Connected Transportation System, beyond the conformity items previously identified through the TOD (particularly as it relates to MTSAs), TDM and Active Transportation sections, that correspond to conforming with the PPS and/or the Growth Plan.

The Growth Plan identifies that as part of the planning and management of the transportation system in the GGH, a complete streets approach "will be adopted". Through the above policy reviews, the theme of complete streets is expressed in several policy directions, as it supports the use of non-auto modes of travel and influences the design (and right-of-way needs) for arterial roads. Not only does a complete streets approach appear as part of one of the proposed goals for the Connected Transportation System section, it warrants its own policy and definition in the new ROP. A complete streets approach is also important not only for provincial conformity, but the complete streets approach is proposed to be referenced in the context of other policy language as the approach permeates other aspects of transportation planning.

The delineation and related proposed policy directions support the development of MTSAs as high density, mixed use areas, stems from Growth Plan conformity requirements. The MTSAs are required where the major transit stations (GO Station) are along a Priority Transit Corridor as designated in Schedule 5: Moving People – Transit. Within Durham, the only Priority Transit Corridor is the Lakeshore East GO Transit rail line, up to its current termination point at the existing Oshawa GO Train Station. Further, the Region is also delineating MTSAs along the Committed GO Transit Rail Extension designation, corresponding to the extension of the line to Bowmanville.

100. Proposed Direction: Additional Provincial Conformity Considerations

- 1. Add a definition for "complete streets" as noted in the Glossary (see Appendix A).
- Ensure that, through policy, a complete streets approach be integrated, to ensure the needs and safety of all road users are considered and appropriately accommodated.
- Add the Priority Transit Corridor and Committed GO Transit Rail Extension designations to the Transit Priority Network schedule, as an overlay to the Commuter Rail designation (currently Schedule C, Map C3).

Other Transportation-Related Policy Reviews

There are several transportation-related topics where work is still ongoing, and proposed policy directions for the new ROP are forthcoming. These topics are being addressed through separate, ongoing but complementary consultation processes that will continue in 2021.

Freight and Goods Movement:

A separate, but concurrent "Goods Movement in Durham Review" is being undertaken by the Transportation Planning section, which will help inform the Envision Durham review of the ROP. The purpose of this Review is to support several Actions identified in the Durham TMP related to goods movement, including creating standards for access and loading for different land use types, the initiation of a Durham freight forum, a goods movement communication strategy and enhancing data collection related to goods movement. The review will assist the Region on furthering its role supporting goods movement from a transportation and economic perspective, and help inform what policies the Region should update and add to the new ROP.

The Transportation System Discussion Paper covered three key initiatives related to goods movement: the Port of Oshawa and St. Marys Dock, Pickering Federal Airport Lands and Traffic Management Guidelines for Hamlets. These will be considered in terms of policy directions as part of the Goods Movement in Durham Review.

The Durham TMP also updated the Region's Strategic Goods Movement Network, which is a tool for the Region to promote preferred haul routes for truck traffic and prioritize road investments to meet freight-supportive road design standards. It also identifies the network planned to accommodate full-load

commercial vehicles on a year-round basis. It was updated into the ROP through Amendment #171 in 2018 (currently in Schedule C, Map C4). The Strategic Goods Movement Network will be carried forward into the new ROP, while supporting policies will recognize its intention to fit into a complete streets approach.

Environmental Assessments for Arterial Roads:

The Transportation System Discussion Paper posed question #10: "Is it appropriate that the Regional Official Plan address an integrated Class Environmental Assessment and Planning Act process in new growth areas to optimize the alignment and design of arterial roads?". The guestion was raised with the secondary plan development and approval process in mind. Secondary plans often include new or extended arterial (and collector roads) and widenings to existing roads as well. In response to the question, feedback from the area municipalities and conservation authorities was generally positive on providing greater clarity in the OP on ensuring compliance on the Class EA process for arterial roads, particularly when they are tied to new developments.

The Municipal Engineers Association's (MEAs) Class EA process for roads has specified that arterial and collector roads beyond a certain cost threshold should be subject to the Class EA process, rather than simply be approved through the Planning Act process and proceed to detailed design and construction. However, prior to amendments in 2007, the Class EA process considered arterial and collector roads regardless of cost pre-approved if part of a Planning Act process such as a secondary plan. Even after 2007, the Class EA process was not always consistently applied in the preparation of secondary plans. A secondary plan of draft plan of subdivision, if approved under the Planning Act process only, may not identify the most suitable alignment from an environmental or engineering perspective. It also can "piecemeal" the planning of a road corridor leaving sections outside of the developable area, such as a watercourse crossing, up to others (often the area municipality) to deal with later.

As part of the COVID-19 Economic Recovery Act, 2020, changes to streamline the provincial EA Act, and Class EAs such as the MEA Class EA process, were proposed. Changes to the Class EA process do provide some clarity as to how arterial roads should be considered in the context of secondary plans and other Planning Act approvals. Generally, the revised language allows for the planning of arterial roads under the Planning Act process, such as a secondary plan, as long as alternative alignments have been considered and evaluated subject to specific criteria. Otherwise, a Class EA process is required. These proposed changes mean that more up-front planning as part of the Planning Act process is required, mirroring the EA process, is required to avoid an integrated Planning Act/Class EA process or a separate Class EA process in advance of Planning Act approvals. Pending approval of the changes proposed under the MEA Class EA process, support for the planning and design of arterial roads through the secondary plan process can be articulated through ROP policy.

The Connected Transportation System section of the new ROP will consider a policy to encourage initiating Class EA studies in advance of, or integrated with, the Planning Act for secondary plans or significant areas of intensification for arterial roads as the best approach. However, the policy will also support the more streamlined approach proposed by MEA, where feasible, for the evaluation and assessment of arterial road alignment alternatives as part of the secondary plan process (i.e. avoiding the need for a separate Class EA study), as long as it in keeping with Class EA requirements and does not lead to a piecemeal approach.

Emerging Technologies:

The Transportation System Discussion Paper raised emerging technologies and their current and evolving impact on travel. Emerging technologies on the transportation system are numerous, including ridesharing services such as Uber or Lyft, bike and car sharing services, how people access travel information, Electric Vehicles, Automated Vehicles, and Connected Vehicles. Discussion question #13 asked: "What are the potential implications of emerging technologies on the Regional Transportation System?". Responses to this question received from area municipalities and the public were quite varied but spoke to the advantages and disadvantages of these technologies in terms of their impact on travel demand, transit ridership and congestion.

The Region has embarked on the <u>myDurham</u> <u>Intelligent Communities Plan</u>, a component of which is a Smart Mobility Strategy. The plan is intended to transform the Region from the concept of "smart cities" or "smart regions", which focused strictly on data and technology to improve efficiency and service delivery, to connected Intelligent Communities. It means that residents, businesses and partners will collaborate and innovate with the Region in terms of datadriven decision making.

The concept of "smart cities" has evolved over the past decade. While it used to focus strictly on data and technology, municipal leaders have learned that being smart is more than that. According to the Intelligent Communities Forum of Canada, intelligent communities are more than technology and infrastructure – they are focused on solving problems that matter, not just the ones that technology can address. The Region of Durham is transitioning from being a Smart Region – one that collects and uses data and technology to improve efficiency and service delivery - to a collection of connected Intelligent Communities. We will still use data and technology to improve service delivery, but it will be informed by our residents, businesses and partners. Durham's Intelligent Communities Plan will improve economic competitiveness, engage citizens and increase connectivity to support smarter, healthier, more equitable and sustainable communities.

As work on the myDurham Intelligent Communities Plan evolves, a Smart Mobility Strategy will help inform the Region's role in managing emerging technologies that use the transportation network, which may have implications for the ROP. These technologies and approaches, which include Connected and Automated Vehicles, use of ridesharing services, increasing access to real time online traffic and construction information

(including the Region's Traffic Watch tool) and Mobility as a Service online applications for access to ridesharing, carsharing, transit and other services. In addition, the use of Intelligent Transportation Systems (ITS), which are advanced and emerging technologies to help manage the transportation system such as the Region's traffic signal network, will help to make road and transit networks more efficient. The ROP will encourage ongoing Regional initiatives related to ITS.



Introductory Components

The new ROP will not only be based on an entirely new framework, it will also build on the strengths of the existing ROP by bolstering those components that remain relevant, while establishing new policies and approaches for a compelling, user-friendly Plan. The introductory components of the new ROP will set the stage, establish the context and assist readers to navigate the:

- Historical context of the Region, and how this shapes our future forward (Prologue);
- Purpose of a Regional Official Plan;
- Preparation of the Plan;
- How to read the Plan; and
- Framework of the Plan, outlining a strong regional vision that is supported by broad strategic directions, ambitious goals, pragmatic objectives and action-based policies.

This section highlights proposed introductory components that are both historical and context-setting for the region.

Honouring and acknowledging Indigenous Populations within the region

Following the 2015 release of the Federal Truth and Reconciliation Commission (TRC) final report, land acknowledgements have emerged as one of the responses to the TRC "Calls to Action." The intent of a land acknowledgement statement is to recognize the First Nations Peoples on whose traditional territories we live and work, show respect, acknowledge their rights, pay homage to their traditions, and to continue to pay tribute to their contributions to our nations and our respective communities.

It is intended that a specific statement of recognition and respect be included as a foundation for continuing the journey to building healthy, reciprocal relationships with Indigenous peoples. The following proposed directions also encourage meaningful engagement with Indigenous communities (see also Traditional Ecological Knowledge, and Public Consultation and Engagement).

Indigenous Territory Acknowledgement:

Regional Council believes that traditional territory acknowledgements are a respectful and fitting way to recognize that this region spans a portion of the territories covered by the Williams Treaties, and that all eight area municipalities of Durham are home to Indigenous Peoples. As a result, the Council Procedural By-law was amended to provide for the reading of a traditional territory acknowledgement at the beginning of every Council meeting.

As Regional Council's core planning document, guiding decision-making on current and long-term land use matters, giving recognition to the original caretakers of these lands is fitting within the ROP.

101. Proposed Direction: Indigenous Territory Acknowledgement

 That Regional Council's current land acknowledgement wording be adopted, and amended from time-to-time as appropriate, for the context of the ROP. This acknowledgement should be stated within the introductory section of the ROP.

Mississaugas of Scugog Island First Nation:

While the Mississaugas of Scugog Island First Nation lands are not subject to the provisions of the ROP (or provincial plans), it is appropriate that the ROP explicitly recognize and clarify that these lands are separate and distinct, and not governed by these land use planning policies.

The Conservation Authorities' joint submission on the Environment and Greenlands Discussion Paper suggested that consideration be given to including a Treaty map in the ROP. However, a preferred approach that focuses on the Mississaugas of Scugog Island First Nation lands, while conveying that these lands are a distinct neighbouring jurisdiction, is to identify these specific lands consistently within ROP Schedules.

102. Proposed Direction: Mississaugas of Scugog Island First Nation

 Clarify that the ROP affects all lands within the boundary of the Regional Municipality of Durham, save and except for the lands within the boundary of the Mississaugas of Scugog Island First Nation, as well as lands that are owned by the provincial and/or federal government.

 Proposed text should be further supported by mapping revisions that identify the Mississaugas of Scugog Island First Nations lands on all applicable ROP Schedules.

Supporting Implementation of the Plan

In addition to the new ROP's introductory section and the seven Strategic Directions' themed chapters, there are key supporting sections which serve to assist document users with matters of implementation and interpretation, including the:

- Glossary formerly referred to as "Definitions" (current Sub-Section 15A), wherein terms and concepts will be updated for clarity, consistency and provincial conformity, where applicable and as detailed throughout this report.
- Index a new tool that will be introduced through the new ROP to aid readers in wayfinding specific policy areas and crossreferences, particularly within hardcopies of the new ROP. This feature is intended to help improve ease-of-use and service delivery.
- Maps formerly referred to as "Schedules" (specifically Schedules A to D). While the overall intent of the Plan's mapping remains largely intact – that is to illustrate the regional structure, differentiate land use designations,

identify key systems, networks and boundaries, etc. – significant updates are anticipated to reflect matters of provincial conformity, including detailed delineations of Strategic Growth Areas, the addition of a new Agricultural System and Regional Natural Heritage System, as well as other revisions detailed throughout this report.

In addition, there are major upgrades proposed for the delivery of these maps, including the use of an online mapping portal, intended to improve internal staff use across divisions, as well as provide ease-of-use for the general public. New mapping will be presented comprehensively as part of the draft ROP.

A new section on "Implementing the Plan" (currently Section 14) will continue to offer guidance for the actions and decisions of all governments, individuals, businesses and stakeholders involved in interpreting and implementing the land use planning policies of the ROP.

While staff work towards updating policies integral to implementing the new ROP, the following exemplify new and updated proposed policy directions, respectively.

103. Proposed Direction: Supporting Implementation of the Plan

 Add a statement that allows the Region to release subsequent information and/or guidelines to support the implementation of the Plan.

Public Consultation and Engagement

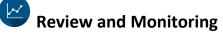
Effective public consultation and engagement is critical to good land use planning and overall decision-making. While formal requirements and procedures are mandatory for Planning Act applications, the Region may go beyond the minimum requirements and expand on when and how enhanced opportunities for input, including both traditional and innovative engagement methods, are applied to other exercises, such as the development of studies, strategies and action plans.

Updated provincial plans now explicitly encourage planning authorities, such as the Region, to build constructive, cooperative relationships through meaningful engagement with Indigenous communities to facilitate knowledge-sharing in land use planning processes and inform decisionmaking.

104. Proposed Direction: Public Consultation and Engagement

- Foster an open, accessible and collaborative planning process by encouraging ongoing consultation and engagement with the public, stakeholders, and agencies, including a renewed emphasis on meaningful engagement with Indigenous communities.
- Wherever possible, efforts should be made to promote broad community awareness of planning issues and provide enhanced opportunities for input through both traditional (i.e. in-person) and innovative methods, which may include

electronic media or other emerging technologies.



Reviewing and monitoring the ROP and its components is a critical function of longrange planning. These activities help:

- measure the effectiveness of some or all of the policies;
- identify emerging trends for additional review and research; and
- monitor the implementation of the plan.

Overall, the purpose of reviewing and monitoring policies is to assess the Region's progress towards achieving the strategic directions of the plan.

With respect to comprehensive reviews, the Planning Act contains explicit requirements related to reviewing and updating official plans. These requirements were amended through Bill 73, The Smart Growth for Our Communities Act, 2015, wherein the Province extended the review timeframe for new official plans from a five-year cycle to ten years, and at five-year intervals thereafter. As a result of the "repeal and replace" approach of the Envision Durham exercise, the Planning Act would not require another statutory review until 10 years after the new ROP comes into effect (i.e. by 2032).

While formal plan reviews are more closely regulated by provincial legislation, monitoring and reporting on implementation is more broadly completed as a matter of good planning practice. The current ROP policies for "Review and Monitoring" are generally adequate and were not subject to extensive stakeholder feedback or formal provincial conformity requirements. Nonetheless, current policies were subject to review to ensure they are up to date, incorporate appropriate indictors, represent measures that can yield meaningful results, and are flexible enough to allow for the addition of new key performance indicators, as deemed appropriate, over time.

105. Proposed Direction: Review and Monitoring

- Introduce a new implementation objective for "Review and Monitoring" to ensure regular review, monitoring and performance measurement is used to identify emerging trends and guide the successful implementation of this Plan.
- Clarify that the review timeframe for new official plans is now 10 years, which returns to five-year intervals thereafter. All or parts of the ROP may be reviewed at any time at the request of Regional Council.
- 3. Expand current monitoring policies from growth management objectives, many of which have been revised through the updated Growth Plan, to incorporate the potential for broader key performance indicators.

How to provide feedback

To solicit feedback on the Proposed Policy Directions, an online survey has been developed to help facilitate input. Each proposed direction has been highlighted, by report section, with a corresponding "poll" survey at

durham.ca/EnvisionDurhamDirections.

Using a Likert Scale, ranging from Strongly Agree to Strongly Disagree, survey respondents are asked to provide input on of each of the proposed policy directions. In addition, specific comments can be inputted directly into the document for each proposed direction.

A **Likert Scale** is a type of rating scale used to measure attitudes or opinions. With this scale, respondents are asked to rate items on a level of agreement or importance.

While use of the online survey is preferred, written responses will still be accepted via email sent to <u>EnvisionDurham@durham.ca</u> or sent to the attention of: Envision Durham, c/o The Regional Municipality of Durham, Planning and Economic Development Department, 605 Rossland Road East, PO Box 623, Whitby, Ontario, L1N 6A3.

Paper copies and accessible formats are available upon request by contacting EnvisionDurham@durham.ca.

Comments on the Proposed Policy Directions are requested by June 30, 2021 (a 120-day submission window). The online survey will be closed to submissions immediately following this date. In addition, submissions for new and/or amended requests for Settlement Area Boundary Expansion are requested by May **31, 2021 (a 90-day submission window).** Submissions should have regard for the criteria outlined in the Settlement Area Boundary Expansion section of this report, and include mapping of the subject property and a description of the proposed land use and built form. Settlement Area Boundary Expansion requests should be made directly via email to EnvisionDurham@durham.ca.

The Proposed Policy Directions and related engagement instructions will be posted to the project web page at <u>durham.ca/EnvisionDurham</u> for comment. Interested parties are encouraged to subscribe for project updates and email notifications through this web page. The release of this Proposed Policy Directions report and the opportunity to provide input will be announced by way of:

- news release and public service announcement;
- social media platforms, including Facebook, Twitter and LinkedIn;
- email notifications directly to the Envision Durham interested parties list;
- materials published online; and

circulation of Proposed Policy Directions to the project working groups, including Area Municipalities and Conservation Authorities, relevant Regional Advisory Committees (including DAAC, DEAC, DATC and DRRCC), BILD – Durham Chapter, and the Ministry of Municipal Affairs and Housing.

Report

Next steps

The Proposed Policy Directions were developed and informed based on best practice reviews, research, public engagement and feedback received during Stages 1 and 2 of the Envision Durham process. These proposed directions provide an overview of proposed changes to existing and new, emerging land use planning policies for consideration with a new Regional Official Plan and are intended to gather opinions and to help shape future policy.

Your feedback on these proposed policy directions are important to us. The Regional Planning Division appreciates your interest and encourages your participation throughout the Envision Durham process. To submit your comments, please visit <u>durham.ca/EnvisionDurhamDirections</u>.

Comments on this Proposed Policy Directions report are requested by June 30, 2021 (a 120-day submission window), while Settlement Area Boundary Expansion requests are requested by May 31, 2021 (a 90-day submission window).

Following the 120-day period, the proposed policy directions will be reviewed based on feedback received through the consultation process and will form the basis for draft policies. Interested parties will also have opportunities to provide feedback on proposed policies in a draft Regional Official Plan.

Concurrent work is also being completed through the Growth Management Study (i.e. Land Needs Assessment), as well as advancing a standalone Major Transit Station Area Regional Official Plan Amendment.

To stay up-to-date on Envision Durham, please visit <u>durham.ca/EnvisionDurham</u> and subscribe to receive email updates.

Appendix A: Glossary of Proposed New/Amended Terms

Active aging: meaning the process of optimizing opportunities for health, participation, and security in order to enhance quality of life as people age.

Active transportation: meaning humanpowered travel, including but not limited to, walking, cycling, inline skating and travel with the use of mobility aids, including motorized wheelchairs and other power-assisted devices moving at a comparable speed.

Age-friendly planning: meaning growth and development of the physical environment that recognizes the distinct needs of diverse populations; and supports healthy and active aging of residents of all ages and abilities through supportive policies, services, and infrastructure.

Agricultural uses: meaning the growing of crops, including nursery, biomass, and horticultural crops; raising of livestock; raising of other animals for food, fur or fibre, including poultry and fish; aquaculture; apiaries; agro-forestry; maple syrup production; and associated on-farm buildings and structures, including, but not limited to livestock facilities, manure storages, valueretaining facilities, and accommodation for full-time farm labour when the size and nature of the operation requires additional employment.

Agricultural source material (ASM): meaning treated or untreated material that is capable of being applied to land as a nutrient, but

does not include compost that meets the Compost Guidelines, or a commercial fertilizer. Some examples of ASM are manure produced by farm animals, runoff from farmanimal yards and manure storages, and milking center wash water.

Agriculture-related uses: meaning those farm related commercial and farm-related industrial uses that are directly related to farm operations in the area, support agriculture, benefit from being in close proximity to farm operations, and provide direct products and/or services to farm operations as a primary activity.

Agri-food network: meaning, within the agricultural system, a network that includes elements important to the viability of the agri-food sector such as regional infrastructure and transportation networks; on-farm buildings and infrastructure; agricultural services, farm markets, distributors, and primary processing; and vibrant, agriculture-supportive communities.

Agri-tourism uses: meaning those farmrelated tourism uses, including limited accommodation such as a bed and breakfast, that promote the enjoyment, education or activities related to the farm operation.

Alternative energy systems: meaning a system that uses sources of energy or energy conversion processes to produce power, heat and/or cooling that significantly reduces the amount of harmful emissions to the environment (air, earth and water) when compared to conventional energy systems.

Automatic Action Zone: meaning a predesignated area immediately surrounding a

Report

reactor facility where pre-planned protective actions would be implemented by default on the basis of reactor facility conditions with the aim of preventing or reducing the occurrence of severe deterministic effects (Canadian Standards Association N1600, General requirements for nuclear emergency management programs).

Bona-fide farmer: meaning someone who derives their primary source of income from farming and can demonstrate their activities are consistent with the definition of agricultural uses.

Community hub: meaning a central location where residents may access a range of services in one place. Community hubs can include: social, health, retail, cultural, educational, recreational, and other services and resources that support the daily needs of the community's residents.

Complete streets: meaning streets planned to balance the needs of all road users, including pedestrian, cyclists, transit-users and motorists.

Condominium conversion: meaning the conversion of a rental property to ownership tenure through a plan of condominium.

Designated vulnerable areas: meaning wellhead protection areas, intake protection zones, significant groundwater recharge areas and areas of high aquifer vulnerability.

Diverse populations: meaning distinct groups within the population that require different levels of services and needs which may include and are not limited to: older adults, children, youth, diverse ethnic populations, Indigenous Populations, and recent immigrants.

Dynamic beach hazard: meaning areas of inherently unstable accumulations of shoreline sediments along the Great Lakes – St. Lawrence River System and large inland lakes, as identified by provincial standards, as amended from time to time. The dynamic beach hazard limit consists of the flooding hazard limit plus a dynamic beach allowance.

Ecological goods and services: meaning the benefits which accrue to all living organisms resulting from the ecological functions of healthy ecosystems. Ecological goods and services include clean air, fresh water, biodiversity, nutrient cycling, water management, soil retention, genetic resources, food production, and climate regulation which contribute to meeting health, social, cultural, and economic needs. The products and processes of ecological goods and services are complex and occur over long periods of time.

Ecological integrity: which includes hydrological integrity, means the condition of ecosystems in which:

- the structure, composition and function of the ecosystems are unimpaired by the stresses from human activity;
- ii. natural ecological processes are intact and self-sustaining; and
- iii. the ecosystems evolve naturally.

Ecosystem compensation: meaning to remediate, replace, or financially compensate to offset the loss of natural heritage features

and negative impacts to biodiversity, as a result of development.

Erosion hazard: meaning the loss of land, due to human or natural processes, that poses a threat to life and property. The erosion hazard limit is determined using considerations that include the 100 year erosion rate, an allowance for slope stability, and an erosion/erosion access allowance.

Excess soil: meaning soil, or soil mixed with rock, that has been excavated as part of a project and removed from the project area for the project.

Green infrastructure: meaning natural and human-made elements that provide ecological and hydrological functions and processes. Green infrastructure may include components such as natural heritage features and systems, parkland, stormwater management systems, trees, natural channels, permeable surfaces, and green roofs.

Hazardous forest types for wildland fire:

meaning forest types assessed as being associated with the risk of high to extreme wildland fire using assessment tools provided by the province.

Highly vulnerable aquifers: meaning an aquifer that is particularly susceptible to contamination because of its location near the ground's surface or where the types of materials in the ground around it are highly permeable.

Housing options: meaning a range of housing types such as, but not limited to single-detached, semi-detached, rowhouses,

townhouses, stacked townhouses, multiplexes, secondary units, microhomes or tiny homes, mid-rise and high-rise multiresidential buildings. The term can also refer to a variety of housing arrangements and forms such as, but not limited to rental and ownership housing, affordable housing, accessible housing, housing for people with special needs, seniors' housing, community housing, supportive housing, transitional housing, shared living, co-ownership housing, co-operative housing, community land trusts, life lease housing, land lease community homes, and housing related to employment, institutional or educational uses.

Infrastructure: meaning physical structures (facilities and corridors) that form the foundation for development. Infrastructure includes: sewage and water systems, septage treatment systems, stormwater management systems, waste management systems, electricity generation facilities, electricity transmission and distribution systems, communications/telecommunications, transit and transportation corridors and facilities, oil and gas pipelines and associated facilities.

Intake protection zones: meaning the area on the water and land immediately surrounding a municipal water intake in a lake, river or stream that may be vulnerable to significant threats. The delineation of intake protection zones is based on the amount of time it takes for water to reach the intake, as outlined below:

 Intake Protection Zone 1: The one kilometre circle around the drinking water intake;

- ii. Intake Protection Zone 2: The area within a 2-hour time travel to the drinking water intake; and
- iii. Intake Protection Zone 3: The area that may contribute contaminants to an intake during an extreme event and is based on modeling contaminants released during the extreme event.

Invasive Species: meaning plants, animals and micro-organisms that spread when introduced outside of their natural distribution and cause serious and often irreversible damage to ecosystems, the economy, and society.

Low impact development (LID) stormwater management practices: meaning an approach to stormwater management that seeks to manage rain and other precipitation

as close as possible to where it falls in order to mitigate the impacts of increased runoff and stormwater pollution. It comprises a set of site design strategies and distributed, small-scale structural practices to mimic the natural hydrology to the greatest extent possible through infiltration, evapotranspiration, harvesting, filtration and detention of stormwater. Low impact development can include: bio-swales, permeable pavement, rain gardens, green roofs, and exfiltration systems.

Microhomes: also referred to as tiny homes, meaning a small, self-contained dwelling unit intended for year-round use, which cannot move and is not designed to be moved under its own power.

Multi-modal level of service (MMLOS):

meaning to measure the speed, convenience, comfort and security of transportation facilities experienced by users of all modes (including pedestrians, cyclists, transit riders and goods movement), in addition to automobiles, in evaluating problems and potential solutions.

Natural self-sustaining vegetation: meaning vegetation dominated by native plant species that can grow and persist without direct human management, protection, or tending.

On-farm diversified uses: meaning uses that are secondary to the principal agricultural use of the property and are limited in area. On-farm diversified uses include, but are not limited to, home occupations, home industries, agritourism uses, and uses that produce value added agricultural products. Ground-mounted solar facilities are permitted in prime agricultural areas, including specialty crop areas, only as onfarm diversified uses.

Prescribed drinking water threats: meaning activities prescribed to be drinking water threats as outlined below:

- The establishment, operation, or maintenance of a waste disposal site within the meaning of Part V of the Environmental Protection Act;
- ii. The establishment, operation or maintenance of a system that collects, stores, transmits or disposes of sewage;
- iii. The application of agricultural source material to land;
- iv. The storage of agricultural source material;

- v. The management of agricultural source material;
- vi. The application of non-agricultural source material to land;
- vii. The handling and storage of nonagricultural source material;
- viii. The application of commercial fertilizer to land;
- ix. The handling and storage of commercial fertilizer;
- x. The application of pesticide to land;
- xi. The handling and storage of pesticide;
- xii. The application of road salt;
- xiii. The handling and storage of road salt;
- xiv. The storage of snow;
- xv. The handling and storage of fuel;
- xvi. The handling and storage of dense non-aqueous phase liquid;
- xvii. The handling and storage of an organic solvent;
- xviii. The management of runoff that contains chemicals used in de-icing of aircraft;
- xix. An activity that takes water from an aquifer or surface water body without returning the water taken to the same aquifer or surface water body;
- xx. An activity that reduces the recharge of an aquifer; and
- xxi. The use of land as livestock grazing or pasturing land, an outdoor confinement area, or a farm yard.

Public realm: meaning publicly accessible external space between private buildings including such areas as parking lots, streets, sidewalks, squares, lanes, parks, and the municipal boulevard.

Renewable energy source: meaning an energy source that is renewed by natural processes and includes wind, water, biomass, biogas, biofuel, solar energy, geothermal energy and tidal forces.

Renewable energy systems: meaning a system that generates electricity, heat and/or cooling from a renewable energy source.

Rental housing: meaning a building or related group of buildings containing one or more rented residential units, including vacant units that have been used for rented residential purposes.

Rental property: meaning land where rental housing is located.

Risk management official: meaning the official appointed under Part IV of the Clean Water Act, 2006. The Risk Management Official is responsible for making decisions about risk management plans and risk assessments and must meet the prescribed criteria in the regulations under the Clean Water Act, 2006.

Significant groundwater recharge areas: meaning an area within which it is desirable to regulate or monitor drinking water threats that may affect the recharge of an aquifer. Detailed mapping of significant groundwater recharge areas is found in source protection plans and their associated assessment reports.

Special needs housing: meaning housing used by people with specific needs beyond economic needs, including mobility requirements or support functions required for daily living. Special needs housing may

Report

include long-term care homes, seniors' housing, accessible housing, community housing, transitional housing and supportive housing for persons with disabilities such as physical, sensory or mental health disabilities.

Strategic growth areas: meaning within the Urban Area, centers, nodes, corridors and other areas that have been identified at the Regional scale to be the focus for accommodating intensification and higherdensity mixed uses in a compact urban built form. Strategic Growth Areas include Urban Growth Centres, Major Transit Station Areas, Regional Centres, and Rapid Transit Intensification Spines (where applicable). Lands within these areas may include major opportunities for infill and/or redevelopment, brownfield sites and/or greyfield, or opportunities for the expansion or conversion of existing buildings.

Traditional ecological knowledge: meaning Indigenous knowledge and values which have been acquired through experience, observation, from the land or from spiritual teachings through direct contact with the environment, and handed down from one generation to another. It includes the relationships between plants, animals, natural phenomena, landscapes, and timing of events.

Transportation demand management

(TDM): meaning a set of strategies that result in more efficient use of the transportation system by influencing travel behaviour by mode, time of day, frequency, trip length, regulation, route, or cost. Universal accessibility design principles:

meaning products, services, and environments that can be used by people of all ages and abilities, to the greatest extent possible without the need for adaptation or specialized design. Seven principles for consideration include: equitable design, flexibility in use, simple and intuitive use, perceptible information, tolerance for error, low physical effort, and size and space for approach and use.

Urban agriculture: meaning the practice of growing, processing and distribution of food within urban centres in accordance with local policies, by-laws and regulations.

Vulnerability score: meaning the scoring of a designated vulnerable area that reflects its vulnerability to contamination. The detailed delineation of vulnerability scoring is found in source protection plans and their associated assessment reports.

Waste disposal site: meaning,

- any land upon, into, in or through which, or building or structure in which, waste is deposited, disposed of, handled, stored, transferred, treated or processed; and
- any operation carried out or machinery or equipment used in connection with the depositing, disposal, handling, storage, transfer, treatment or processing referred to in clause (i.).

Wellhead protection areas: meaning the area around a municipal drinking water well that may be vulnerable to threats in accordance with the following:

- For water quality threats, the size and delineation of the wellhead protection areas are determined by how quickly water travels underground to the well, measured in years, as outlined below:
 - Wellhead Protection Area A: The area within a 100-metre radius of the wellhead;
 - Wellhead Protection Area B: The area subject to a 2-year travel period to the well;
 - c. Wellhead Protection Area C: The area subject to a 5-year travel period to the well;
 - Wellhead Protection Area D: The area subject to a 25-year travel period to the well; and
 - e. Wellhead Protection Area E: The area where a well is influenced by surface water.
- ii. For water quantity threats, the delineation of the wellhead protection area is based on a tiered water budget analysis that determined locations where there was a moderate or significant threat to water quantity. These are classified as:
 - a. Wellhead Protection Area Quantity 1: The area where activities that take water without returning it to the same aquifer may be a threat; and
 - b. Wellhead Protection Area Quantity 2: The area where activities that reduce recharge may be a threat.

Wildland assessment and mitigation

standards: meaning the combination of risk assessment tools and environmentally appropriate mitigation measures identified by the province to be incorporated into the design, construction and/or modification of buildings, structures, properties and/or communities to reduce the risk to public safety, infrastructure and property from wildland fire.

Appendix B: Requests for Employment Area Conversion

Current Requests for Employment Area Conversion as of February 1, 2021.

Conversion Request-ID	Municipality	Site Location (Address, if available)	Land Area (Hectares)*	Description of Employment Conversion Request (as described by proponent)
CNR-01	Brock	Multiple lots on the east of Sideroad 18/Laidlaw Street, south of the Beaver River Wetland Trail, Cannington	3.02	To re-designate from Employment Area to permit residential uses (35 single detached dwellings).
CNR-02	Whitby	1151 Dundas Street West	2.91 or 4.10	To re-designate one of the two identified areas on the site from Employment Area to permit either a mixed-use development of high- density residential uses (873 units) and ground floor non-residential uses (parcel option A) or a high-density residential development of 1,230 units (parcel option B). It has since been confirmed that parcel option A is the proponents preferred option.
CNR-03	Ajax	275 Westney Road South	1.8	To re-designate from Employment Area to permit a mixed-use development of high density residential (1000 units) and commercial uses (805 sq. m) within the proposed Ajax Major Transit Station Area boundary.

Conversion Request-ID	Municipality	Site Location (Address, if available)	Land Area (Hectares)*	Description of Employment Conversion Request (as described by proponent)
CNR-04	Ajax	1901 Harwood Avenue North	1.04	To re-designate from Employment Area to permit a mixed-use development of residential (400 units) and employment uses (1,858 sq. m.). The southern edge of the property is proposed to remain as Employment Area.
CNR-05	Oshawa	305 Columbus Road West	25.3	To re-designate from Employment Area to permit residential uses. Request includes lands outside of proponent's ownership. Proposal would enable the development of 750 to 1,062 units on the lands owned by the proponent.
CNR-06	Whitby	Lands north of Victoria Street & west of Montecorte Street (Part of Lot 30, Con. 1 and Lot 31, Con. 1)	18.0	To re-designate from Employment Area to permit a mixed-use development of residential (4,900 units) and at-grade retail and service uses.

Conversion Request-ID	Municipality	Site Location (Address, if available)	Land Area (Hectares)*	Description of Employment Conversion Request (as described by proponent)
CNR-07	Ajax	Northeast and Southeast corners of Salem Road & Kerrison Drive (Part of Lot 6, Concession 2)	11.8	To re-designate from Employment Area to Regional Centre to permit a mixed-use development of high-density residential (2,873 units, of 171 assisted and 470 seniors housing units) and non-residential uses including office, gym, hotel, medical, retail, community, convention, movie theatre (43,175 sq. m). The eastern portion of the site is proposed to remain as Employment Area.
CNR-08 *note: a submission form was not received for this request	Whitby	1730 Dundas Street West	2.21	To re-designate a portion of the subject lands fronting Dundas Street West from Employment Areas to Living Areas to permit a mixed-use development including a seniors' building.
CNR-09	Ajax	South side of Bayly Street East, east of Shoal Point Road (Part of Lot 4, Range 3)	1.71	To re-designate from Employment Area to permit residential uses (85 townhouse dwellings).

Conversion Request-ID	Municipality	Site Location (Address, if available)	Land Area (Hectares)*	Description of Employment Conversion Request (as described by proponent)
CNR-10	Pickering	1802 and 1902 Bayly Street and 2028 Former Kellino Street (referred to as "Durham Live Lands")	90.5	To re-designate a portion of the lands from Employment Area to add residential (up to 1,650 units inclusive of a component of affordable housing units) and retail uses (up to 32,500 sq. m.) Note: A Minister's Zoning Order has since been issued for these lands granting residential land use permission.
CNR-11	Clarington	1766 Baseline Rd, (Courtice)	11.08 **overlaps with CNR-41	To re-designate from Employment Area to permit mixed-use residential (1,097 units) and non-residential uses include office, commercial and retail (37,660 sq. m.)
CNR-12	Whitby	1275 Dundas Street West	5.51	To re-designate the subject lands from Employment Area to permit mixed-use residential (200 units) and office/commercial development (90,000 sq. m.)
CNR-13	Brock	276 Cameron Street East, (Cannington)	13.62	To re-designate the subject lands from Employment Area to Living Area to permit residential uses.

Conversion Request-ID	Municipality	Site Location (Address, if available)	Land Area (Hectares)*	Description of Employment Conversion Request (as described by proponent)
CNR-14	Ajax	1,3,5 & 7 Rossland Road East and 901 Harwood Ave. North	3.9	To re-designate the subject lands from Employment Area to Living Area to permit residential development (Phase 1 approximately 275 to 300 units with further intensification potential over the long term).
CNR-15	Ajax	1401 Harwood Avenue North	6.1	To re-designate from Employment Area to Living Area to permit the development of townhouses and a retirement/long term care facility. Note: A Minister's Zoning Order (438/20) has been issued permitting the retirement and long-term care component of the request.
CNR-16	Brock	950 Concession Road 5 (Part of Lot 15, Concession 4)	31.68	To re-designate from Employment Area to Living Area to permit residential development (approximately 200 units)
CNR-17	Scugog	1520, 1540 and 1580 Reach Street	31.0	To re-designate a portion of the property from Employment Area to Living Area to permit a mixed-use development.
CNR-18	Oshawa	204 to 230 Cordova Road and 742 and 744 Oxford Street	0.64 **overlaps with CNR-45	To re-designate from Employment Area to Living Area to permit residential development.

Conversion Request-ID	Municipality	Site Location (Address, if available)	Land Area (Hectares)*	Description of Employment Conversion Request (as described by proponent)
CNR-19	Ajax	250 Rossland Road East	6.95	To re-designate from Employment Area to permit a mixed-use development of high- density residential (1,090 units) and non- residential uses, including office and retail (24,343 sq. m.).
CNR-20	Ajax	650 Beck Crescent	0.69	To re-designate from Employment Area to permit a mixed-use development of high density residential (200 units) and office (5,420 sq. m.).
CNR-21	Ajax	493 Bayly Street West	0.9	To be included in the boundary of the Ajax Major Transit Station Area and to permit a mixed-use development of high density residential (1,100 units) and non-residential uses, including service, commercial, office and retail (1,858 sq. m.)

Conversion Request-ID	Municipality	Site Location (Address, if available)	Land Area (Hectares)*	Description of Employment Conversion Request (as described by proponent)
CNR-22	Ajax	190 Westney Road South	0.6	To be included in the boundary of the Ajax Major Transit Station Area and to permit a mixed-use development of high density residential (1,100 units) and non-residential uses, including service, commercial, office, retail, and supermarket (2,787 sq. m.). Note: the subject site is already within the Ajax GO Station Mixed Use Area as per the Town of Ajax Official Plan and the submission is requesting higher residential densities be permitted.
CNR-23	Brock	Beaver Avenue, Beaverton (Part of Lots 11 and 12, Concession 5, Thorah)	7.6	To re-designate from Employment Area to permit residential development (103 single detached and semi-detached dwellings and 120 apartment units) in the southern portion of the existing Employment Area.
CNR-24	Whitby and Oshawa	North and south sides of Stellar Drive, west of Thornton Road South	34.0	To be included in the boundary of the Thornton's Corner Major Transit Station Area and allow for associated mixed-use permissions.

Conversion Request-ID	Municipality	Site Location (Address, if available)	Land Area (Hectares)*	Description of Employment Conversion Request (as described by proponent)
CNR-25	Whitby	North and south sides of Stellar Drive, immediately east of the Durham College Whitby campus	12.5	To be included in the boundary of the Thornton's Corner Major Transit Station Area and allow for associated mixed-use permissions.
CNR-26	Clarington	1305 Trulls Road (East of Trulls Road, north of the CP Rail line)	26.69 **overlaps with CNR-41	To be included in the boundary of the Courtice Major Transit Station Area and allow for associated mixed-use permissions.
CNR-27	Clarington	1246 Prestonvale Road	3.24 **overlaps with CNR-40	To re-designate a portion of the site from Employment Area to allow for residential uses as per the Southwest Courtice Secondary Plan, including approximately 100 low density units on the applicant's property.
CNR-28	Ajax	221 Church Street South (Annandale Golf Course)	25.4	To re-designate from Employment Area to introduce additional employment, retail and residential uses on the developable portion of the subject lands.
CNR-29	Whitby	East side of Anderson Street, directly north of Highway 407.	3.22	To re-designate from Employment Area to permit a mixed-use development including residential (305 retirement residential units) and commercial, office, and daycare uses (5,841 sq. m.).

Conversion Request-ID	Municipality	Site Location (Address, if available)	Land Area (Hectares)*	Description of Employment Conversion Request (as described by proponent)
CNR-30	Clarington	1593 Bloor Street and 1614 Trulls Road	45.0	To re-designate from Employment Area to permit residential uses (ranging from low to medium density) to be further determined through an extension to the Southeast Courtice Secondary Plan.
CNR-31	Ajax	493 and 509 Bayly Street East, and surrounding lands	2.0	To re-designate the subject property to Living Area with the Regional Corridor Overlay. The submission also encourages the Region to consider the conversion of the surrounding lands on the south side of Bayly Street between Shoal Point Road to Audley Road.
CNR-32	Brock	North side of Concession Road 5, approximately 500 m east of Osborne Road, in the Village of Beaverton	4.34	To re-designate from Employment Area to permit residential uses (46 single detached and 47 townhouse units).
CNR-33	Ajax	1541 Harwood Avenue North	1.1	To re-designate from Employment Area to Living Area to permit residential uses (up to 77 medium density units).
CNR-34	Ajax	479 Bayly street east (East of Shoal Point Road)	2.3	To re-designate from Employment Area to Living Area and permit residential (up to 99 townhouse units) / mixed uses.

Conversion Request-ID	Municipality	Site Location (Address, if available)	Land Area (Hectares)*	Description of Employment Conversion Request (as described by proponent)
CNR-35	Ajax	500 Salem Road North	1.67	To re-designate from Employment Area to permit residential uses (120 retirement units)
CNR-36	Whitby	1629, 1635, 1650, 1741, 1751 and 1761 Victoria Street East (Thickson Ridge)	16.93	To maintain/expand existing retail permissions and introduce residential uses that includes an initial proposal of approximately 500 units and seeking additional permissions for high density mixed use residential for the balance of the site.
CNR-37	Clarington	Lands on the west side of Courtice Road, directly north of the proposed Courtice GO Train station (Part of Lots 29 and 30, Concession 1, Darlington)	46.31 **overlaps with CNR-41	To re-designate the lands to permit residential, mixed residential/employment uses, major retail and commercial/ employment uses within the proposed Courtice MTSA boundary.
CNR-38	Clarington	1218 Trulls Road	23.8	To re-designate from Employment Area to permit residential, mixed residential/employment uses, major retail and commercial/employment uses west of the proposed Courtice MTSA boundary.

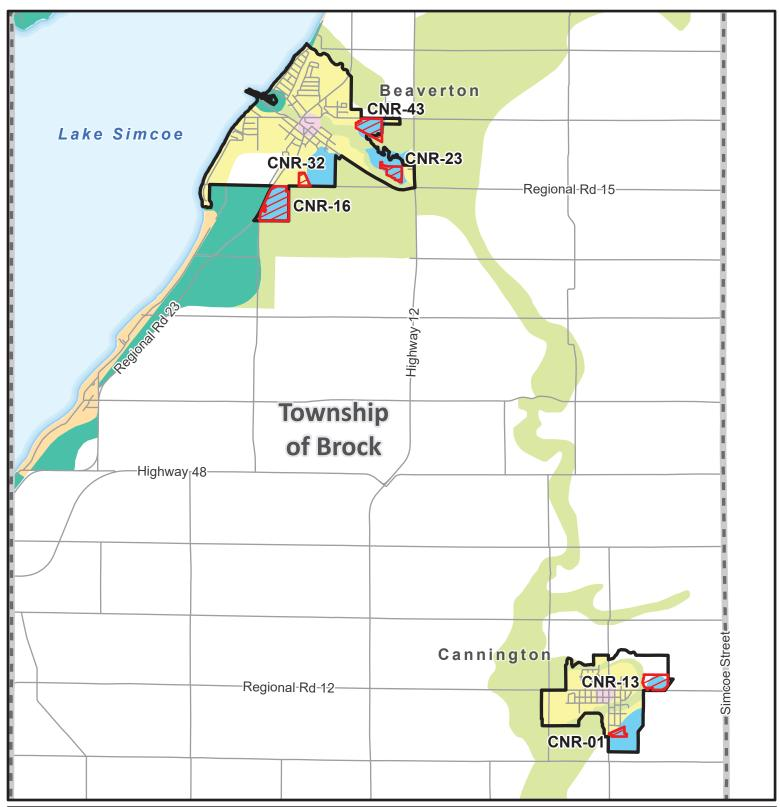
Conversion Request-ID	Municipality	Site Location (Address, if available)	Land Area (Hectares)*	Description of Employment Conversion Request (as described by proponent)
CNR-39	Oshawa	2380 Ritson Road and 2867 Bridle Road	10.33	To re-designate from Employment Area to permit mixed residential (up to 630 units) and non-residential uses including commercial, retail, and employment uses (23,000 sq. m.).
CNR-40	Clarington	Lands west of Robinson Creek, south of the future extension of Fenning Drive, north of Highway 401 (Southwest Courtice Secondary Plan)	36.91 **overlaps with CNR-27	To re-designate from Employment Area to: permit low density and medium density residential uses of approximately 1,200 units. recognize other existing uses such as a cemetery expansion, parkland, green space, stormwater management facilities preserve the opportunity of a future Highway 401 interchange currently slated within both the Clarington and Regional Official Plans.
CNR-41	Clarington	Courtice Major Transit Station Area	189.72 **overlaps with CNR-11, CNR-26 and CNR-37	To convert the entirety of the MTSA lands to a high-density mixed-use development. Request includes lands that are outside the Urban Area Boundary, located on the east side of Courtice Road. A related Settlement Area Boundary expansion request has also been submitted to the Region for these lands.

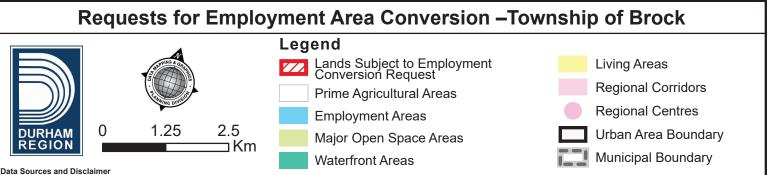
Conversion Request-ID	Municipality	Site Location (Address, if available)	Land Area (Hectares)*	Description of Employment Conversion Request (as described by proponent)
CNR-42	Clarington	1447 Prestonvale Road	8.8	To re-designate from Employment Area to permit single detached residential dwellings in proximity to the existing residences to the west of the property.
CNR-43	Brock	Lands on the south side of Main Street, approximately 600 metres west of Highway 12 (Part of Lot 12, Concession 5, Thorah)	15.98	To re-designate from Employment Areas to permit residential development (single family dwellings).
CNR-44 *note: a submission form was not received for this request	Clarington	Lands on the north side of the CNR rail line, west of Trulls Road (Part of Lot 32, Concession 1, Darlington)	17.43 **overlaps with CNR-30	To re-designate from Employment Areas to permit residential uses.

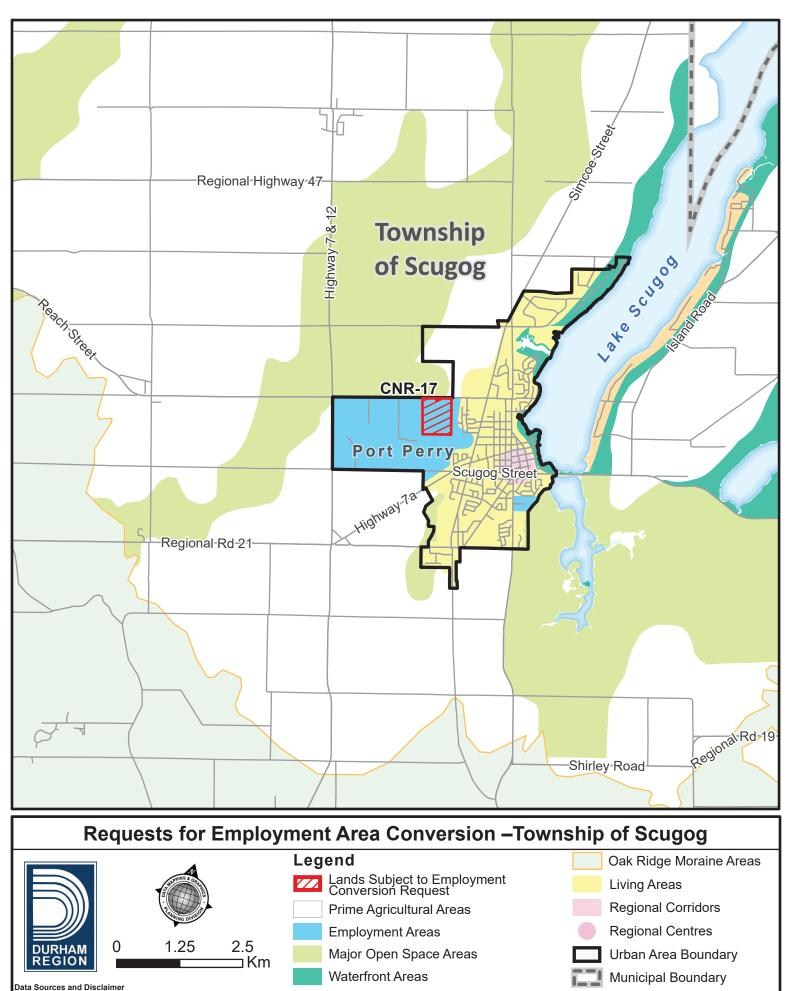
Conversion Request-ID	Municipality	Site Location (Address, if available)	Land Area (Hectares)*	Description of Employment Conversion Request (as described by proponent)
CNR-45	Oshawa	204, 210, 214, 218, 226, 230, 240 and 248 Cordova Road, 700, 742 and 744 Oxford Street, and 178-228 Valencia Road including 0 Valencia Road and the City-owned Oxford Street road allowance north of Valencia Road.	3.37 **overlaps with CNR-18	To re-designate lands from Employment Areas to Living Areas to permit a Regeneration Area in the Oshawa Official Plan.
CNR-46	Oshawa	North of Highway 407 East between Thornton Road North and Simcoe Street North.	30.56 ** overlaps with CNR-05	To re-designate lands from Employment Areas to Major Open Space Areas to reflect the intended purpose of the lands as Species at Risk habitat compensation.
CNR-47	Oshawa	North of Highway 401 between the CP rail line and the Oshawa-Whitby boundary.	49.36 ** overlaps with CNR-24	To re-designate for mixed-use development (i.e. both residential and non-residential uses).

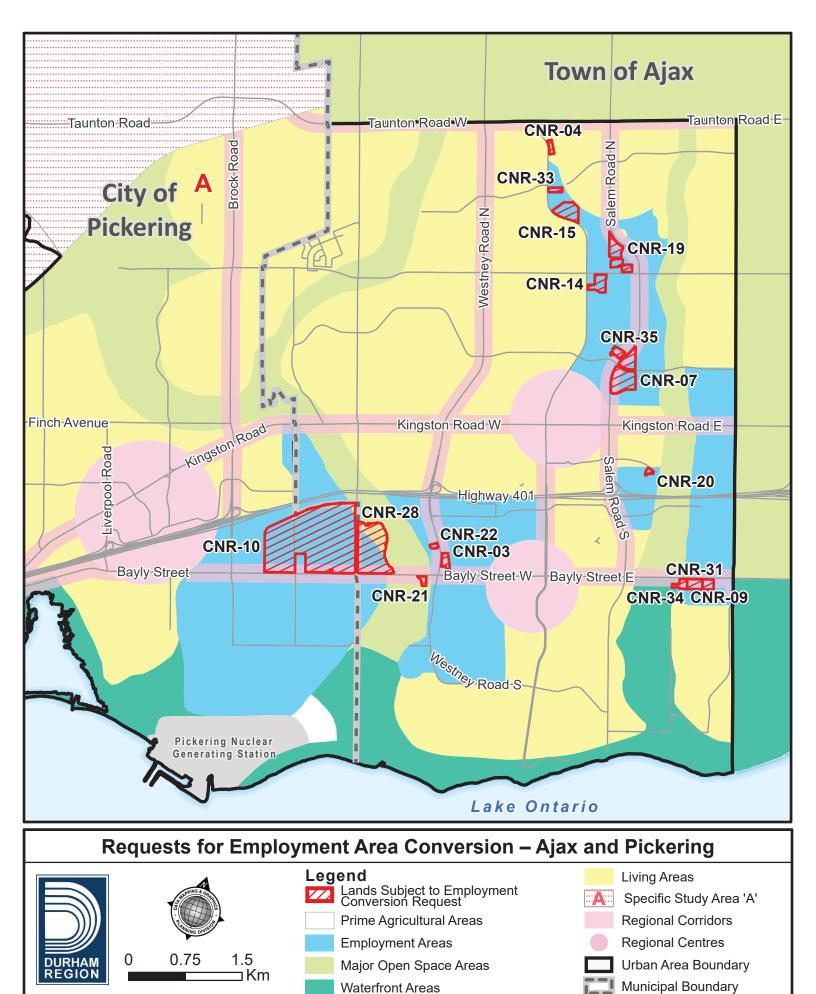
* Land area as indicated in the conversion request Submission Form as provided by the proponent. Staff have estimated the land area where it was not provided or appeared to be incorrect.

** Conversion requests with this notation indicates that more than one Submission was made for the corresponding land.

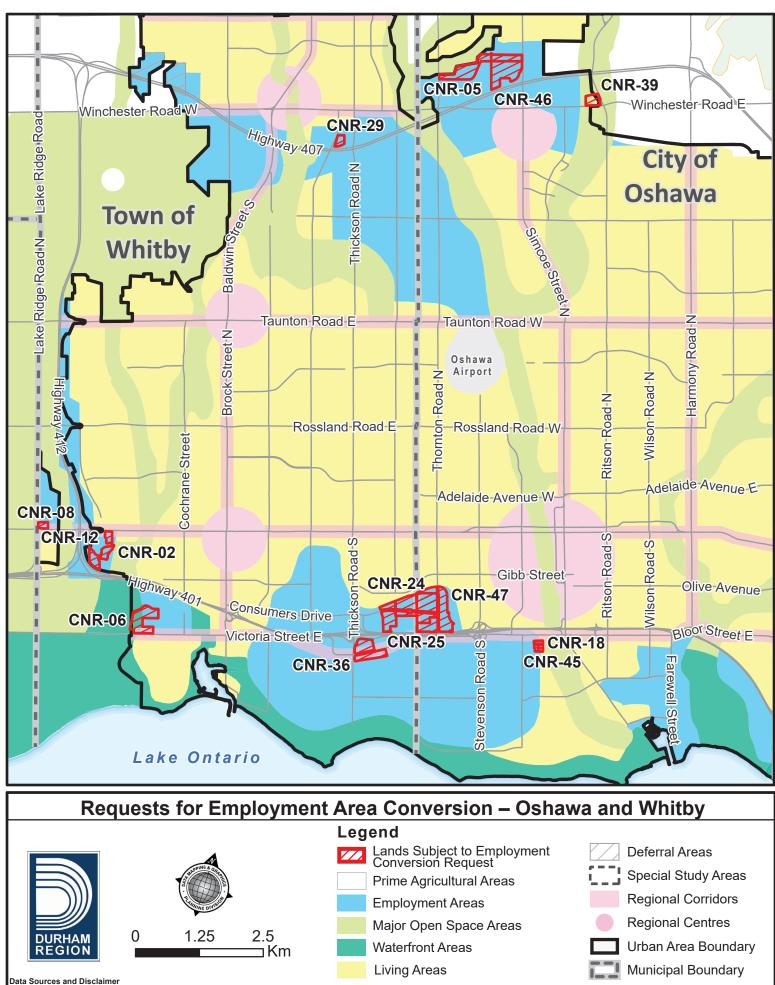


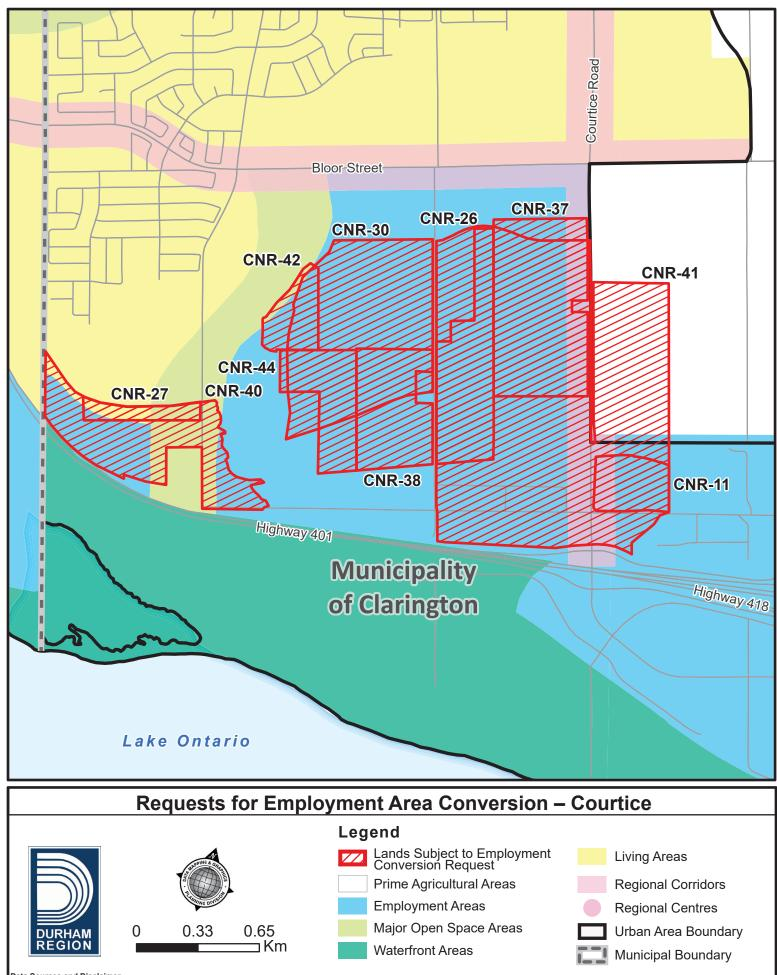






Data Sources and Disclaimer





Data Sources and Disclaimer

Criterion/ Requirement	Growth Plan, 2019	Durham Regional Official Plan	Enhancements/Additional Considerations
Demonstration of Need for the Expansion	 2.2.8.2: A settlement area boundary expansion may only occur through a municipal comprehensive review where it is demonstrated that: a) based on the minimum intensification and density targets in this Plan and a lands needs assessment undertaken in accordance with policy 2.2.1.5, sufficient opportunities accommodate forecasted growth to the horizon of this plan are not available through intensification and in the designated greenfield areas: i) within the upper- or single tier municipality, and ii) within the applicable lower-tier municipality; b) the proposed expansion will make available sufficient lands not exceeding the horizon of this Plan, based on the analysis provided in 	 7.3.11 Expansions to the Urban Area boundaries beyond those shown on Schedule 'A' – Regional Structure shall only occur through a comprehensive review of this Plan having regard for the following: e) the population and employment forecasts established by the Plan; f) the growth management objectives of Policy 7.3.9; (refers to minimum intensification target, minimum designated greenfield area density target, and target employment growth for employment areas); g) the ability to provide for a minimum 10-year housing and employment land needs Regionwide, with logical and sequential development patterns. Where an area municipality has no opportunities for Urban Area Boundary expansion, this policy shall not be construed to provide 	Evaluation will implement the requirements of the Growth Plan, 2019, where the Regional Official Plan reflects targets from the Growth Plan, 2006 and are therefore out of date and require updates (forecast, horizon, density and intensification targets, unit supply)

Appendix C: Settlement Area Boundary Expansion – Evaluation Criteria

Criterion/ Requirement	Growth Plan, 2019	Durham Regional Official Plan	Enhancements/Additional Considerations
	policy 2.2.8.2 a), while minimizing land consumption, and c) the timing of the proposed expansion and the phasing of development within the designated greenfield area will not adversely affect the achievement of the minimum intensification and density targets in the Plan, as well as the other policies of this Plan.	 justification for Employment Area designation conversions to satisfy residential unit demand on an area municipal basis; n) the ability of the existing designated Urban Area land base to accommodate the growth forecasts of Policy 7.3.3 in accordance with relevant density and intensification targets of this Plan; o) the expansion makes available sufficient lands for a time horizon not exceeding 20 years; 	
Determining most appropriate locations for expansion based on Feasibility	2.2.8.3: Where the need for a settlement area boundary expansion has been justified in accordance with policy 2.2.8.2, the feasibility of the proposed expansion will be determined based on the comprehensive application of all of the policies of this Plan, including the following:	7.3.11: Expansions to the Urban Area boundaries beyond those shown on Schedule 'A' – Regional Structure shall only occur through a comprehensive review of this Plan having regard for the following:	
Feasibility – infrastructure and public service facilities	2.2.8.3 a) there is sufficient capacity in existing or planned infrastructure and public service facilities;	7.3.11 c) existing or committed infrastructure;	Proximity to existing or planned transit and active transportation infrastructure.

Criterion/ Requirement	Growth Plan, 2019	Durham Regional Official Plan	Enhancements/Additional Considerations
Feasibility – infrastructure and public service facilities	2.2.8.3 b) the infrastructure and public service facilities needed would be financially viable over the full life cycle of these assets;	7.3.11 d) financial capability of the Region;	The need to expand or extend public infrastructure is minimized.
Feasibility – water, wastewater, and stormwater.	2.2.8.3 c) the proposed expansion would be informed by applicable water and wastewater master plans or equivalent and stormwater master plans or equivalent, as appropriate;	7.3.11 j) the ability to service the area with full municipal water and sewerage services.	
Feasibility – watershed conditions, water resource system	2.2.8.3 d) the proposed expansion, including the associated water, wastewater and stormwater servicing, would be planned and demonstrated to avoid, or if avoidance is not possible, minimize and mitigate any potential negative impacts on watershed conditions and the water resources system, including the quality and quantity of water.		
Feasibility – key hydrologic areas and Natural Heritage System for the Growth Plan, other environmental areas/features	2.2.8.3 e) key hydrological areas and the Natural Heritage System for the Growth Plan should be avoided where possible;	7.3.11 b) impact on the natural environment in accordance with the relevant policies of Section 2;	

Criterion/ Requirement	Growth Plan, 2019	Durham Regional Official Plan	Enhancements/Additional Considerations
Feasibility – Prime Agricultural Areas	 2.2.8.3. f) prime agricultural areas should be avoided where possible. To support the Agricultural System, alternative locations across upper- or single-tier municipality will be evaluated, prioritized and determined based on avoiding, minimizing and mitigating the impact on the Agricultural System and in accordance with the following: i) expansion into specialty crop areas is prohibited; ii) reasonable alternatives that avoid prime agricultural areas are evaluated; and iii) where prime agricultural areas cannot be avoided, lower priority agricultural lands are used; 	7.3.11 h) where possible, avoid prime agricultural areas, and as an alternative consider lower priority lands in prime agricultural areas. Where it is not possible to avoid prime agricultural lands, the location of urban boundaries will make use of natural or man-made features such as road allowances, valley lands and other natural features to mitigate potential conflicts between urban and agricultural uses;	
Feasibility – Impacts on Agricultural uses	2.2.8.3 g) the settlement area to be expanded is in compliance with the minimum distance separation formulae;		
Feasibility – Impacts on Agricultural uses	2.2.8.3 h) any adverse impacts on the agri-food network, including agricultural operations, from		

Criterion/ Requirement	Growth Plan, 2019	Durham Regional Official Plan	Enhancements/Additional Considerations
	expanding settlement areas would be avoided, or if avoidance is not possible, minimized and mitigated as determined through an agricultural impact assessment;		
Feasibility – Resources and Public Health and Safety	2.2.8.3 i) the policies of Section 2 (Wise Use and Management of Resources) and 3 (Protecting Public Health and Safety of the PPS are applied;	7.3.11 i) the aggregate resource capability of the area;	
Feasibility – Other provincial plans and source protection plans	2.2.8.3 j) the proposed expansion would meet any applicable requirements of the Greenbelt, Oak Ridges Moraine Conservation, Niagara Escarpment, and Lake Simcoe Protection Plans and any applicable source protection plan;		
Feasibility – Greenbelt Plan limitations	 2.2.8.3 k) within the Protected Countryside in the Greenbelt Area: i. the settlement area to be expanded is identified in the Greenbelt Plan as a Town/Village; ii. the proposed expansion would be modest in size, representing no more than a 5 per cent increase in the 	7.3.11 k) for Urban Areas located within the Protected Countryside of the Greenbelt Plan Area, subsequent to the 10-year Greenbelt Plan review, the environmental assessment in support of expanded sewage and water services must be completed or approved prior to amending the Urban Area boundary, and the	

Criterion/ Requirement	Growth Plan, 2019	Durham Regional Official Plan	Enhancements/Additional Considerations
	geographic size of the settlement area based on the settlement area boundary delineated in the applicable official plan as of July 1, 2017, up to a maximum size of 10 hectares, and residential development would not be permitted on more than 50 per cent of the lands that would be	expansion must not extend into the Greenbelt Natural Heritage System, and the expansion is subject to the relevant provisions of the Greenbelt Plan. 7.3.11 I) Urban Areas outside the Greenbelt Plan Area are not permitted to expand into the	
	added to the settlement area; iii. the proposed expansion would support the achievement of complete communities or the local agricultural economy; iv. the proposed uses cannot be	Greenbelt Plan Area;	
	 reasonably accommodated within the existing settlement area boundary; v. the proposed expansion would be serviced by existing municipal water and wastewater systems without impacting future intensification opportunities in the existing 		
	settlement area; and, vi. expansion into the Natural Heritage System that has been identified in the Greenbelt Plan is prohibited.		

Criterion/ Requirement	Growth Plan, 2019	Durham Regional Official Plan	Enhancements/Additional Considerations
		7.3.11 a) The Regional Structure established by this Plan	The Settlement Area Boundary Expansion represent a contiguous, orderly, and logical expansion to the existing Settlement Area Boundary.
		 7.3.11 p) where a comprehensive review of this Plan includes consideration of lands for Urban Area expansion within the City of Pickering east of the Pickering Airport lands, outside of the Greenbelt Plan, the following additional matters will be assessed and evaluated at that time: i. the amount and rate of development that has occurred in the Seaton Community; and ii. the preparation and completion of a watershed plan update for the East Duffin and Carruthers Creek watersheds. 	
			The Settlement Area Boundary Expansion

Criterion/ Requirement	Growth Plan, 2019	Durham Regional Official Plan	Enhancements/Additional Considerations
			contributes to context
			appropriate population
			and employment growth
			that considers balance and
			distribution across the
			Region.

Appendix D: Requests for Boundary Expansion

Current Requests for Settlement Area Boundary Expansion as of February 1, 2021.

Conversion Request-ID	Municipality	Site Location (Address, if available)	Land Area (Hectares)*	Description of Settlement Area Boundary Expansion Request (as described by proponent)
BER-1	Whitby	Part of Lots 25, 26, 27 and 28, Concession V	4.2	Include the lands in the vicinity of the Brooklin Secondary Plan Area that are outside of the Greenbelt Plan within the Urban Boundary.
BER-2	Clarington	Lands east of Courtice Road to the future Highway 418	171.2	Include the lands in the Urban Boundary as Employment Areas.
BER-3	Clarington	521 and 531 Rundle Road	10.7	Include the lands in the Urban Boundary as Employment Areas in order to permit industrial uses, including a motor vehicle wrecking yard and prestige industrial uses.
BER-4	Clarington	Lot 29, Concession 4, Orono	2.8	Include the balance of the property in the Urban Boundary.
BER-5	Pickering	North Part of Lot 6, Concession 6	8.5 **overlaps with BER-13	Include the lands in the Urban Boundary as originally envisioned during the Region's previous Municipal Comprehensive Review.

Conversion Request-ID	Municipality	Site Location (Address, if available)	Land Area (Hectares)*	Description of Settlement Area Boundary Expansion Request (as described by proponent)
BER-6	Scugog	Lands bound by the existing Port Perry Urban Boundary, Hwy 7A, King Street and the Hamlet of Manchester	95	Include the lands in the Urban Boundary to permit a new community comprised of residential, mixed use, community uses and natural heritage features to accommodate approximately 4,800 residents and 200 population-related jobs.
BER-7	Clarington	0 Courtice Road (east side of Courtice Road, north side of the existing rail corridor)	35.5 **overlaps with BER-2	Include the lands in the Urban Boundary as part of the Courtice Major Transit Station Area to permit a mixed-used, transit- oriented, development proposal.
BER-8	Uxbridge	7370 Centre Road, Uxbridge	39.7 (Already within the Uxbridge Urban Area)	Remove the lands from Special Study Area 6 designation in the ROP, increase the urban population for the Uxbridge Urban Area to 20,000, and permit private communal services on lands within the Urban Area to allow development to occur on the Phase 2 Uxbridge lands. The development of the subject property would accommodate 566 units.
BER-9	Scugog	Part of Lots 21 and 22, Concession 8, Port Perry	19.8	Resolve outstanding deferral D5-1 to the Scugog Official Plan which deferred the approval of the inclusion of the subject lands within the Port Perry Urban Boundary.

Conversion Request-ID	Municipality	Site Location (Address, if available)	Land Area (Hectares)*	Description of Settlement Area Boundary Expansion Request (as described by proponent)		
BER-10	Whitby and Oshawa	550 Columbus Road East, Whitby & 654 Columbus Road West, Oshawa	93.8	Include the lands in the Urban Boundary as Living Areas.		
BER-11	Scugog	14611 Old Scugog Road, Blackstock	27.48	Resolve deferral D2-1 to the Scugog Official Plan by rounding out the boundaries of the Hamlet of Blackstock to include a portion of the subject property within the Hamlet boundaries.		
BER-12	Pickering	All lands within the City of Pickering that meet a certain set of criteria	Specific lands were not identified, and therefore are not currently mapped	Pickering Council request that Durham consider all lands meeting a certain set of criteria within the City of Pickering for inclusion within the Urban Boundary.		
BER-13	Pickering	Lands known as North East Pickering, generally bound by Highway 7, Concession Road 8, Westney Road and Lake Ridge Road	1,650 **overlaps with BER-05, 14, 16 and 23	Include the lands in the Urban Boundary with appropriate designations to permit a community that would accommodate approximately 60,000 residents and 10,500 population related jobs, as well as 33,000 employment related jobs.		
BER-14	R-14 Pickering 3060 Highway 7		40.2 **overlaps with BER-13	Expression of interest to include the lands in the Urban Boundary. Further details to be provided.		

Conversion Request-ID	Municipality	Site Location (Address, if available)	Land Area (Hectares)*	Description of Settlement Area Boundary Expansion Request (as described by proponent)
BER-15	Oshawa	2630 Harmony Road	0.8	Include the lands in the Urban Boundary to permit up to 100 stacked Townhouses.
BER-16	Pickering	4015 and 4025 Salem Road	4.1 **overlaps with BER-13	Include the lands in the Urban Boundary and designate as Regional Centre as considered by the Region during the previous Municipal Comprehensive Review.
BER-17	Whitby	555 Winchester Road West	8.42	Include the lands, which are outside of the Greenbelt Plan boundary, within the Urban Boundary.
BER-18	Oshawa	201 Columbus Road East	26.3	Expression of interest to include the lands in the Urban Boundary. Further details to be provided.
BER-19	Clarington	Lands on the east side of George Burley Street, south of Highway 2, Newtonville	3.19	Include the subject lands within the boundary of the Hamlet of Newtonville.
BER-20	Clarington	1037 and 1067 Arthur Street, Newcastle	5.6	Include the lands within the Urban Boundary as Living Areas to develop 40 townhouse dwellings.

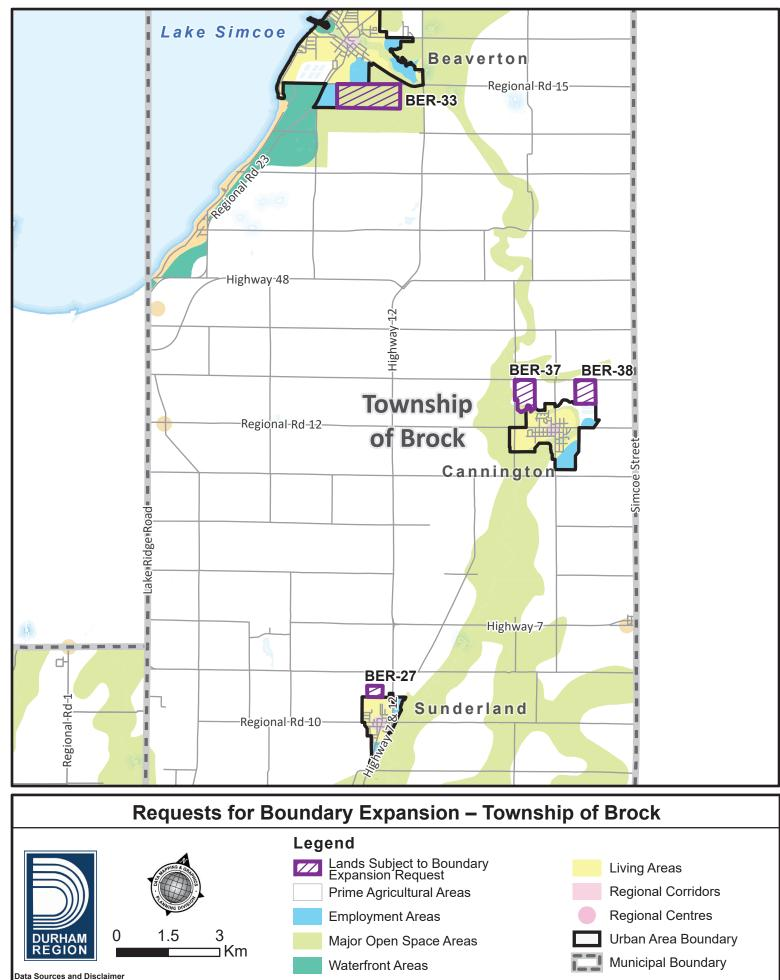
Conversion Request-ID	Municipality	Site Location (Address, if available)	Land Area (Hectares)*	Description of Settlement Area Boundary Expansion Request (as described by proponent)				
BER-21	Pickering	3580 Audley Road, Hamlet of Kinsale	6.8	Include the remainder of the subject lands within the boundary of the Hamlet of Kinsale to allow the development of a 7 lot plan of subdivision on private services.				
BER-22	Clarington	1835 Bloor Street and 1775 Bloor Street	50.6 **overlaps with BER-02	Expression of interest to include the lands within the Urban Boundary.				
BER-23	Pickering	Part of Lots 9, 10 and 11, Concession 5	77.42 **overlaps with BER-13	Include the subject lands that are outside of the Greenbelt Plan within the Urban Boundary as Living Areas.				
BER-24	Clarington	Part of Lots 5, 6, and 7, Concession 2 (Bowmanville)	113.5	Include the subject lands within the Urban Boundary as Living Areas.				
BER-25	Oshawa	2676 Harmony Road North	5.6	Include the subject lands within the Urban Boundary.				
BER-26			43.3	Include the balance of the subject lands within the Urban Boundary.				

Conversion Request-ID	Municipality	Site Location (Address, if available)	Land Area (Hectares)*	Description of Settlement Area Boundary Expansion Request (as described by proponent)				
BER-27	Brock	Lands south of Brock Concession Road 7, west of Highway 12 (Sunderland)	14.0	Include the subject lands within the Urban Boundary as Living Areas				
BER-28	Clarington	2258 Highway #2 (Bowmanville)	12.5	Include the subject lands within the Urban Boundary.				
BER-29	Clarington	1546 Cobbledick Road, Newcastle	72.0	Request the Region to review the Special Study Area 2 designation of the ROP, including updated land use permissions.				
BER-30	Scugog	Deferral Area D2-2 to the Scugog Official Plan	70.7	Request that Deferrals to the Scugog Official Plan Hamlet of Caesarea be resolved through the ROP review.				
BER-31	Scugog	Deferral Areas D2-1 and D5-1 to the Scugog Official Plan	47.28 **overlaps with BER-11 & BER-09	Request that Deferrals to the Scugog Official Plan for the Port Perry Urban Area and the Hamlet of Blackstock be resolved through the ROP review.				
BER-32	Whitby	Olpi Hills Court, Hamlet of Ashburn	3.8	Expression of interest to include the subject lands within the boundary of the Hamlet of Ashburn.				

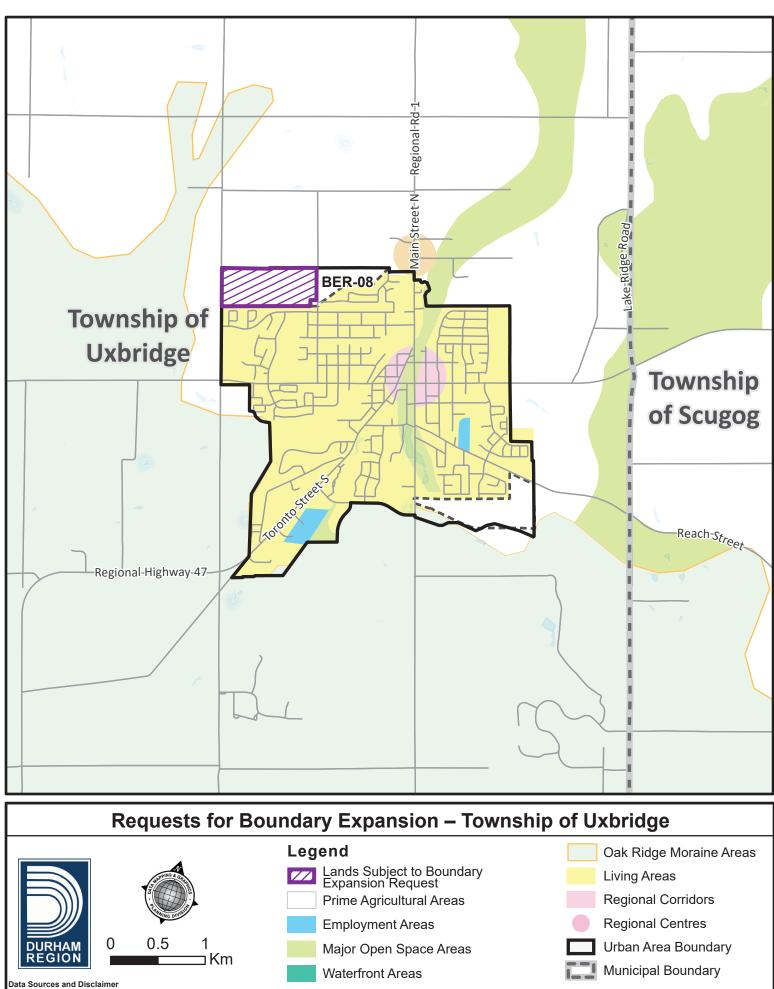
Conversion Request-ID	Municipality	Site Location (Address, if available)	Land Area (Hectares)*	Description of Settlement Area Boundary Expansion Request (as described by proponent)
BER-33	Brock	Lands on the south side of Thorah Concession Road 5 (RR-15), west of Highway 12.	128.3	Expression of interest to include the subject lands within the Urban Boundary as Employment Areas.
BER-34	Clarington	72 Ormiston Street and Part of Lot 17, Concession 5 near the Hamlet of Hampton.	14.3	Request that the Deferrals to the Clarington Official Plan be resolved to include the subject lands within the Hamlet of Hampton, and to also include adjacent lands to the west within the Hamlet boundary, to permit the development of a 13 Lot Plan of Subdivision.
BER-35	Clarington	2825 Hancock Road, Courtice	1.4	Include the subject lands within the Urban Boundary.
BER-36	Clarington	2298 Highway 2, Bowmanville	3.9	Include the subject lands within the Urban Boundary.
BER-37	Brock	C21605 Sideroad 18A, north west of Cannington.	47.7	Include the subject lands within the Urban Boundary.
BER-38	Brock	C2130 Concession 13, north east of Cannington.	40.5	Include the subject lands within the Urban Boundary.

* Land area as indicated in the conversion request Submission Form as provided by the proponent. Staff have estimated the land area where it was not provided or appeared to be incorrect.

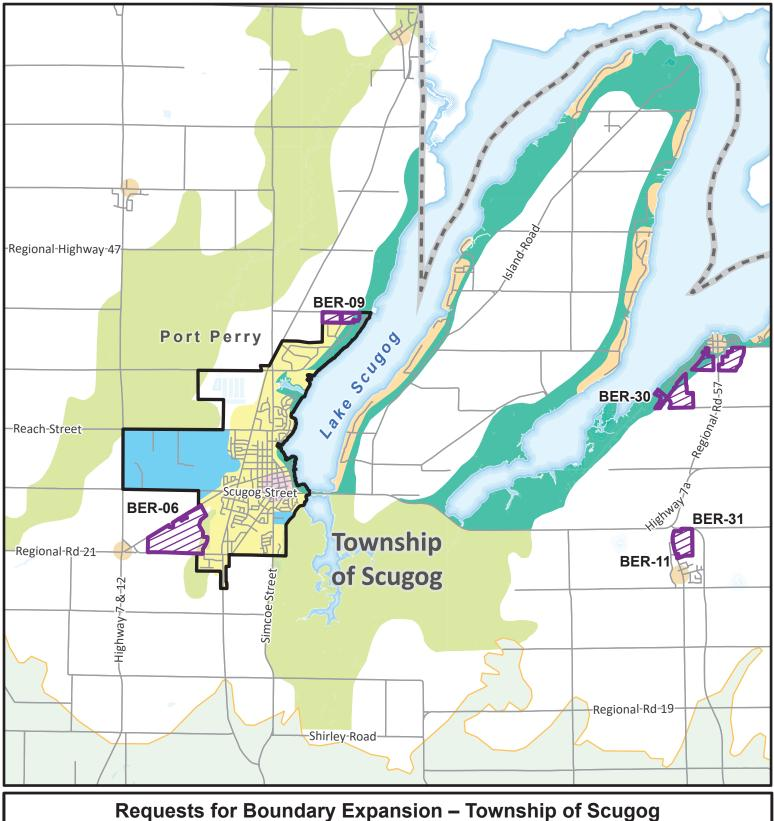
** Requests with this notation indicates that more than one Submission was made for the corresponding land.

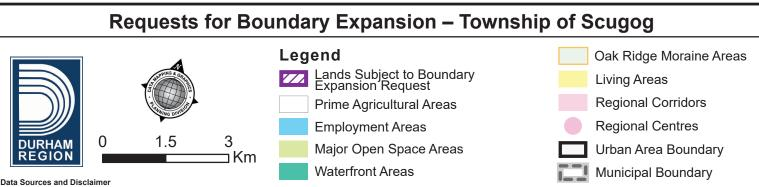


Bata Sources and Disclamer Regional Official Plan, Schedule 'A' composite, 2017 consolidation. This map has been produced from a variety of sources. The Region of Durham does not make any representations concerning the accuracy, likely results, or reliability of the use of the materials. The Region hereby disclaims all representations and warranties. Digital cartography by The Regional Municipality of Durham, Planning and Economic Development Department, 2019. All rights reserved. May not be reproduced without permission.

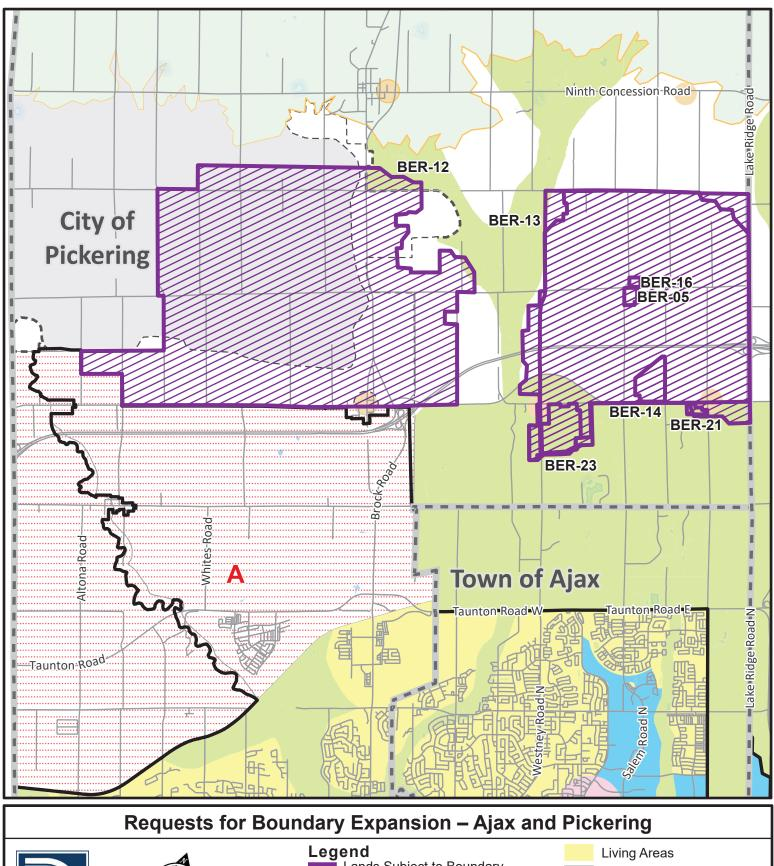


Regional Official Plan, Schedule 'A' composite, 2017 consolidation. This map has been produced from a variety of sources. The Region of Durham does not make any representations concerning the accuracy, likely results, or reliability of the use of the materials. The Region hereby disclaims all representations and warranties. Digital cartography by The Regional Municipality of Durham, Planning and Economic Development Department, 2019. All rights reserved. May not be reproduced without permission.





Regional Official Plan, Schedule 'A' composite, 2017 consolidation. This map has been produced from a variety of sources. The Region of Durham does not make any representations concerning the accuracy, likely results, or reliability of the use of the materials. The Region hereby disclaims all representations and warranties. Digital cartography by The Regional Municipality of Durham, Planning and Economic Development Department, 2019. All rights reserved. May not be reproduced without permission.





Lands Subject to Boundary Expansion Request Prime Agricultural Areas Employment Areas Major Open Space Areas



Municipal Boundary

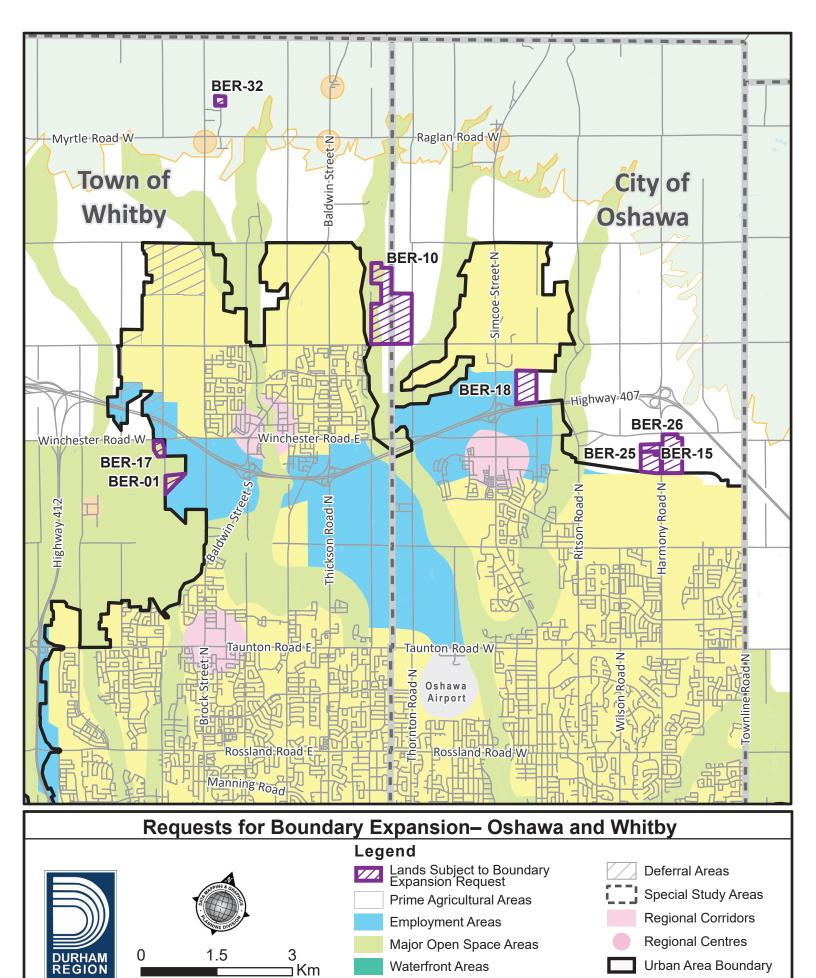
Data Sources and Disclaimer

Regional Official Plan, Schedule 'A' composite, 2017 consolidation. This map has been produced from a variety of sources. The Region of Durham does not make any representations concerning the accuracy, likely results, or reliability of the use of the materials. The Region hereby disclaims all representations and warranties. Digital cartography by The Regional Municipality of Durham, Planning and Economic Development Department, 2019. All rights reserved. May not be reproduced without permission.

Waterfront Areas

3

۲M

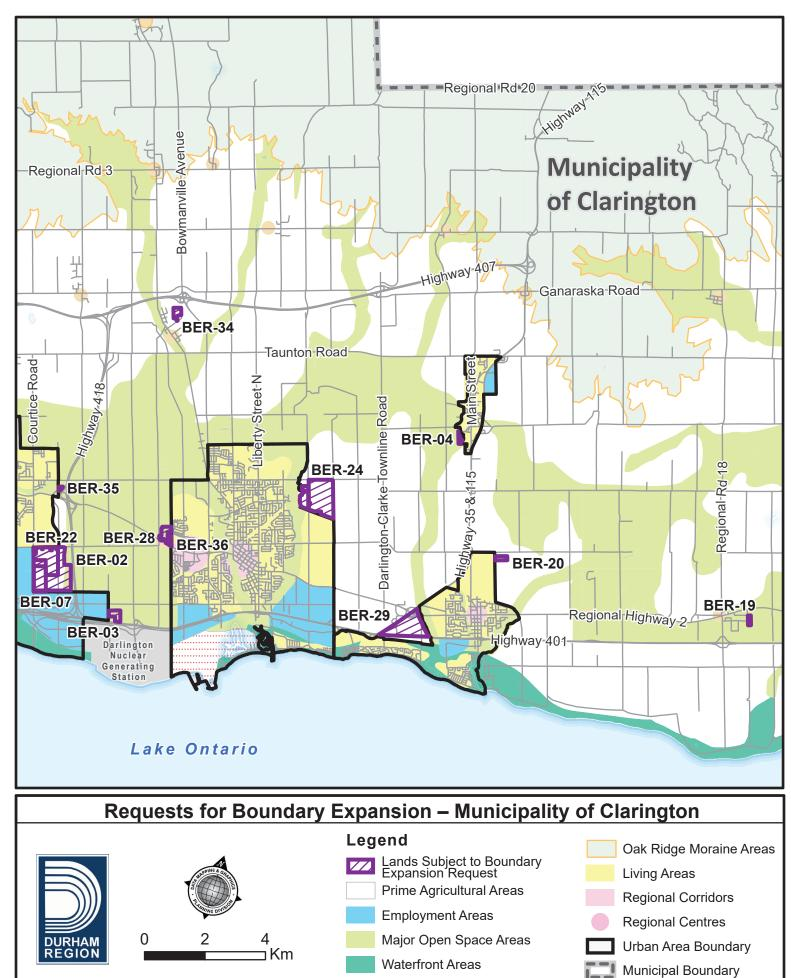


Data Sources and Disclaimer

Regional Official Plan, Schedule 'A' composite, 2017 consolidation. This map has been produced from a variety of sources. The Region of Durham does not make any representations concerning the accuracy, likely results, or reliability of the use of the materials. The Region hereby disclaims all representations and warranties. Digital cartography by The Regional Municipality of Durham, Planning and Economic Development Department, 2019. All rights reserved. May not be reproduced without permission.

Living Areas

Municipal Boundary



Data Sources and Disclaimer

Regional Official Plan, Schedule 'A' composite, 2017 consolidation. This map has been produced from a variety of sources. The Region of Durham does not make any representations concerning the accuracy, likely results, or reliability of the use of the materials. The Region hereby disclaims all representations and warranties. Digital cartography by The Regional Municipality of Durham, Planning and Economic Development Department, 2019. All rights reserved. May not be reproduced without permission.



The Regional Municipality of Durham 605 Rossland Road East, Whitby, Ontario L1N 6A3 905-668-7711 or 1-800-372-1102 www.durham.ca

Attachment #2







Table of Contents

Ex	cecutive Summary	1
1.	Introduction: Setting the Context	5
2.	Approach to the Land Needs Assessment	6
3.	Broad Factor's Influencing Long-Term Growth in Durham	7
	3.1 Durham Region's Current Growth Performance Relative to the Greater Toronto Hamilton A	rea7
	3.2 Growth Outlook for Durham Region within the Context of the Greater Golden Horseshoe	9
	3.3 Structural Changes in the Macro-Economy Anticipated to Impact Economic Growth and the Future of Work in the Greater Golden Horseshoe	 14 16 17 18
	3.4 Planning for the New Economy in Durham Region	20
	3.5 Net Migration as a Key Source of Population Growth Understanding the Key Components of Population Growth Historical Net Migration Trends Across the GTHA, 2010 to 2019 Historical Net Migration Trends in Durham Near-Term Impacts of COVID-19 on Regional Population and Employment Growth	22 23 23
	3.6 Summary of Observations	27
4.	Managing Growth in Durham Region: Opportunities and Challenges	28
	4.1 Long-Term Growth Outlook	28
	4.2 Managing Strong Population Growth	29
	4.3 Linking Housing Choice and Economic Development	30
	4.4 Planning for Existing and Future Generations Planning for Millennials and Generation Z Continuing to Plan for Older Generations Promoting Investment Readiness and Competitiveness	35 36
	4.5 Planning for Employment Areas	38
	4.6 Promoting the Rural Economy	40
	4.7 Aligning Growth with Significant Infrastructure Investment	41
	4.8 Measuring Performance Against Broader Growth Management Objectives	42
5.	Conclusions	43
6.	Next Steps	44

Executive Summary

By 2051, Durham Region is forecast to accommodate a total population of 1,300,000 people and 460,000 jobs. This represents an increase of approximately 634,000 people and 223,200 jobs over the 35-year period since the last census in 2016 and the forecast horizon year of 2051¹.

This Growth Opportunities and Challenges Report provides an overview of the opportunities and anticipated challenges to achieving forecasted growth over the next three decades in Durham Region. It establishes the foundation for undertaking the Land Needs Assessment by providing essential context, discussing impacts from broader demographic and economic trends, local growth and development trends, and other factors that would affect growth. By assessing these topics and themes, observations and recommendations are provided to help guide and direct Durham's long-term forecasted population and employment growth.

Each section of the Report provides observations and recommendations. These recommendations, based on factors that will affect growth, will carry forward into subsequent studies of the Lands Needs Assessment (LNA) and shape the overall outcome of the Durham Growth Management Study (GMS). Below is a summary of the Report's observations and recommendations organized by Report section:

Summary of Durham Region Population and Employment Growth Trends

- **Recommendation:** Through the Employment Strategy and regional economic development initiatives, consider approaches and marketing efforts to further emphasize growing knowledge-based sectors across the broader Greater Golden Horseshoe (GGH) economy in an effort to raise the economic profile of Durham Region. The Toronto-Waterloo Innovation Corridor is an internationally recognized technology innovation supercluster extending from Waterloo Region to the Toronto Region, including Durham. The international presence of this innovation corridor provides a key opportunity for Durham Region to leverage its growing local economy in the technology sector.
- **Recommendation:** Through the Housing Strategy, prioritize growth in Major Transit Station Areas (MTSAs) and other Strategic Growth Areas (SGA) which leverage public transit investments that provide connectivity and access to growing employment markets.

¹ In accordance with Statistics Canada 2016 Census data and A Place to Grow, Growth Plan for the Greater Golden Horseshoe, Schedule 3. Office Consolidation, 2020.

Planning for the New Economy in Durham Region

- **Recommendation:** Through the Region's Employment Strategy, understand the structural changes taking place in the broader economy and implications to planning for employment growth and associated Employment Area land needs to 2051. Further consider approaches that enable more proactive and adaptable responses to economic change and disruption. Capitalize on opportunities associated with technological and economic disruptors (where possible) through growth strategies and related Regional Official Plan (ROP) policies that act as a framework to guide adaption and resiliency to rapid change.
- **Recommendation:** Building on the results of the Region's Employment Strategy, Economic Development initiatives should leverage Durham's distinct economic and competitive strengths with the context of the broader GGH economy (e.g. cost competitive development environment, established manufacturing and energy sectors, as well as other growing knowledge-based sectors).
- **Recommendation:** Support the Region's growing economy by encouraging population and employment growth to areas that promotes a range of housing types and tenures, enhanced mobility, walkable and vibrant mixed-use environments and amenity rich Employment Areas. In particular, through the Intensification Analysis and Employment Strategy, promote growth in Employment Areas and SGAs which include Urban Growth Centres (UGCs) and MTSAs.

Net Migration as a Key Source of Population Growth

• **Recommendation:** Continue to monitor the impacts of COVID-19 on near-term and long-term population and employment growth across the GGH and Durham Region. Durham's reliance on inter-provincial and intra-provincial net migration suggests the Region may be less impacted by a prolonged softening of international immigration relative to some other Greater Toronto Hamilton Area (GTHA) municipalities. Recent 2020 residential building permit activity further supports this hypothesis.

Long-Term Growth Outlook

• **Recommendation:** The Growth Plan, 2019 population and employment forecast for Durham Region is aspirational and will require a significant increase in the regional growth rate if it is to be achieved. It is recommended that the 2051 forecast contained in the Growth Plan, 2019 be the basis for the Durham GMS and LNA. A higher long-term population and employment growth alternative is not recommended.

Managing Strong Population Growth

• **Recommendation:** Be proactive in anticipating and responding to change, by reporting on and regularly monitoring how evolving real estate market trends, consumer behavior and technological disruption is anticipated to influence development patterns, land use planning and infrastructure investment priorities across the Region. It is recommended that the Region incorporate results and outcomes of the GMS in its annual monitoring of growth trends. Particular focus should be given to the influence of evolving real estate market trends and disruptive forces on housing demand by location, tenure and structure type, as well as employment growth and non-residential building space requirements by sector.

Linking Housing Choice and Economic Development

- **Recommendation:** Through the Housing Strategy and Employment Strategy, reflect that the accommodation of skilled labour and the attraction of new businesses are inextricably linked and positively reinforce one another. As an outcome of the GMS, provide recommendations on how to attract and accommodate new skilled working residents to the Region within a broad range of housing options by type, location, tenure and affordability.
- **Recommendation:** Through the Durham GMS and MCR, prioritize growth and further infrastructure investment within SGAs and other priority intensification areas that align with current and planned servicing and transit/transportation networks.
- **Recommendation**: Through the Durham GMS and MCR, consider appropriate policies that prioritize and promote office and mixed-use development within SGAs, including MTSAs and UGCs, as well in other appropriate areas of the Region. This includes ensuring that planning policies and regulations are supportive of intensification initiatives and the economic objectives of the Region. Where gaps exist between planning policy objectives and market demand regarding mixed-use and office development, the Region should also explore utilizing financial tools/incentives to facilitate development where fiscally sustainable.

Planning for Existing and Future Generations

• **Recommendation:** Through the Housing Strategy, reflect the continued need to accommodate and plan for older generations while also attracting younger adults

and new generations by increasing the market choice of housing available within Durham Region by housing structure type.

 Recommendation: Through the Durham GMS and MCR, consider policies, programs and initiatives that support a broad range of new housing options for all ages and income groups. This should include rental apartments, condominiums and entry-level townhome products (e.g. back-to-back townhomes and stackedtownhomes and apartments) for younger adults as well as a range of housing products, including seniors' housing, to accommodate older adults.

Planning for Employment Areas and Mixed-Use Development

- **Recommendation:** Through the Employment Strategy, assess the current composition of Employment Areas, including size, distribution and servicing status, and determine future employment land need.
- **Recommendation:** Through the Durham GMS and MCR, ensure that Durham continues to offer a competitive array of land within Employment Areas, by designating an appropriate quantum of land and including Regional ROP policies to regularly monitor and maintain a sufficient supply of shovel-ready vacant lands across a diverse range of parcel sizes and locations within Employment Areas (equivalent to a minimum five-years of forecast Regional demand).
- **Recommendation:** Through the Employment Strategy, consider the importance of place-making for Employment Areas, including implementing appropriate policies.

Promoting the Rural Economy

- **Recommendation:** Through the Employment Strategy, reflect the maintenance and growth of a strong rural economy in Durham Region.
- **Recommendation:** Through the MCR, continue to emphasize through ROP policies the importance of growth in the rural economy, including the agriculture, resources, and, agri-tourism sectors. Maintain a policy framework identifying which lands are part of the rural system and may be appropriate for agriculture, agri-tourism, and aggregate extraction, as well as other rural uses. These policy directions should also build on strengthening the already present tourism industry in Durham's rural economy, by promoting opportunities for farmers to operate agri-tourism uses on agricultural lands.

Aligning Growth with Significant Infrastructure Investment

- **Recommendation:** Through the GMS and MCR, incorporate an integrated approach to land-use planning, servicing, and financial management within the broader context of Regional growth management. Prioritize growth in areas that make efficient use of existing and planned regional infrastructure.
- **Recommendation:** Growth strategies and related ROP policies should include a degree of flexibility in order to be more adaptative, and resilient to rapid changes in technology and continued structural shifts in the regional economy.

Broader Growth Management Objectives

• **Recommendation:** Durham Region should continue to plan growth in a manner that builds on the guiding principles of the Growth Plan 2019 and recognizes the importance of enhanced livability, mobility and economic opportunity in the region to successfully achieve sustainable growth.

1.0 Introduction: Setting the Context

In 2019, the Region launched *Envision Durham*, the Municipal Comprehensive Review (MCR) of the Regional Official Plan (ROP). The objectives of the MCR are to assess the following:

- How and where the cities and towns in Durham Region may grow;
- How to use and protect Durham's land and resources;
- What housing types and job opportunities are needed for residents; and,
- How people and goods will move across Durham Region and beyond.

The Durham Growth Management Study (GMS) is a key component of *Envision Durham*, providing the technical analysis and studies to determine where and how forecasted population and employment growth will be accommodated in the region by 2051. Phase 1 of the GMS focuses on preparing a Land Needs Assessment (LNA) which will determine the Region's urban area land need in order to accommodate forecasted growth. It builds on the background research and preliminary observations in the *Envision Durham* Discussion Papers, which addressed the following topics: Agriculture and Rural System; Climate Change and Sustainability; Growth Management, including discussion of the Urban System and LNA; Environment and Greenlands System; Transportation System; and Housing Policy Planning.

The purpose of this report is to provide a high-level summary of growth opportunities and challenges for Durham Region. It sets the planning context by providing an assessment of recent growth in Durham and the broader Greater Toronto Hamilton Area (GTHA), provides an evaluation of broader economic and demographic trends that will affect growth in Durham, and includes an assessment of the population and employment forecasts to 2051 provided by the Province in Amendment 1 to the Growth Plan, 2019. Expanding upon the Discussion Papers, further background analysis has been conducted to inform the opportunities and challenges to accommodating growth. This information provides a foundation point to undertake the LNA and related studies.

2.0 Approach to the Land Needs Assessment

The LNA will assess how Durham's Urban Structure will accommodate the various density and intensification targets contained in the Growth Plan, 2019. A key outcome of the LNA is determining how much, if any, additional, urban land is required, by way of settlement boundary expansion, to accommodate the forecasted growth.

Amendment 1 to the Growth Plan implemented the "reference" population and employment forecasts which was proposed by the Province as one of three potential growth scenarios. The Growth Plan, as amended, forecasts that Durham Region will grow to a 2051 population of 1,300,000 and 460,000 jobs.

The LNA, now underway, includes the following key streams of analysis:

Growth Forecasts to 2051, including population, housing, and employment allocations for the Region and by Area Municipality, using the Growth Plan, 2019 Forecast for Durham. **Results in: Region-wide Growth Analysis and inputs into the Housing Strategy**

Intensification Analysis, identifying a recommend intensification target for Durham by evaluating the growth potential in Strategic Growth Areas (SGA) including: Urban Growth Centres, MTSAs, Regional Centres, Regional Corridors and Waterfront Places as well as general intensification thorough-out the built-up area. **Results in: Housing Strategy**

Employment Strategy including an overall sectoral analysis of employment growth, employment land supply including intensification areas, Employment Area Conversion Analysis and identification of employment land need to accommodate job growth to 2051. **Results in: Employment Strategy**

Designated Greenfield Analysis, including assessment of current greenfield densities, greenfield land supply, and the Community Area Land Needs Analysis. **Results in: Community Area Land Needs Analysis**

Land Needs Assessment overview, providing a distillation of all the inputs to determine if and how much additional land is required, through Settlement Area

Boundary Expansion, to accommodate forecast population and job growth to 2051. **Results in: Final Land Needs Assessment Recommendations Report**

With all streams of work running concurrently, the LNA is expected to be completed in, mid-2021. For each stream, the detailed analysis will be reported through Technical Briefing Papers and a Final LNA Recommendation Report.

3.0 Broad Factors Influencing Long-Term Growth in Durham

A broad range of factors related to macro-economics as well as federal and provincial policy (e.g. global economic growth outlook, foreign exchange rates, federal immigration policy, federal trade policy and provincial planning policy) will continue to have a strong influence on the Region's relative performance with respect to population and employment growth. Travel restrictions and economic disruption due to COVID-19 are also anticipated to have a negative impact on near term labour force growth and keep near-term (i.e. 2020 and 2021) immigration levels across Canada, including in Durham, below recent historical averages.

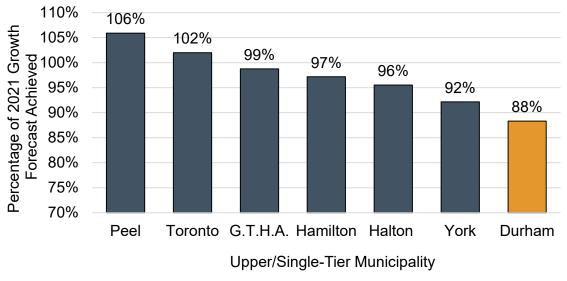
Growth in Durham will also continue to be strongly influenced by the structural changes that are occurring within the macro economy. Similar to broader Provincial trends, Durham Region's economy has transitioned away from goods production and towards service delivery. Ultimately, this will continue to influence Regional planning, economic development, and marketing initiatives which will be increasingly geared towards a knowledge-driven and service-based economy.

Although there is limited ability to influence or control macro-economic trends or policy decisions by senior levels of government, the Region does have the ability to recognize emerging trends and position itself in a positive manner. This requires the Region to continue marketing itself as a hub for innovation, equipped with the human capital that is required to encourage on-going small and medium-sized business development, entrepreneurship, and local investment retention.

3.1 Durham Region's Current Growth Performance Relative to the Greater Toronto Hamilton Area

Since Durham is part of the GTHA, it is helpful to understand how Durham has been growing in relation to its neighbouring regions. Figures 1 and 2 summarize how each of the upper-tier and single-tier municipalities across the GTHA are tracking to their respective 2021 OP population forecasts. Collectively, these municipalities are tracking at 99% of their 2021 respective Official Plan population forecasts. Comparatively, Durham Region is tracking at only 88% of its ROP population forecast, which lags behind every other upper-tier and single-tier in the GTHA.

Figure 1 GTHA Upper/Single-Tier, Population Tracking to Official Plan Forecast, 2021²



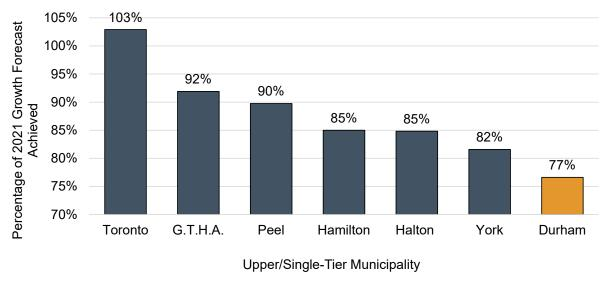
Source: 2021 population from Greater Golden Horseshoe Growth Forecasts to 2051 Technical Report, June 2020, except for Durham Region derived by Watson & Associates Economists Ltd. Population targets for Hamilton and Toronto from the G.G.H. Growth Forecasts to 2041 Technical Report, November 2012. Remaining population targets derived from respective Official Plans.

Recent employment growth levels achieved relative to Official Plan employment forecasts for upper-tier and single-tier GTHA municipalities indicate most municipalities have fallen short with respect to their near-term employment forecasts. Durham Region is tracking well below its 2021 ROP target of 310,000 jobs with an estimated employment base of 237,500 in 2021³, and similarly lags behind all other upper-tier and single-tier municipalities in the GTHA.

² Watson's 2021 population forecast is 715,400 assuming a May reference point. The 2021 number is based largely on building permit activity from 2016 to 2020.

³ 2019 Employment and Industry Report, Durham Region, February 2020.

Figure 2 GTHA Upper/Single-Tier, Employment Tracking to Official Plan Forecast, 2021



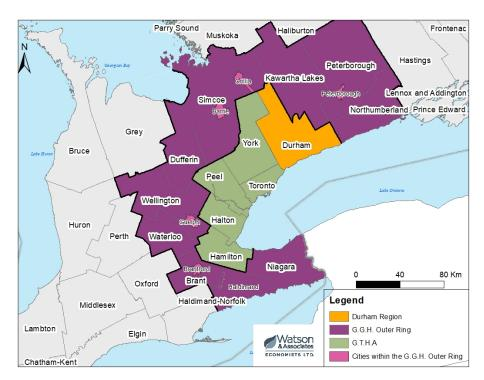
Source: 2021 employment from Greater Golden Horseshoe Growth Forecasts to 2051 Technical Report, June 2020, except for Durham Region derived by Watson & Associates Economists Ltd. Employment targets for Hamilton and Toronto from the G.G.H. Growth Forecasts to 2041 Technical Report, November 2012. Remaining employment targets derived from respective Official Plans.

While recent growth trends have Durham Region showing a slower pace of growth than the remainder of the GTHA, infrastructure investment is expected to enable higher levels of growth in the coming decades. A number of existing and planned infrastructure investments in the region (i.e. Hwy. 407 extension, high-order transit including the extension of GO rail service to Bowmanville, the potential for the Pickering Airport, and continued growth in local post-secondary institutions) are anticipated to drive population and employment growth rates higher in Durham over the next several decades, relative to historical trends. While these infrastructure investments are critical enablers of economic growth and investment, it is important to recognize that they are not the only factors which will influence long-term population and employment growth trends across Durham Region.

3.2 Growth Outlook for Durham Region within the Context of the Greater Golden Horseshoe (GGH)

Future population and employment growth within Durham are strongly correlated with the growth outlook and competitiveness of the GGH regional economy, illustrated in Map 1. Currently, the GGH is the fourth largest and one of the fastest growing larger City/Regions in North America. Employment opportunities are the primary driver of net migration to the GTHA as a whole as well as to Durham. Net migration, particularly international net migration, has been the key contributor to population growth across the GTHA, including Durham Region, over the past two decades.

Map 1 Durham Region within the Context of the Greater Golden Horseshoe (GGH)



The Growth Plan, 2019 long-term outlook for the GGH is positive, characterized by strong population growth fueled by economic expansion that is increasingly concentrated in large urban centres. As summarized in Figure 3, the population of the GGH is forecast to increase from 9.5 million in 2016 to 14.9 million in 2051.⁴ This represents a population increase of 5.3 million people (152,000 annually), or 1.3% annually between 2016 and 2051. With respect to the region's economic potential, the GGH employment base is forecast to increase from 4.6 million in 2016 to 7 million in 2051 (refer to Figure 4). This represents an employment increase of 2.4 million jobs (69,000 annually), or 1.2% annually between 2016 and 2051.

⁴ As previously mentioned, proposed Amendment 1 to the Growth Plan extends the Schedule 3 forecast to 2051.

Figure 3 Historical and Forecast Population Growth for the Greater Golden Horseshoe (GGH), 2001 to 2051

	Population				2001 to 2016		2016 to 2051		
Area	2001	2016	2051	Total Population Growth	Annual Population Growth	Annual Population Growth Rate	Total Population Growth	Annual Population Growth	Annual Population Growth Rate
G.T.H.A.	5,808,000	7,183,000	11,170,000	1,375,000	92,000	1.4%	3,987,000	114,000	1.3%
G.G.H. Outer Ring	2,046,000	2,355,000	3,700,000	309,000	21,000	0.9%	1,345,000	38,000	1.3%
Total G.G.H	7,854,000	9,538,000	14,870,000	1,684,000	112,000	1.3%	5,332,000	152,000	1.3%

Source: 2001 to 2016 derived from Statistics Canada Census. 2016 to 2051 from A Place to Growth: Growth Plan for the Greater Golden Horseshoe (2020). Figure by Watson & Associates Economists Ltd., 2020.

Note: Population includes the net Census undercount.

Figure 4 Historical and Forecast Employment Growth for the Greater Golden Horseshoe (GGH), 2001 to 2051

		Employment			2001 to 2016		2016 to 2051		
Area	2001	2016	2051	Total Employment Growth	Annual Employment Growth	Annual Employment Growth Rate	Total Employment Growth	Annual Employment Growth	Annual Employment Growth Rate
G.T.H.A.	2,938,000	3,564,000	5,360,000	626,000	42,000	1.3%	1,796,000	51,000	1.2%
G.G.H. Outer Ring	890,000	1,034,000	1,650,000	144,000	10,000	1.0%	616,000	18,000	1.3%
Total G.G.H	3,828,000	4,598,000	7,010,000	770,000	51,000	1.2%	2,412,000	69,000	1.2%

Source: 2001 to 2016 derived from Statistics Canada Census. 2016 to 2051 from A Place to Growth: Growth Plan for the Greater Golden Horseshoe (2020). Figure by Watson & Associates Economists Ltd., 2020.

The GGH represents the economic powerhouse of Ontario and is the centre of a large portion of the economic activity in Canada. The GGH is economically diverse with most of the top 20 traded industry clusters throughout North America having a strong presence in this region. Within the GGH, the GTHA industrial and office commercial real estate markets are significant, having the third and sixth largest inventories, respectively, in North America.⁵

With a robust economy and diverse mix of export-based employment sectors, the GGH is highly attractive on an international level to new businesses and investors. The GGH also has a strong appeal given the area's regional infrastructure (i.e. Toronto Pearson International Airport, other regional airports, provincial highways, inter-modal facilities), access to labour force, post-secondary institutions, and proximity to the US border. In turn, this continues to support steady population and housing growth within this region, largely driven by international net migration.

⁵ Source: Derived from Cushman & Wakefield Toronto Industrial Market Beat and US Industrial Market Beat Snapshot, Q3 2017, and Cushman & Wakefield Toronto Office Market Beat and US Office Market Beat Snapshot, Q3 2017 by Watson & Associates Economists Ltd.

The diverse and highly competitive GGH economy has fueled a steady level of employment growth over the past decade in most major sectors of the economy. Employment growth has been particularly strong related to knowledge-based and creative-class service sectors, including professional, scientific, and technical services, financial services, information and cultural industries, education services, health care and social services, as well as real estate. Within the service sector, economic growth has been notably robust for small to medium-scale knowledge-based businesses that are focused on innovation, entrepreneurship, and technology.

The strength of the broader regional GGH economy presents a tremendous opportunity for the Durham Region economy and its residents within commuting distance to this growing regional employment market. As displayed in Figure 5, 51% of Durham Region residents work within Durham Region, while 49% of Durham Region residents commute to employment markets outside the Region for work.

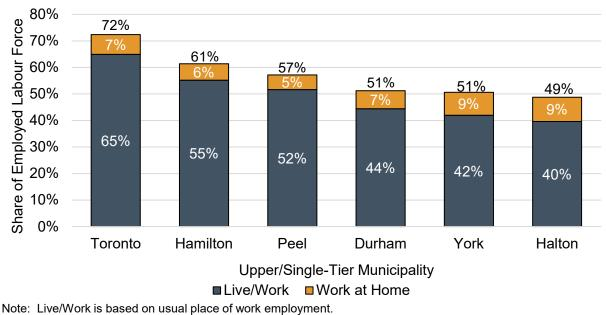
Strength of the GGH growing employment market presents a tremendous opportunity for Durham's economic growth.

Comparatively, Durham Region has a relatively low live/work⁶ ratio relative to the other upper-tier and single-tier municipalities in the GTHA, behind the City of Toronto, the City of Hamilton and Peel Region. The live/work employment ratio is a key metric that the Durham Region Official Plan aims to increase over time by providing greater opportunities for its residents to work throughout the Region across a growing and diversifying local economy. Opportunities to both leverage Durham growth within the GGH employment market while at the same time increasing employment opportunities within the Region will be key to enabling growth within Durham Region.

Durham Region has a relatively low live/work ratio compared to other upper-tier and single-tier municipalities within the GTHA.

⁶ Within this context, live/work refers to living and working within the same upper-tier or single-tier municipality.

Figure 5 Percentage of Labour Force that Live and Work in the Same Upper-Tier/Single-Tier Municipality (Including Work at Home)



Source: Derived from Statistics Canada 2016 Census data, by Watson & Associates Economists Ltd., 2020.

The City of Toronto represents the largest employment market outside Durham, to which Durham Region residents commute. As of 2016, approximately 68% of all outcommuters from Durham Region are employed within the City of Toronto, while a large part of the remainder commute to York Region and Peel Region. According to the Growth Plan, 2019, the primary commuter-shed for Durham Region (which is comprised of the City of Toronto, York Region and Peel Region) is expected to grow by close to 1 million jobs between 2016 to 2051. Regional employment opportunities within commuting distance represent a large part of what makes Durham Region a desirable location to live and drives a significant portion of the Durham housing market.

Durham Region's recent focus on advancing existing and planned MTSAs and the expansion of GO Rail service to Bowmanville capitalizes on growing employment markets within commuter distance by leveraging investments in public transit and expanding access to employment opportunities.

Recommendation: Through the Employment Strategy and regional economic development initiatives, consider approaches and marketing efforts to further emphasize growing knowledge-based sectors across the broader Greater Golden Horseshoe (GGH) economy in effort to raise the economic profile of Durham Region. The Toronto-Waterloo Innovation Corridor is an internationally recognized technology innovation supercluster extending from Waterloo Region to the Toronto Region, including Durham. The international presence of this innovation corridor provides a key

opportunity for Durham Region to leverage its growing local economy in the technology sector.

Recommendation: Through the Housing Strategy, prioritize growth in Major Transit Station Areas (MTSAs) and other Strategic Growth Areas (SGA) which leverage public transit investments that provide connectivity and access to growing employment markets.

3.3 Structural Changes in the Macro-Economy Anticipated to Impact Economic Growth and the Future of Work in the Greater Golden Horseshoe

Notwithstanding the long-term economic growth opportunities, recent employment growth in Employment Areas across the GGH (including Durham Region) has not been as robust as forecasted in most upper-tier/single tier OPs. This is largely due to structural changes in the macro-economy in recent decades. These structural changes have been largely driven by increased outsourcing of domestically manufactured goods to emerging global markets combined with increased automation of manufacturing processes.

Between 2003 and 2010, these challenges were further exacerbated in the manufacturing sector across the GGH and more broadly across Ontario and Canada due to a high Canadian dollar relative to the US dollar. Since 2010, the manufacturing sector across Ontario including the GGH has shown signs of a steady recovery in terms of economic output, measured through gross domestic product (GDP); however, this recovery was slow to materialize. Since 2010, Manufacturing job losses have generally stabilized across Ontario (refer to Figure 6). In Durham Region, this stabilization trend in the manufacturing sector has been supported by the reopening of the General Motors (GM) truck plant in Durham announced in 2020. While the manufacturing sector remains vitally important to the provincial and regional economy with respect to jobs and economic output, this sector is not anticipated to be a principal driver of long-term job growth across the GGH, including Durham Region (refer to Figure 6).

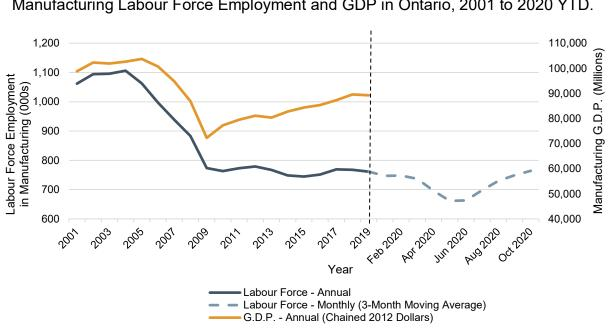


Figure 6 Manufacturing Labour Force Employment and GDP in Ontario, 2001 to 2020 YTD.

Compounding this trend of slower manufacturing employment across the GGH is the increasing share of land-extensive uses that have been accommodated in Employment Areas at low employment densities, driven by strong regional demand in the transportation and warehousing sector. This trend has been particularly relevant for west/north GTHA municipalities, which offer an ample supply of designated greenfield lands with access to regional transportation infrastructure (e.g. 400-series highways, the Toronto Pearson International Airport, inter-modal facilities), and is also occurring in Durham.

Continued structural changes in the global economy and technological disruption will continue to influence the future nature of work and require municipalities to be responsive and adaptive to changing industry needs. Key highlights related to the evolving structural changes and impacts to the Durham Region economy are provided below, including the recent impacts of COVID-19 on consumer behavior, influence of e-commerce, technology and disruptors and the changing nature of work, as well as the near to medium-term outlook for non-residential space needs.

The Technical Briefs supporting the Durham GMS will further address the impacts of COVID-19 on both population, housing and employment growth in more detail.

Source: Annual labour force data from Statistics Canada Labour Force Survey, Table 282-0125, and monthly data from Table 14-10-0091-01. Annual G.D.P. data from Statistics Canada Table 36-10-0402-01, by Watson & Associates Economists Ltd., 2020.

Influence of E-Commerce on Retail and Goods Movement Sector

• Changes in Consumer Behaviour through E-Commerce

- Retail e-commerce sales have risen steadily across Canada, with the proportion of online sales rising from 2.4% in 2016 to a high of 11.4% percent in April 2020.⁷ Further, the digital impact of retail sales is even greater with mobile purchasing platforms (e.g. UberEats, Skip the Dishes) that support retail sales of local retailers.
- The rise of e-commerce has reduced the demand for retail square footage, in particular retail space for the sale of goods-based retailers.⁸ This trend will continue as consumer behaviours which have shifted over the course of the pandemic become entrenched.
- While e-commerce has been capturing market share from goods-based retailers, growth in specific service-based retailers continues as they provide social experiences and other services that cannot be purchased remotely.

• E-Commerce is a Driving Force Behind the Region's Growing Goods Movement Sector

- Increased outsourcing of manufacturing production to emerging global markets continues to drive the need for new consolidated, land-extensive warehousing facilities to store and manage the distribution of goods produced locally as well as goods imported from abroad.
- This continues to drive demand for increasingly larger, more land-extensive warehousing facilities, generally in greenfield Employment Areas. Across North America, the Goods Movement industry is continuously evolving at a rapid pace. As previously mentioned, e-commerce and technological improvements represent the biggest drivers of change in the Goods Movement industry, driven by the rapid growth of mobile technology.
- Just-in-time manufacturing will continue to be the industry norm, placing increasing emphasis on more frequent and smaller deliveries by truck transport, typically during the last mile.⁹ As the e-commerce market continues to expand,

⁷ Adapted from Retail Insider article, *Retail E-Commerce Explodes in Canada Amid COVID-19 Pandemic*, prepared by Mario Toneguzzi, July 29, 2020

⁸ Goods-based retailer refers to retail facilities that sell goods to be used or consumed at home, including food-oriented retail (supermarkets and convenience stores), beer, wine and liquor stores, pharmacies and personal care stores, home improvement stores and stores selling general merchandise, apparel and furniture.

⁹ The last mile is commonly referred to in the logistics sector as the last leg of the transportation process from the distribution centre or fulfillment hub to the final destination (i.e. the retailer or consumer).

this component of the supply chain is becoming increasingly important to businesses as it has a direct influence on the customer experience. In addition to the need to provide timely, accurate service delivery, it is also critical for industry to ensure cost efficiency given that 30% to over 50% of total parcel delivery cost is associated with this leg of the supply chain.^{10,11}

Technological Disruption – Economic Disruptor or Generator of Future Labour Force Demand?

• The Use of Technology in Commercial Services

 Digital and mobile technologies are making it easier to access goods and services on-demand which has led to alternative platforms to purchase products and services. Among these platforms are those that support the sharing economy which provide opportunities for individuals to earn an income by leveraging under-utilized assets. These platforms are providing customers with an alternative to traditional buying/selling platforms, including those in hospitality (e.g. hotels and taxis) and in office leasing (office sharing). It is anticipated that further advancements in the sharing economy may have an increasingly negative impact on the need for non-residential building space and continued growth in precarious employment. Other alternative purchasing platforms are providing income-earning opportunities for individuals to perform services that are typically not outsourced by households (e.g. assembling furniture, small household repairs, picking up food at fast-food restaurants, meal preparation, grocery pickup and delivery).

• Automation and Rise of Artificial Intelligence

- According to the Brookfield Institute for Innovation + Entrepreneurship, over the next 10 to 20 years, 42% of the Canadian labour force is at high risk of being affected by automation, either through significant task restructuring or elimination. Jobs that are anticipated to be most highly impacted by automation are primarily within occupations that are administrative, routine, or oriented towards sales and service.
- The net impacts to global GDP resulting from artificial intelligence (AI) are anticipated to contribute up to \$15.7 trillion to the global economy by 2030, more than the current output of China and India combined. ¹²

¹⁰ Breaking Down the "Last-Mile Delivery": Challenges and Solutions. October 12, 2016.

¹¹ Parcel Delivery. The Future of the Last Mile. McKinsey & Company. September 2016.

¹² Sizing the Prize. What's the real value of AI for your business and how can you capitalize? PWC. 2017.

 Over the next decade, AI will generate massive disruption as both established businesses and new entrants drive innovation and develop new business models. While the long-term net economic impacts of automation and/or AI appear to be positive, global competition from both established and emerging markets looking to capitalize on potential opportunities related to this technology will be increasingly fierce.¹³

What Factors are Influencing the Future of Work in Durham Region?

- Opportunities Related to Remote Work and Learning are Anticipated to Continue Across Durham Region
- Over the 2001 to 2016 period, the percentage of the Durham Region's labour force defined as having a usual place of work declined, offset by a gradual increase in the share of work at home employment and a steady increase in the share of off-site employment or employees with no fixed place of work (NFPOW).¹⁴
- Within the Durham Region, the rising share of labour related to NFPOW has been primarily driven by steady growth in the transportation and construction sectors which are typically characterized as having a higher percentage of offsite employees.
- Looking forward, continued advances in technology and telecommunications (e.g. 5G technology) is anticipated to further enable remote work patterns and ultimately increase the relative share of off-site employees over the long term. As outlined in Connecting our Communities, a Broadband Strategy for Durham Region, the Region and Area Municipalities can play a role in influencing and promoting the expansion and implementation of necessary technologies and infrastructure to enable and capitalize on these trends.
- Over the coming decades, work from home and NFPOW employment in Durham is expected to steadily increase as a result of these trends. Demographics and socio-economics also play a role in the future demand for off-site and work at home employment within an increasingly knowledge- and technology-driven economy.
- Working with public and private sector partners, Durham Region has considerable control to provide sufficient housing supply opportunities across a broad range of residents by age and income. Continued efforts to increase

¹³ Ibid.

¹⁴ Statistics Canada defines NFPOW employees as "persons who do not go to the same workplace location at the beginning of each shift." Such persons include landscape contractors, travelling salespersons, independent truck drivers, etc.

market choice of ownership and rental housing can act to improve the Region's competitive position by providing increased live/work opportunities.

• The Rise of the Gig Economy

- It is anticipated that many working residents in Durham Region, particularly younger adults as well as older adults (i.e. Baby Boomers) approaching retirement or semi-retirement will utilize technology to supplement their income in more flexible ways in contrast to traditional work patterns.
- Technological innovation and improved broadband regional telecommunications have been, and will continue to be, key drivers of economic expansion in knowledge-based sectors as well as the steady rise of the gig economy.¹⁵

• How COVID-19 is Accelerating Economic Disruption?

- In addition to its broader impacts on the economy, COVID-19 has accelerated changes in work and commerce as a result of technological disruptions that were already in play prior to the pandemic.
- Enterprises will increasingly need to rethink the way they conduct business and offer services and products with an increased emphasis on remote work enabled by technologies such as virtual private networks (VPNs), virtual meetings, cloud technology and other remote work collaboration tools, and may be at risk of closure if they do not adapt these measures. These trends are anticipated to have a direct influence on commercial and industrial real estate needs over both the near and longer terms.
- As the percentage of employees working from home and off-site continues to steadily rise, it may reduce the relative need for future non-residential space needs. The trend towards increased remote work and learning, combined with the impacts of e-commerce are anticipated to place downward pressure over the long-term on retail, institutional and office space needs. These trends will be further explored through Region's MCR as part of the Employment Strategy.

¹⁵ The gig economy is characterized by flexible, temporary, or freelance jobs, often involving connecting with clients or customers through an online platform.

3.4 Planning for the New Economy in Durham Region

Durham Region will need to continue to make efforts to distinguish itself as a hub for innovation and technology while encouraging ongoing entrepreneurship, small business development and investment retention.

Based on many of the trends and disruptors discussed in the previous section, there is a general recognition that a "new economy" which is more driven and dependent on technology and innovation has emerged. Looking forward, there will be increased competition for business development and investment in the "new economy". Durham Region is located in proximity to several highly populated and growing upper-tier and single-tier municipalities with which it competes directly for business attraction and investment. Each of these municipalities generally offer unique regional attributes that appeal to prospective international and local firms as well as new residents.

To remain competitive, Durham Region will need to continue to distinguish itself as a hub for innovation and technology while encouraging ongoing entrepreneurship, small business development, and investment retention.

With three highly respected post-secondary institutions, including Ontario Tech University, Durham College, and Trent University, as well as an array of business support organizations, Durham Region is well-positioned and located within an internationally recognized technology innovation supercluster, known as the Toronto-Waterloo Innovation Corridor. The Toronto-Waterloo Innovation Corridor has strong economic and employment growth potential based on its established presence as the largest technology cluster in Canada, critical mass of post-secondary institutions and incubators, access to skilled labour, and a high quality of life. The Toronto-Waterloo Innovation Corridor is the second largest and second fastest growing market in North America related to technology talent, including over 200,000 tech workers and 15,000+ tech companies. The Toronto-Waterloo Innovation Corridor provides a key opportunity for Durham Region to leverage its growing local economy in the technology sector.

Further, Durham has particular strengths in the aerospace automation, automotive, and plastics, rubber and chemicals sectors. Durham Region's greatest competitive advantages in the advanced manufacturing sector are related to the energy and environmental sectors, as these sectors are forecast to be growth drivers in the future. Durham Region is also home to Ontario's most well-developed energy cluster. Collectively, this cluster comprises a number of diverse industries centred around manufacturing, engineering, research and technology as well as utilities and power generation. It is noted that Ontario Power Generation (OPG) is currently planning a new corporate campus location within the Clarington Energy Park.¹⁶ This project, which is expected to be completed by 2024, will bring over 2,000 direct jobs to Clarington.¹⁷

Considerable long-term opportunities exist for Durham Region related to utilities and power generation as well as renewable energy. Currently anchored by two nuclear power stations, the Region is home to a rich array of energy players which produce and distribute power, develop new and renewable energy technologies, alternative fuels, manufacturing components and systems, and provide service support to industry.

Durham Region has a unique collection of existing industries, infrastructure, skilled labour, technology research and development, education and training facilities which will allow the Region to lead the Province in future growth within sectors related to energy, manufacturing and technology.

Durham Region has a unique collection of existing industries, infrastructure, skilled labour, technology research and development, education and training facilities which will allow the Region to lead the Province in future growth within sectors related to energy, manufacturing and technology. Added to this, the Region is well equipped to accommodate new development and investment opportunities throughout its established and developing industrial/business parks. Durham Region's researchintensive institutions play a pivotal role in ensuring research and manufacturing-based companies in Durham Region are at the forefront of technological innovation.

Building on its strong institutional, private-sector and community foundations, Durham Region has been active in increasing its readiness towards an ever-evolving knowledge-based economy through on-going leadership and investment. These efforts will continue to be important in driving youth in-migration (both permanent and nonpermanent residents), talent attraction and retention, global investment and regional employment opportunities ultimately geared towards an increasingly skilled labour market.

¹⁶ The Clarington Energy Park is located immediately south of Highway 401 and north of the CN rail corridor, between Courtice Road and Solina Road.

¹⁷ OPG Moving Headquarters to Clarington, Ontario. Ontario Power Generation. June 10, 2019.

The northern municipalities of Durham Region and related economic structure are distinct from the southern lakeshore municipalities. Northern Durham is primarily rural in nature, with urban settlement areas that are nestled within a primarily agricultural and natural environment. Key economic sectors in the northern communities have traditionally been agricultural, resource related, and tourism. However, the northern municipalities also include high concentrations of the "creative class" economy. The presence of artists, actors, performers, writers and designers contributes a strong sense of cultural development and creates a "quality of place" that attracts new residents to the communities within northern Durham.¹⁸ The economic base of northern Durham is also highly oriented towards small businesses and home-based occupations. These existing strengths emphasize the need for Durham's GMS to focus efforts on expanding the economic sector strengths in northern Durham in particular in areas geared towards agri-business, tourism, arts and culture, as well as small businesses and entrepreneurism.

Recommendation: Through the Region's Employment Strategy, understand the structural changes taking place in the broader economy and implications to planning for employment growth and associated Employment Area land needs to 2051. Further consider approaches that enable more proactive and adaptable responses to economic change and disruption. Capitalize on opportunities associated with technological and economic disruptors (where possible) through growth strategies and related ROP policies that act as a framework to guide adaption and resiliency to rapid change.

Recommendation: Building on the results of the Region's Employment Strategy, leverage Durham's distinct economic and competitive strengths with the context of the broader GGH economy (e.g. cost competitive development environment, established manufacturing and energy sectors and growing knowledge-based sectors).

Recommendation: Support the Region's growing economy by encouraging population and employment growth to areas that promotes a range of housing types and tenures, enhanced mobility, walkable and vibrant mixed-use environments and amenity rich Employment Areas. In particular, through the Intensification Analysis and Employment Strategy, promote growth in Employment Areas and SGAs which include Urban Growth Centres (UGCs) and MTSAs.

3.5 Net Migration as a Key Source of Population Growth

Understanding the Key Components of Population Growth

There are two primary components of population growth: natural increase (i.e. births less deaths) and net migration. As previously mentioned, population growth across the GTHA over the past two decades has been primarily driven by net migration as opposed to natural increase. This trend is consistent with other regions of the Province and Canada as a whole. Over the next several decades, population growth

¹⁸ Northern Durham by the Numbers. Analysis and Commentary. A Competitive Analysis of North Durham for the Rural Economic Development Strategic Plan 2012.

across the GTHA, including Durham Region, is anticipated to be driven almost solely from net migration with a decreasing share of growth by natural increase.

Historical Net Migration Trends Across the GTHA, 2010 to 2019

Over the past decade, international net-migration has represented a larger percentage of total net migration across the GTHA, including to Durham Region. This is due to the gradual decline in absolute net-migration levels from other Canadian provinces (inter-provincial net migration) and from other regions within Ontario (intraprovincial net migration). Between 2010 and 2015 all forms of net-migration levels across the GTHA steadily declined in absolute terms; followed by a sharp rebound between 2015 and 2019.

Two key factors which are believed to have strongly contributed to the Region's local rebound in net migration are the supply of ownership housing opportunities offered at competitive prices, as well as the Region's growing local economy.

Historical Net Migration Trends in Durham

The recent rebound in net migration to Durham Region has been driven by recent federal immigration policies combined with the macro-economic recovery experienced across Durham Region following the 2008/2009 financial crisis. However, local factors including housing affordability and a growing local economy have contributed to Durham's recent net-migration rebound.

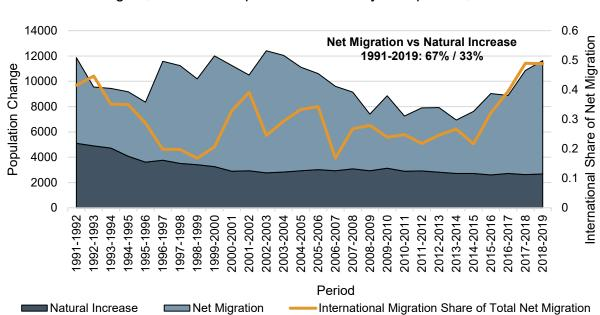


Figure 7 Durham Region, Historical Population Growth by Component, 1991 to 2019

Source: Derived from Statistics Canada Annual Demographics Statistics/Estimates Components of Population Growth by Watson & Associates Economists Ltd., 2020.

Near-Term Impacts of COVID-19 on Regional Population and Employment Growth

To date, the downward impacts of COVID-19 on global economic output have been severe. Economic sectors such as travel and tourism, accommodation and food, manufacturing, energy, and financial have been hit particularly hard. Canada's GDP declined by approximately 39% in the second quarter of 2020 (April to June), even when economic activities improved in May and June as containment measures gradually loosened beginning in May 2020.¹⁹ Restrictions have increased again into Q1 2021 resulting is prolonged economic impacts on downtown and tourism industries.

The required modifications to social behavior (i.e. physical distancing) and increased work from home requirements resulting from government-induced containment measures have resulted in significant economic disruption. This has had a profound impact on consumer demand and consumption patterns.

Furthermore, escalating tensions and challenges related to international trade have also begun to raise questions regarding the potential vulnerabilities of globalization and the structure of current global supply chains.

Currently, the level of sustained economic impact related to this "exogenous shock" to the world and the Canadian economy is largely unknown. Notwithstanding

¹⁹ Reuters Business News, August 28, 2020.

this uncertainty, it is generally clear that the longer COVID-19 persists on an international scale, the greater the severity of the current global recession.

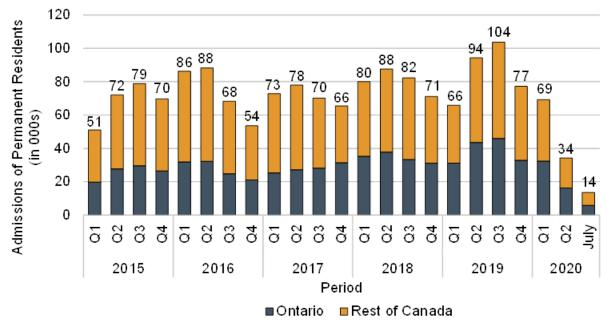
Despite the longer-term consequences of COVID-19 to some industries, firms, and individuals, the long-term economic outlook for the GGH remains positive and the region will continue to be attractive to newcomers. While the housing market across the GTHA got off to a slow start in early 2020 due to COVID-19, pent-up demand and historically low mortgage rates have accelerated housing demand across the Toronto region during the summer months of 2020. According to the Toronto Real Estate Board (TREB), the year-over-year average price growth across the GTA has increased by approximately 17%, while housing sales are also up by close to 30%, compared to July 2019.

Notwithstanding the recent positive real estate trends identified for the GGH as a whole, including Durham Region, there are a number of reasons to remain cautious with respect to the broader demand for housing across the GGH over the near-term (i.e. next one to three years) primarily due to reduced levels of immigration. This is because even after the COVID-19 crisis begins to lift, many economists warn that sustained higher unemployment rates during the recovery period may reduce the incentive for immigrants coming into Canada.²⁰

Figure 8 summarizes admissions of permanent residents to Canada and Ontario by quarter since 2015. Looking forward over the remainder of 2020 and part of 2021, immigration levels to Canada and Ontario are anticipated to remain low as a result of travel restrictions due to COVID-19. This suggests that near-term immigration levels in Durham Region (i.e. 2020 and 2021) will also remain below recent historical averages.

²⁰ Stalling immigration may add to Canada's COVID-19 economic woes. Fergal Smith, Steve Scherer. Reuters. May 27, 2020.

Figure 8 Quarterly Admission of Permanent Residents in Ontario Versus the Rest of Canada, 2015 to 2020



Source: IRCC, July 31, 2020

COVID-19 has the potential to reduce population growth levels and soften the housing market in areas of Ontario where population growth is most heavily dependent on immigration. For Durham Region, 2020 year-to-date residential building permit activity has been slightly stronger relative to recent annual averages, particularly in eastern and northern Durham Region.

This near-term scenario has the potential to reduce population growth levels and soften the housing market in areas of Ontario where population growth is most heavily dependent on immigration. For the GGH, the City of Toronto, Peel Region and York Region would potentially be the most heavily impacted by such a trend. The remaining "905" Area of the GTHA, including Durham Region, which is more influenced by interprovincial and intra-provincial net migration as a source of housing demand may potentially be less impacted. Within Durham Region, year-to-date residential building permit activity has been notably stronger in eastern and northern Durham Region. **Recommendation:** Continue to monitor the impacts of COVID-19 on near-term and long-term population and employment growth across the GGH and Durham Region. Durham's reliance on inter-provincial and intra-provincial net migration suggests the Region may be less impacted by a prolonged softening of international immigration relative to other GTHA municipalities.

3.6 Summary of Observations

A broad range of factors related to macro-economics as well as federal and provincial policy (e.g. global economic growth outlook, foreign exchange rates, federal immigration policy, federal trade policy and provincial planning policy) will continue to have a strong influence on the Region's relative performance with respect to recent population and employment growth. Travel restrictions and economic disruption due to COVID-19 are also anticipated to negatively impact near term labour force growth and keep near-term (i.e. 2020 and 2021) immigration levels across Canada, including Durham Region, below recent historical averages. It is important to recognize that the Region of Durham has limited control in its ability to influence these above-mentioned macro-economic and policy factors, but does have the ability to recognize emerging trends.

Durham Region also faces opportunities and challenges resulting from the structural changes that are occurring within the macro economy. Similar to the Province as a whole, Durham Region's economy has transitioned away from goods production and towards service delivery. Ultimately, this will continue to influence regional planning, economic development, and marketing initiatives which will be increasingly geared to the knowledge-driven economy.

When considering the Region's long-term economic outlook and regional competitive position, Durham Region does have considerable control and ability to position itself in a positive manner. This requires the Region to continue marketing itself as a hub for innovation, equipped with the human capital (population growth) that is required to encourage on-going small to medium-sized business development, entrepreneurship, and local investment retention. Planning for Durham's offering in housing choice, transit investment, quality of life and diversity in scale and character of communities (large cities, towns and waterfront and Greenbelt environments) are also important in increased competitiveness.

4.0 Managing Growth in Durham Region: Opportunities and Challenges

4.1 Long-Term Growth Outlook

Notwithstanding the tremendous economic growth potential that exists within Durham, the Growth Plan, 2019 population and employment forecast for Durham Region is aspirational.

As set out in Schedule 3 of the 2019 Growth Plan, Durham Region's population and employment base is forecast to reach 1,300,000 and 460,000 respectively, by 2051. This represents an increase of approximately 634,000 persons and 223,200 employees, or an annual population and employment growth rate of both 1.9%, over the next 35 years.

As previously discussed, a broad range of factors are anticipated to drive higher population rates over the next several decades in Durham. Notwithstanding the tremendous economic growth potential that exists within Durham, the Growth Plan, 2019 population and employment forecast for Durham Region is aspirational. Forecast annual population and employment growth is anticipated to be approximately double historical growth rates. Comparatively, by 2046 the Growth Plan population growth forecast for Durham Region is approximately 280,000 persons higher than the most recent population forecast (Summer 2020) prepared by the Ontario Ministry of Finance (MOF).

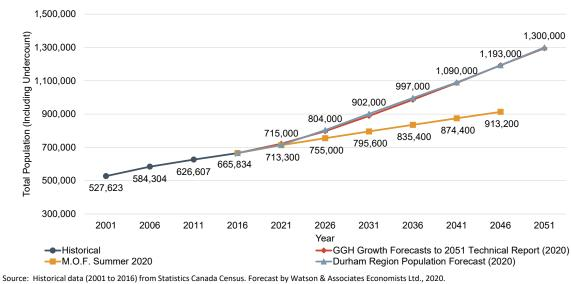


Figure 9 Durham Region Population Forecast Comparison (Growth Plan vs. Ontario Ministry of Finance)

Source: Historical data (2001 to 2016) from Statistics Canada Census. Forecast by Watson & Associates Economists Ltd., 20 Note: Population includes the net Census undercout. Numbers have been rounded.

Recommendation: The Growth Plan, 2019 population and employment forecast for Durham Region is aspirational and will require a significant increase in the regional growth rate if it is to be achieved. It is recommended that the 2051 forecast contained in the Growth Plan, 2019 be the basis for the Durham GMS and LNA. A higher long-term population and employment growth alternative is not recommended.

4.2 Managing Strong Population Growth

Looking forward, the continued rapid urbanization of existing and planned greenfield areas across Durham, combined with targeted intensification within the Region's built-up urban areas, including focused growth within SGAs, is anticipated to present a number of growth management opportunities and challenges for the Region and its area municipalities. As previously mentioned, the increasing pace of technological change and advancement related to e-commerce, transportation technology (i.e. high-order transit, autonomous vehicles/trucking) and robotics/artificial intelligence will continue to influence urban development patterns, infrastructure planning and economic growth trends in established and emerging economic sectors. A key objective for Durham Region will be to plan to accommodate growth and change in a manner that advances the Region's livability in a sustainable manner.

Recommendation: Be proactive in anticipating and responding to change, by reporting on and regularly monitoring how evolving real estate market trends, consumer behavior and technological disruption is anticipated to influence development patterns, land use planning and infrastructure investment priorities across the Region. It is recommended

that the Region incorporate results and outcomes of the GMS in its regular monitoring of growth trends. Particular focus should be given to the influence of evolving real estate market trends and disruptive forces on housing demand by location, tenure and structure type, as well as employment growth and non-residential building space requirements by sector.

4.3 Linking Housing Choice and Economic Development

In accordance with the 2016 Census, Durham Region had a total of 227,900 occupied residential dwelling units. Historically, low-density housing has comprised the majority of total dwellings units in the Region. In 2016, 72% of housing was low-density dwellings (single and semi-detached) compared to 14% for medium- (townhouses, rowhouses) and 13% for high-density (condominium and rental apartments) units. The share of low-density dwellings in the Region has been declining over the past 15 years with an increasing percentage of new dwellings comprised of medium- and high-density housing forms.

Durham Region has a strong tradition of home ownership with approximately 81% (approximately 185,000 units) of housing units defined as owner occupied.²¹ Durham Region's owner-occupied households are largely comprised of freehold ground-oriented housing units, including detached dwellings and townhouses.

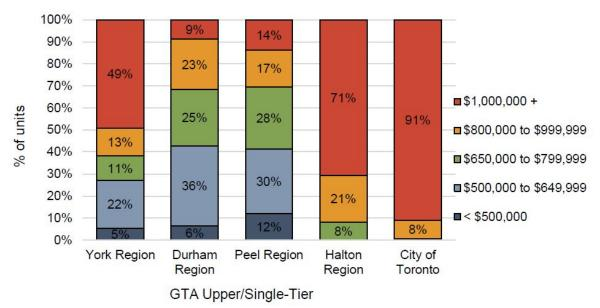
Within the context of the broader regional market area, average housing prices for new detached units in Durham Region (average of \$920,000 in 2019) are among the lowest when compared with the other GTHA municipalities. As further described in Figure 10 below, new housing prices are substantially higher in other GTA municipalities, averaging in the City of Toronto \$1.9 million, York Region \$1.7 million, Halton Region \$1.6 million, and Peel Region \$1.3 million.

Durham Region offers greater market choice of new detached homes at various price points compared to other upper-tier/single-tier municipalities examined within the broader regional market area.

Durham Region offers greater market choice of new detached homes at various price points compared to most other upper-tier/single-tier municipalities examined within the broader regional market area. However, the surrounding municipalities in the GGH Outer Ring also generate competition for Durham with respect to low-density housing demand, which are not included in Figure 10.

²¹ 2016 Statistics Canada Census.

Figure 10 Absorbed Single Detached Units by Price Range, GTA Upper/Single-Tier Municipalities, 2018



Compiled from CMHC Housing NOW Tables by Watson & Associates Economists Ltd., 2020

Over the past two decades, Durham Region has also experienced strong growth related to both medium-density (townhomes, apartments in duplexes) and high-density (apartments) development. Between 2016 and 2021, it is anticipated that approximately 6,200 medium-density and 6,500 high-density housing units will be added to Durham's housing base, representing approximately 60% of total estimated housing growth over this period. During the previous five-year period (2011 to 2016) medium and high-density housing development represented just 40% of total housing growth.

Since 2011, a notable share of residential development activity has been accommodated within the built-up area (BUA) reinforcing that there is a growing market for higher density residential intensification. Since 2011, the Region's share of residential development activity within the BUA has remained steady, from 49% in 2011 to 2013 to 50% in 2017 to 2019. The Durham Region ROP, reflecting the 2006 Growth Plan, currently targets 40% of housing growth within the BUA (i.e. intensification) from 2006 to 2031. This equals a total of approximately 65,000 units to be accommodated within the BUA over this period.

The Region appears to be on track to exceed the overall intensification target of 40% for all housing development accommodated over the 2006 to 2031 period, having achieved 46% intensification over the 2011 to 2019 period. It is important to note, however, that over the 2011 to 2019 period, Durham Region accommodated a notable amount of ground-oriented housing within the BUA through the buildout of plans of subdivision that were captured in the BUA as of 2006. As opportunities to accommodate ground-oriented housing within the BUA continue to diminish, there will

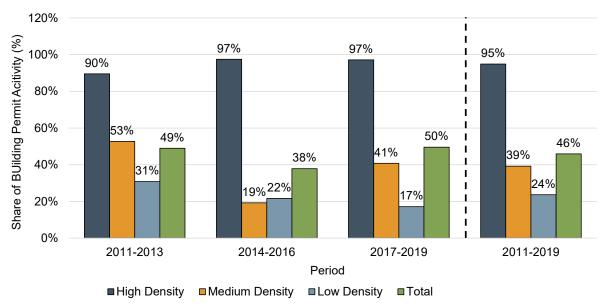
be an increasing reliance on redevelopment and infill for high-density development, as well as gentle intensification in stable residential neighbourhoods, in order to achieve the forecasted rate of residential intensification.

From a land supply perspective, significant residential intensification opportunities exist within Durham Region's SGAs including Urban Growth Centres, Regional Centres, MTSAs and Regional Corridors. These areas offer opportunities to accommodate a range of medium and high-density housing that is aligned with transit infrastructure and amenity rich environments. However, not all Strategic Growth Areas have the same potential for accommodating growth. The intensification analysis will provide recommendations on which SGAs can best accommodate growth and complete communities, aligned with infrastructure and servicing.

Durham Region is served by a well-established GO rail commuter system with 4 existing and 4 future stations around which MTSAs will be centred. Provincial policy directs that development and/or redevelopment in MTSAs locations along Priority Transit Corridors is required to meet a minimum density target of 150 jobs and persons per ha. It is recognized that Durham Region's Employment Areas within MTSA are anticipated to undergo transformative change over the long-term. Efforts which encourage transformative change in MTSAs should be supported where appropriate.

Durham's MTSAs represents a significant opportunity to accommodate future employment growth in a more diversified capacity. The Region's MTSAs and other Strategic Growth Areas offer strong market attributes to accommodate a large portion of the Region's office and mixed-use development opportunities over the long-term.

Figure 11 Durham Region Share of Building Permits within Built Boundary by Housing Density (New Units Only), 2011-2019



Source: Building permit data provided by Durham Region. Derived by Watson & Associates Economists Ltd., 2020. Note: Secondary suites are captured as high density units.

As the Region's population grows, providing affordable and appropriate housing for residents across all life stages will be an ongoing challenge. Between 2021 and 2051, approximately 219,600 new households are forecast across the Region, largely within existing and future urban areas. As Durham continues to mature, new housing development activity is anticipated to densify, with a greater share of new housing development occurring through more compact medium - and high-density housing forms. To accommodate future residents in Durham, there is also a need to develop new and innovative approaches to housing development that are pedestrian-oriented and transit-supportive. This includes options which provide greater opportunities for mixed-use development planned within intensification nodes and corridors, including secondary units live/work units and a range of affordable housing opportunities.

To maintain well-balanced and healthy communities and ensure long-term sustainability, it is vital that Durham Region continue to offer a wide range of housing options to a broad range of income groups and life stages. This includes provision for rental and affordable housing. The availability of housing is a key factor in attracting and retaining people and businesses to a community. To support an emerging knowledgebased environment, the ability to attract, cultivate, and retain talented workers is increasingly important and dependant on a diverse house stock. Economic attraction efforts must be linked to housing accommodation (both ownership and rental), infrastructure, municipal services, and amenities, as well as quality of life attributes that appeal to the younger mobile population, while not detracting from the Region's attractiveness to older population segments.

Addressing the interconnection between the Region's competitive economic position and its longer-term housing needs by market segment is critical in realizing the Region's future forecast population and employment growth potential as well as the Region's ultimate goals related to prosperity, opportunity, and livability.²² This approach recognizes that the accommodation of skilled labour and the attraction of new businesses are inextricably linked and positively reinforce one another. To ensure that economic growth is not constrained by future labour shortages, effort will be required by Durham Region and its area municipalities to continue to explore ways to attract and accommodate new skilled working residents to the Region across a diverse range of employment opportunities, including through a broad choice of housing options. Attraction efforts must also be linked to housing accommodation (both ownership and rental), infrastructure, municipal services, and amenities, as well as quality of life attributes that appeal to the younger mobile population, while not detracting from the Region's attractiveness to older population segments.

Recommendation: Through the Housing Strategy and Employment Strategy, reflect that the accommodation of skilled labour and the attraction of new businesses are inextricably linked and positively reinforce one another. As an outcome of the GMS, provide recommendations on how to attract and accommodate new skilled working residents to the Region within a broad range of housing options by type, location, tenure and affordability.

Recommendation: Through the Durham GMS and MCR, prioritize growth and further infrastructure investment within SGAs and other priority intensification areas that align with current and planned servicing and transit/transportation networks.

Recommendation: Through the Durham GMS and MCR, consider appropriate policies that prioritize and promote office and mixed-use development within SGAs, including MTSAs and UGCs, as well in other appropriate areas of the Region. This includes ensuring that planning policies and regulations are supportive of intensification initiatives and the economic objectives of the Region. Where gaps exist between planning policy objectives and market demand regarding mixed-use and office development, the Region should also explore utilizing financial tools/incentives to facilitate development where fiscally sustainable.

²² Durham Region Strategic Plan. 2020-2024. Region of Durham.

The average age of the population base in Durham Region is getting older, due to the large concentration of Baby Boomers within the Region. The aging of the Regional population base further reinforces the need to attract younger age groups to the Region, particularly those characterized as Millennials and Generation Z as well as other future generations.

4.4 Planning for Existing and Future Generations

Planning for Millennials and Generation Z

The average age of the population base in Durham Region is getting older, due to the large concentration of Baby Boomers²³ within the Region. The aging of the Regional population base further reinforces the need to attract younger age groups to the Region, particularly those characterized as Millennials and Generation Z as well as any subsequent generations.²⁴

Millennials are typically defined as the segment of the population which reached adulthood during the 2000s. While there is no standard age group associated with the Millennial generation, persons born between 1980 and 1992 (currently 27 to 39 years of age) best fit the definition of this age group. Millennials represent a large cohort in Canada, rivaling the Baby Boomer generation in terms of size and impacts on the real estate market and labour force base. As of 2016, Millennials comprise approximately 17% of the Region of Durham population. ²⁵

Based on recent survey data, 62% of Millennials prefer to live in mixed-use environments that urban centres offer which includes proximity to amenities and employment.²⁶ Millennials also tend to have a higher preference to live in more compact environments which offer a short distance to work and place a higher preference for walkability and access to public transit.²⁷

Generation Z, the cohort which directly follows the Millennial Generation is now entering the real estate and labour market. Demographers and researchers typically use

²³ Baby Boomers are generally defined as those born between 1946 and 1964.

²⁴ Millennials are generally defined as those born between 1980 and 1992. For the purposes of this study, we have assumed that those born between 1993 and 2005 comprise Generation Z.

²⁵ Statistics Canada, 2016 Census.

²⁶ Millennials – Breaking the Myths, Nielsen, 2014

²⁷ Emerging Trends in Real Estate, Canadian Edition, PwC and ULI, 2014.

the mid-1990s to mid-2000s as starting birth years to describe the Generation Z cohort. As of 2016, the Generation Z population comprises approximately 14% of the Region of Durham population base.²⁸ Over the next several decades, Generation Z is anticipated to place increased demand on medium and high-density ownership and rental housing.

Millennials and Generation Z will have an impact on the nature of future employment growth, which will be increasingly driven by the knowledge-based economy. From a planning and economic development perspective, both Millennials and Generation Z will continue to serve as a catalyst for both growth and change related to future office, retail, institutional and industrial developments across Durham. The extent to which Durham can capitalize on potential demand from these demographic groups is subject to a number of economic and socio-economic variables (e.g. relative housing costs/affordability, local and regional employment opportunities, fuel costs, lifestyle preferences, local amenities, community services and perceived quality of life).

Continuing to Plan for Older Generations

As of 2016 Baby Boomers comprise 24% of the Region's population base. As of 2020, this age group is between 56 and 74 years of age.²⁹ As the Region's Baby Boom population continues to age, the percentage of seniors, particularly older seniors (i.e. seniors 75 years of age and older) is anticipated to steadily increase over the 2016 to 2051 forecast period. From 2001 to 2016, the Region's 75+ population grew at an annual rate of 4.1%.³⁰ Over the 2016 and 2051 period, the annual population growth rate for the 75+ age group is forecasted to remain strong at 3.7%. This demographic trend is anticipated to be largely driven by the aging of the Region.³¹

Not only is the Baby Boom age group large in terms of its population share in Durham Region, it is also diverse with respect to age, income, health, mobility, and lifestyle/life stage. When planning for the needs of older adults, it is important to consider these diverse physical and socio-economic characteristics relative to younger age groups. On average, seniors, particularly those in the 75+ age group, have less mobility, less disposable income, and typically require increased health care compared to younger seniors (65-74 age group) and other segments of the younger working-age population. Typically, these characteristics associated with the 75+ age group drive the demand for relatively higher density housing forms (e.g. apartments and seniors' homes) that are in proximity to urban amenities (e.g. hospitals/health care facilities, amenities, and other community services geared towards older seniors).

Overwhelmingly, existing literature and commentary regarding the housing needs of older Canadians suggests that a large percentage of seniors will "age in place"; that

²⁸ Statistics Canada, 2016 Census.

²⁹ Statistics Canada, 2016 Census.

³⁰ Ibid.

³¹ Watson & Associates Economists Ltd. 2020.

is, to continue to live in their current home and/or community for as long as possible even if their health changes.³² While there is strong rationale to support "aging in place" as a general concept, it is important to address the current characteristics of the Regional housing stock occupied by older adults (i.e. house size, built-form, location and amenities) against the socio-economic characteristics of older residents in the Region of Durham (i.e. household income, housing affordability, mobility, health, etc.)

The overarching message around "aging in place" is that seniors require choice as well as access to services and amenities regarding their living arrangements.³³ This could include creating new housing through infill or intensification in established areas which can facilitate "aging in place" by providing housing options which allow seniors to remain in their communities when responding to life changes.³⁴

Recommendation: Through the Housing Strategy, reflect the continued need to accommodate and plan for older generations while also attracting younger adults and new generations by increasing the market choice of housing available within Durham Region by housing structure type.

Recommendation: Through the Durham GMS and MCR, consider policies, programs and initiatives that support a broad range of new housing options for all ages and income groups. This should include rental apartments, condominiums and entry-level townhome products (e.g. back-to-back townhomes and stacked-townhomes and apartments) for younger adults as well as a range of housing products, including seniors' housing, to accommodate older adults.

Promoting Investment Readiness and Competitiveness

Notwithstanding the long-term economic growth potential that exist across the GGH, and more specifically Durham Region, domestic and international competition for business development and investment is increasing in today's "new economy." As previously mentioned, Durham Region faces a number of challenges regarding its competitive position on a global and national scale, in which it has limited control. At the more regional level, Durham Region faces stiff regional competition with its neighbouring municipalities for business attraction and investment.

In 2019, the Region of Durham completed a Competitiveness Study, which provided a comprehensive assessment of current industrial and office market conditions and trends, market readiness and competitiveness, and relative competitiveness in key target industry sectors to its key competitors within the broader regional market area. The results of this study indicate that Durham ranks as one of the more competitive upper/single-tier municipalities in the GGH with respect to investment in the five industry sectors profiled – agri-business, health industries, digital media, EN3 and advanced manufacturing. Its competitive advantages are well suited for increased investment in

³² Canadian Housing Observer 2011. CMCH. 2011.

³³ The Meaning of "Aging in Place" to Older People. The Gerontologist, Vol. 52, No. 3, 2012.

³⁴ Housing for Older Canadians: The Definitive Guide to the Over-55 Market. CMCH. Canada. 2012. Pg. 18.

the agricultural/agri-food sector (food processing), digital media sector, and the EN3 industry. Its competitive disadvantages do limit its investment opportunities in health industries and advanced manufacturing when compared to other GTHA municipalities that tend to have larger established clusters and supply chains in these sectors.

Durham competes directly for business attraction and investment with other communities within the regional market area and beyond. This is particularly true for "export-based" industrial sectors which are typically accommodated within Employment Areas.³⁵ A major factor influencing the future competitiveness of the Region's economic base is the structure and quality of its Employment Areas. Employment Areas typically include a broad range of light, medium and heavy industrial lands, business parks and rural industrial lands. Employment Areas accommodate primarily export-based employment sectors, including a wide range of industrial uses (e.g. manufacturing, distribution/logistics, transportation services), as well as specific commercial e.g. office, service, ancillary/accessory retail) which are generally secondary and support the industrial/business function.

In order for the Region of Durham to continue to be competitive and attractive to a broad range of industrial and commercial sectors, the Region will need to ensure that it offers a sufficient supply and market choice of municipally serviced lands in Employment Areas. Most notably, this should include a diverse supply of sites in terms of location and size (e.g. ranging from 1 hectare to up to 25+ hectares) with good transportation access and proximity to major highway interchanges as well as other local/regional transportation infrastructure.

In September 2020, Regional Council approved Durrham's Emloyment Land Servicing Strategy. The Region is working to accelerate employment land development by prioritizing sewer and water planning and capital works projects for employment areas. Annual reports will be prepared to update Council on progress of the recommended work elements, including new recommendations for next steps as detailed design and development proceeds for the projects identified, and report on the outcomes of Regional investment and supporting efforts to encourage economic development in designated employment areas.

4.5 Planning for Employment Areas

Lands designated as Employment Areas in the Durham Region Official Plan are intended to be used for clusters of business and economic activities, including, but not limited to, manufacturing, warehousing, offices and associated retail and ancillary facilities.³⁶ As previously mentioned, structural changes in the broader economy are altering the nature of economic activities in Employment Areas and impacting the built

³⁵ Export-based employment sectors represent industries that produce goods and services to markets primarily outside Durham Region's retail trade area.

³⁶ A Place to Grow. Growth Plan for the Greater Golden Horseshoe Office Consolidation 2020. Pg. 70. Provincial Policy Statement, 2020. Pg. 43.

form and composition of these lands. Recently, market demand and real estate development in Employment Areas has been driven by growth in the knowledge-based or "creative class" economies, including employment sectors such as advanced manufacturing, professional, scientific and technical services, cleantech, biotech, digital entertainment, robotics, information and culture, health care and education. The nature of traditional industrial processes is also rapidly shifting, becoming more capital/technology intensive and automated, often with lower labour requirements.

Driven by an increasing emphasis on innovation and technology these evolving and emerging export-based sectors have siting, space and built-form requirements that are significantly different from traditional industrial sectors which have occupied Employment Areas across Durham Region in the past. This may include requirements related to telecommunications infrastructure, transit access, energy efficiency, building and urban design standards, eco-industrial design principles and labour force access. Site configuration and integration of uses is also evolving particularly in prestige Employment Areas which often integrate operations combining office, research and development, warehousing and logistics, and on-site manufacturing in a "campus-style" setting.

With the recent structural changes in the regional economy, there has been a shift in how Employment Areas are planned and developed. "Place-making" is increasingly recognized as an important planning component in creating diverse and vibrant communities, which in turn can help attract local population and job growth providing that other necessary infrastructure requirements are met.³⁷ For Employment Areas, this is particularly relevant for light industrial and office commercial environments which integrate ancillary retail uses and other supportive amenities, with public open space and other civic infrastructure.

Recognizing that structural changes in the global economy will continue to be accelerated by technological advancements and innovation, municipalities must be increasingly responsive and adaptive to changing industry needs and disruptive forces. Looking forward over the next several decades, Durham Region's land-use planning and economic development policies must monitor, anticipate and reflect the evolving needs of businesses across a diverse range industry sectors and sizes. These policies must also offer a degree of flexibility and nimbleness that allows for relatively rapid responses to unforeseen changes, which can be a critical competitive advantage relative to competitive markets.

Recommendation: Through the Employment Strategy, assess the current composition of Employment Areas, including size, distribution and servicing status, and determine future employment land need.

³⁷ Place-making is a process of creating unique, quality locations, places or spaces that possess a strong sense of place. With respect to places of work, the concept of placemaking is often encompasses the attraction knowledge-based workers and businesses with an emphasis on collaboration, connection, and innovation.

Recommendation: Through the Durham GMS and MCR, ensure that Durham continues to offer a competitive array of land within Employment Areas, by designating an appropriate quantum of land and including ROP policies to regularly monitor and maintain a sufficient supply of shovel-ready vacant lands across a diverse range parcel sizes and locations within Employment Areas (equivalent to a minimum five-years of forecast Regional demand).³⁸

Recommendation: Through the Employment Strategy, consider the importance of place-making for Employment Areas, including implementing appropriate policies.

4.6 Promoting the Rural Economy

The majority of Durham's regional land base is rural (84%), which supports a significant and productive agricultural, tourism, resource and growing creative sector. In 2019, the population of the rural area was 54,000 largely located in the northern two thirds of Durham Region. These rural areas are comprised of small communities, protected landscapes, resource assets, and agricultural lands. Some of the traditional key economic sectors in rural areas include: agricultural inputs and services, environmental services, hospitality and tourism, aggregate extraction, and paper and packaging. Emerging sectors which may be concentrated in rural areas include food processing and manufacturing, livestock processing, and transportation and logistics.

Agricultural activities are significant to the Durham Region economy. Further development and investment in the agri-business and food processing industry provides an opportunity to deepen agricultural activity and increase productivity by providing value-added products and services. Rural areas also provide opportunities for strengthening Durham's tourism economy through agri-tourism, which includes on-farm uses which can include such uses as wineries and breweries. Other rural tourism opportunities include recreation and outdoor facilities such as golf courses, parks, conservation areas, and major trail systems. Specialty retail in rural communities like Uxbridge and Port Perry, and accommodations concentrated in rural areas such as inns, B&Bs and campgrounds, also contribute to the tourism economy.

Durham offers a balance between urban and rural communities, with urban development concentrated in the southern portion of the Region along the Lake Ontario shoreline. Given the rural context and built-form of Durham's northern Urban Areas, there is less opportunity for medium and high-density development. However, population and employment growth is anticipated to occur, at a context appropriate scale.

The agri-food sector in Durham varies by geographic area, and economic trends must be considered by local municipality. Innovative solutions are required to prevent urban development from negatively impacting agriculture in the south and to spread prosperity to the north.

³⁸ "Shovel ready" lands reflect designated and zoned developable vacant employment lands that have necessary municipal servicing (i.e. water/sewer (where applicable) to the property line and would be available for development by an end user immediately or within 6 months.

The key challenges which need to be taken into consideration for the future growth of Durham's rural and tourism economy include:

- Loss of vital land and the increasing price of farmland being driven by the purchase of large holdings for non-farm residential dwellings;
- Trends in locating farm processing plants further away from urban areas as urban development begins to expand to the north;
- Addressing Surplus farm dwellings;
- Challenges in transporting goods to market due to Durham's location on the east side of the GGH, with an increased distance to international airports and the US Border;
- A lack of access to highspeed broadband poses a significant challenge for businesses in rural areas;
- Conflict between urban and agricultural trucks on shared roads; and,
- The relationship between agri-tourism supporting job growth in rural areas.

Providing farmers with the opportunity to open on-farm agri-tourism and/or culinary tourism experiences is a strong potential tourism opportunity for Durham's rural areas. Maintaining a policy framework for which lands may be utilized for agriculture, agri-tourism, and other aspects of the rural economy such as extracting resources and aggregates, will serve to guide long-term population and employment growth to Durham's rural areas.

As previously mentioned, the COVID-19 pandemic has resulted in a growing dependence on digital communication and staying connected via video conferencing and social media. Growth in online activity and reliance on digital communication may be utilized as an opportunity to invest in the expansion of high-speed internet and reliable broadband connectivity to Durham's rural areas in order to assist farmers and local businessowners. An improvement in the speed and reliability of broadband may also provide farmers and residents living in rural areas with a greater sense of connectivity to the urban areas of Durham on a digital platform.

Recommendation: Through the Employment Strategy, reflect the maintenance and growth of a strong rural economy in Durham Region.

Recommendation: Through the MCR, continue to emphasize through ROP policies the importance of growth in the rural economy, including the agriculture, resources, and, agri-tourism sectors. Maintain a policy framework identifying which lands are part of the rural system and may be appropriate for agriculture, agri-tourism, and aggregate extraction, as well as other uses. These policy directions should also build on strengthening the already present tourism industry in Durham's rural economy, by promoting opportunities for farmers to operate agri-tourism uses on agricultural lands.

4.7 Aligning Growth with Significant Infrastructure Investment

Durham Region is responsible for planning and maintaining major infrastructure systems, including water and wastewater, transit, and regional roads. Regional infrastructure provision serves existing residents and businesses and must be

expanded and upgraded over time in order to enable new population and employment growth in accordance with the Durham ROP. To accommodate the Region's long-term population and employment forecasts, significant investments in water, wastewater, and transit infrastructure will be required across the Region in both greenfield and intensification areas.

Given the level of infrastructure investment required to accommodate anticipated long-term residential and non-residential development, Durham Region will need to ensure that the prioritization and staging of capital is well aligned with anticipated real estate market trends, the anticipated level of demand, regional structure, and policy goals. It is recognized that if major capital projects are not well-aligned with market demand, the Region will be at increased financial risk. This potential for risk could increase with a prolonged economic downturn and/or slow economic recovery resulting from COVID-19. As experienced through the economic downturn of 2008/2009, this would result in reduced revenue associated with slower growth and lower revenues required to pay for growth-related capital. In turn, delays to major infrastructure investment would potentially reduce the Region's competitive position relative to the broader regional market area by further limiting new opportunities for new business development and housing choice. To minimize these financial risks, there is a need to align near-term development priorities with locations that offer development capacity within existing infrastructure.

Recommendation: Through the GMS and MCR, incorporate an integrated approach to land-use planning, servicing, and financial management within the broader context of Regional growth management. Prioritize growth in areas that make efficient use of existing and planned regional infrastructure.

Recommendation: Growth strategies and related ROP policies should be crafted in a manner that is less prescriptive and more outcome focused in order to be more adaptative, and resilient to rapid changes in technology and continued structural shifts in the regional economy. This is of particular importance when planning for Employment Areas within MTSAs.

4.8 Measuring Performance Against Broader Growth Management Objectives

While achieving a strong long-term population and employment growth rate is an important indicator of overall performance for Durham Region, it is also necessary to weigh this quantitative measure against other broader community building goals related to housing, neighbourhood design, transportation, environment, health, social engagement, financial sustainability, and opportunity. Achieving these goals requires a long-term vision with respect to the management of the Region's urban and rural communities, places of work, rural lands, and protected countryside.

Recommendation: Durham Region should continue to plan growth in a manner that builds on the guiding principles of the Growth Plan 2019 and recognizes the importance of enhanced livability, mobility and economic opportunity in the region to successfully achieve sustainable growth.

5.0 Conclusions

A broad range of factors related to macro-economics as well as federal and provincial policy will continue to have a strong influence on the Region's performance with respect to population and employment growth. Travel restrictions due to COVID-19 are also anticipated to keep near-term (i.e. 2020 and 2021) immigration levels across Canada, including Durham Region, below recent historical averages.

While it is important to understand the implications of these macro-economic factors and policy trends, it is also important to recognize that the Region has limited control to influence many of these inputs when planning for its future growth. In contrast, Durham Region does have considerable control to influence its competitive position by focusing on the interconnection between local job creation, housing choice, and liveability. This is becoming increasingly relevant during the current pandemic and will be particularly pertinent in the post-pandemic period, as continued structural changes in the economy and technological disruption increasingly enable work from home employment opportunities and remote learning.

"Place-making" is increasingly recognized as an important planning component in creating diverse and vibrant communities while increasing the competitiveness and ability of the Region to attract and accommodate growth.

A key objective of both the Provincial Growth Plan and the Durham Region Official Plan is to build healthy and complete communities in a manner that enhances livability and economic prosperity, while protecting what is important to residents and local businesses. These long-term objectives emphasize the importance of measuring performance against quantitative metrics such as population and employment growth, as well as broader city-building objectives related to housing choice, mobility, environment, health, equity and financial sustainability.

With these broad Regional building objectives in mind, "place-making" is increasingly recognized as an important planning component in creating diverse and vibrant communities with emphasis on quality of life, which in turn can help attract local population and job growth.

Looking forward, the key opportunity - but also challenge - for Durham Region will be to plan for accommodating growth in a manner which preserves the Region's livability and is sustainable from a triple-bottom line perspective. To do so, the Region must be proactive in anticipating and responding to change by continually monitoring and measuring how evolving real estate market trends, consumer behavior, and technological disruption is anticipated to influence development patterns and infrastructure investment priorities across the Region. Given the level of infrastructure investment required to accommodate anticipated long-term residential and non-residential development across Durham Region, the Region will need to ensure that the prioritization and staging of Regional infrastructure investment is well-aligned with identified planning priorities, which are informed by anticipated real estate market trends. It is recognized that if major capital projects are not well-aligned with identified planning priorities, the Region will be at risk from a resiliency and financial perspective. This potential risk could increase with a prolonged economic downturn and/or slow economic recovery resulting from COVID-19, reduced revenue associated with slower growth, and lower revenues required to pay for growthrelated capital. In turn, delays to major infrastructure investment would reduce the Region's competitive position relative to the broader Regional market area by limiting new business development and housing choice.

In reviewing and considering the overall regional structure, it will be important to identify the areas which have the greatest potential to accommodate growth along with their potential for place making (in existing and new planned communities) and, enhanced mobility and infrastructure investment. This includes a review of Urban Growth Centres, MTSAs, Regional Centres, and Regional Corridors to identify and plan in an integrated way for development and infrastructure requirements in Strategic Growth Areas.

Finally, through a balanced approach that incorporates economic and real estate market demand factors against broad Provincial and Regional planning interests, the Region will be best equipped to identify where investment priorities are highest. The Region will also need to identify where financial incentives and planning tools are potentially needed to stimulate residential and non-residential development activity, especially where market forces alone are not delivering a desired outcome.

6.0 Next Steps

The Growth Opportunities and Challenges Report should be regarded as a summary of initial analysis to set the stage for the Growth Management Study's Technical Briefing Papers and supporting documentation to the Final Land Needs Assessment Recommendation Report. The content and recommendations provided in this report may also inform the Envision Durham process and emerging policy directions. The next steps for the Durham Growth Management Study are as follows:

Complete the following LNA related analysis:

- Region-wide Growth Analysis and Forecast to 2051
- Intensification Analysis
- Employment Land Analysis, including Employment Conversion Analysis
- Designated Greenfield Density Analysis

• Land Needs Assessment

These concurrent streams of analysis will be summarized and reported in the following Technical Briefs, anticipated to be completed between January and March 2021:

- Region-wide Growth Analysis
- Housing Strategy
- Employment Strategy
- Community Land Needs Assessment

The Durham Growth Management Study outcomes will be synthesized in a Final Land Needs Assessment and Recommendations Report, expected to be completed in mid-2021.